Service Contract No: EDO/01/2017 Environmental Team for Development of Anderson Road Quarry Site Road Improvement Works Monthly EM&A Report (September 2020)

SERVICE CONTRACT NO: EDO/01/2017

ENVIRONMENTAL TEAM FOR DEVELOPMENT OF ANDERSON ROAD QUARRY SITE -ROAD IMPROVEMENT WORKS

UNDER ENVIRONMENTAL PERMIT NO. EP-513/2016

MONTHLY ENVIRONMENTAL MONITORING & AUDIT REPORT SEPTEMBER 2020

CLIENTS: PREPARED BY:

Civil Engineering and Development Department

Lam Environmental Services Limited

Telephone: (852) 2882-3939
Facsimile: (852) 2882-3331
E-mail: info@lamenviro.com
Website: http://www.lamenviro.com

CERTIFIED BY:

Sam Lam

Environmental Team Leader

DATE:

29 October 2020



Civil Engineering and Development Department

East Development Office

8/F, South Tower, West Kowloon Government Offices

11 Hoi Ting Road

Yau Ma Tei

Kowloon

Your reference:

Our reference:

HKCEDD12/50/106858

Date:

29 October 2020

BY POST

Dear Sirs

Agreement No. EDO/04/2017

Attention: Mr Leung Siu Kau, Kelvin

Independent Environmental Checker (IEC) for Development of Anderson Road Quarry Site

- Road Improvement Works

Monthly Environmental Monitoring & Audit Report (September 2020)

We refer to emails dated 15, 16, 19, 22, 27 and 29 October 2020 from Environmental Team, Lam Environmental Services Limited attaching a Monthly Environmental Monitoring and Audit Report (September 2020) for the captioned project.

We have no further comment and hereby verify the abovementioned report in accordance with Clause 3.4 of the Environmental Permit no. EP-513/2016.

Should you have any queries, please do not hesitate to contact the undersigned or our Mr Ricky Lau on 2618 2831.

Yours faithfully ANEWR CONSULTING LIMITED

Independent Environmental Checker

LYMA/LCCR/lsmt

cc CEDD – Ms Yoyo Ning (email: yyning@cedd.gov.hk)
AECOM – Mr Brad C W Chan (email: c3-srec4@arqaecom.com)
AECOM – Mr Stanley Chan (email: c1-re1@arqaecom.com)
Lam Environmental Services Limited – Mr Raymond Dai (email: raymonddai@lamenviro.com)
Lam Environmental Services Limited – Mr Sam Lam (email: kclam@lamenviro.com)

ANewR Consulting Limited

Unit 517, 5/F, Tower A, Regent Centre 63 Wo Yi Hop Road, Kwai Chung, Hong Kong Tel: (852) 2618 2831 Fax: (852) 3007 8648

Email: info@anewr.com Web: www.anewr.com





Service Contract No: EDO/01/2017 Environmental Team for Development of Anderson Road Quarry Site Road Improvement Works Monthly EM&A Report (September 2020)

TABLE OF CONTENTS

1	INTRO	ODUCTION	7
	1.1 1.2	Scope of the ReportStructure of the Report	
2	PROJ	ECT BACKGROUND	9
	2.1 2.2 2.3 2.4	BackgroundScope of the Project and Site DescriptionProject Organization and Contact PersonnelConstruction Activities	9 9
3	STAT	US OF REGULATORY COMPLIANCE	12
	3.1 3.2	Status of Environmental Licensing and Permitting under the Project Status of Submission under the EP-513/2016	
4	MONI	TORING REQUIREMENTS	15
	4.1 4.2 4.3	Noise MonitoringAir MonitoringWater Quality Monitoring	18
5.	MONI	TORING RESULTS	25
	5.1 5.2 5.3 5.4	Noise Monitoring Results Air Monitoring Results Water Quality Monitoring Results Waste Management	25 25
6.	COMI	PLIANCE AUDIT	28
	6.1 6.2 6.3 6.4 6.5	Noise Monitoring Air Quality Monitoring Water Quality Monitoring Review of the Reasons for and the Implications of Non-compliance Summary of action taken in the event of and follow-up on	28 28
		non-compliance	
7.		RONMENTAL SITE AUDIT	
8.		PLAINTS, NOTIFICATION OF SUMMONS AND PROSECUTION	
9.	CONC	CLUSION	35



Service Contract No: EDO/01/2017 Environmental Team for Development of Anderson Road Quarry Site Road Improvement Works Monthly EM&A Report (September 2020)

TABLE OF CONTENTS

1	INTROI	OUCTION	7
	1.1 1.2	Scope of the ReportStructure of the Report	
2	PROJEC	CT BACKGROUND	9
	2.1 2.2 2.3 2.4	Background	9 9
3	STATUS	S OF REGULATORY COMPLIANCE	. 12
	3.1 3.2	Status of Environmental Licensing and Permitting under the Project Status of Submission under the EP-513/2016	
4	MONIT	ORING REQUIREMENTS	. 15
	4.1 4.2 4.3	Noise Monitoring Air Monitoring Water Quality Monitoring	. 18
5.	MONIT	ORING RESULTS	. 25
	5.1 5.2 5.3 5.4	Noise Monitoring Results Air Monitoring Results Water Quality Monitoring Results Waste Management	. 25 . 25
6.	COMPL	IANCE AUDIT	. 28
	6.1 6.2 6.3 6.4 6.5	Noise Monitoring	. 28 . 28 . 28
7.	FNVIDA	ONMENTAL SITE AUDIT	
 8. 		AINTS, NOTIFICATION OF SUMMONS AND PROSECUTION	
o. 9.		USION	
7.	CONCL	USION	. 33



Service Contract No: EDO/01/2017 Environmental Team for Development of Anderson Road Quarry Site Road Improvement Works Monthly EM&A Report (September 2020)

LIST OF TABLES

Table 2.1	Schedule 2 Designated Projects under this Project
Table 2.2	Contact Details of Key Personnel
Table 3.1	Summary of the current status on licences and/or permits on environmental protection pertinent to the Project
Table 3.2	Summary of submission status under EP-513/2016
Table 4.1	Noise Monitoring Station
Table 4.2	Noise Monitoring Equipment
Table 4.3	Action and Limit Level for Noise Monitoring
Table 4.4	Air Monitoring Station
Table 4.5	Air Quality Monitoring Equipment
Table 4.6	Action and Limit Level for Air Quality Monitoring
Table 4.7	Marine Water Quality Stations for Water Quality Monitoring
Table 4.8	Water Quality Monitoring Equipment
Table 4.9	Action and Limit Level for Water Quality Monitoring
Table 5.1	Summary of Quantities of Inert C&D Materials
Table 5.2	Summary of Quantities of C&D Wastes
Table 7.1	Summary of Environmental Inspections
Table 7.2	Summary of Lanscape Inspections
Table 7.3	Summary of Ecological Monitoring
Table 8.1	Cumulative Statistics on Complaints
Table 8.2	Cumulative Statistics on Successful Prosecutions
Table 9.1	Construction Activities and Recommended Mitigation Measures in Coming Reporting 2 Months

LIST OF FIGURES

Figure 2.1	Project Layout
Figure 2.2	Project Organization Chart
Figure 4.1	Locations of Noise Monitoring Station (for Road Improvement Work 1 & 2)
Figure 4.2	Locations of Noise Monitoring Station (for Road Improvement Work 3)
Figure 4.3	Locations of Air Quality Monitoring Station (for Road Improvement Work 1 & 2)
Figure 4.4	Locations of Air Quality Monitoring Station (for Road Improvement Work 3)
Figure 4.5	Locations of Water Quality Monitoring Station (for Road Improvement Work 1 & 2)
Figure 4.6	Locations of Water Quality Monitoring Station (for Road Improvement Work 3)

LIST OF APPENDICES

LIST OF ALL ENDIOLS				
Appendix 3.1	Environmental Mitigation Implementation Schedule			
Appendix 4.1	Action and Limit Level			
Appendix 4.2	Copies of Calibration Certificates			
Appendix 4.3	Wind data extracted from HKO Automatic Weather Station			
Appendix 5.1	Monitoring Schedule for Reporting Month			
Appendix 5.2	Noise Monitoring Results and Graphical Presentations			
Appendix 5.3	Air Quality Monitoring Results and Graphical Presentations			
Appendix 5.4	Water Quality Monitoring Results and Graphical Presentations			
Appendix 5.5	Monthly Summary Waste Flow Table			
Appendix 6.1	Event and Action Plans			
Appendix 6.2	Summary for Notification of Exceedance			
Appendix 8.1	Complaint Log			
Appendix 9.1	Construction Programme of Individual Contracts			

<u>am</u>

Lam Environmental Services Limited

Service Contract No: EDO/01/2017
Environmental Team for
Development of Anderson Road Quarry Site
Road Improvement Works
Monthly EM&A Report (September 2020)

EXECUTIVE SUMMARY

- This is the Environmental Monitoring and Audit (EM&A) Monthly Report October 2020 of Development of Anderson Road Quarry Site Road Improvement Works under Environmental Permit no. EP-513/2016 (Hereafter as "the Project"). The construction works of the Project was commenced on 2 November 2018 and the tentative completion date is end of 2023. This is the 23rd EM&A report presenting the environmental monitoring findings and information recorded during the period of 1 September 2020 to 30 September 2020. The cut-off date of reporting is at the end of each reporting month.
- ii. In the reporting month, the principal work activities conducted are as follow:

Works in Road Improvement Works 1 (RIW1)

- Earth works (such as temporary soil nail, form working platform etc) at RWC2 in-progress; No fine concrete construction at RWC2 area is in progress;
- RC works at KS27 subway extension is in progress;
- RC works at FE1 was completed;
- Gasmain laying (by Towngas company) works is in-progress;

Works in Road Improvement Works 2 (RIW2)

- Retaining wall construction, RC works at Slope C3 type 3C was in progress;
- Preparation works for RC works at Slope C3 type 3A and 3D were in progress;
- Socket-H piles work at CT4 was in-progress;
- Modify existing pedestrian crossing facilities and remove existing central median works at at junction On Sau Road / Clean Water Bay Road and On Sau Road were in-progress;

Works in Road Improvement Works 3 (RIW3)

- Mini-pile construction at RWD1 along Sau Mau Ping Road is in progress.
- Water-main works for new Public Toilet at Sau Mau Ping Road is in progress;
- ELS works and construction pile cap for temporary platform were in-progress.
- Rock excavation works using drill and split method at Slope D3 along Lin Tak Road was in-progress;
- Retaining wall construction at slope crest of Slope D3 was in-progress;
- No-fines concrete construction at slope crest of Slope D3 is in progress;
- Inspection Pit for UU at Sau Mau Ping Road.
- Rock-fall fence for Lin Tak Road (Stage 2) was in-progress.

am

Lam Environmental Services Limited

Service Contract No: EDO/01/2017 Environmental Team for Development of Anderson Road Quarry Site Road Improvement Works Monthly EM&A Report (September 2020)

Air Quality Monitoring

- iii. 1-hour Total Suspended Particulates (TSP) monitoring was conducted at eight monitoring stations. The sampling frequency is 3 times in every 6 days in the reporting month.
- iv. One action level exceedance was recorded at station LTR_AMS-2 Environmental Protection Department's Restored Landfill Site Office on 15 September 2020 in the reporting period. After investigation, the exceedance was considered not related to Project.

Noise Monitoring

- v. Noise monitoring was conducted at five noise monitoring stations once per week in the reporting month.
- vi. Ad- hoc noise monitoring for NMC05 was conducted on 2, 10, 16, 24 and 29 September 2020.
- vii. No action or limit level exceedance was recorded during this reporting period.

Water Quality Monitoring

- viii. Water quality monitoring was conducted at four monitoring stations three days per week in the reporting month.
- ix. No water can be collected at Station AC1 during this reporting period as the station was dried out during the monitoring scheduled in the reporting month.
- x. Two limit level exceedances of Suspended Solid at Station I were recorded on 2 and 23 September 2020.
- xi. Two action level exceedances of Suspended Solid at Station F were recorded on 2 and 23 September 2020.
- xii. Six limit level exceedances of Suspended Solid at Station F were recorded on 11, 16, 18, 21, 25 and 28 September 2020.
- xiii. Four limit level exceedances of Turbidity at Station F were recorded on 11, 18, 21 and 23 September 2020.
- xiv. Two limit level exceedances of pH at Station F were recorded on 11 and 21 September 2020.
- xv. After investigation, the exceedances recorded on 2, 11, 18, 21, 23, 25 and 28 September 2020 was not related to Project.
- xvi. For the exceedance recorded on 16 September 2020, the weather was rainy from 14 to 16 September 2020 and flooding was observed on site. Water in slightly grey colour was observed at monitoring station F during water quality monitoring. RC works, ground investigation, demolition of median island and piling were commenced at RIW2 construction site area under Contract No. NE/2017/03 on 16 September 2020. Silty water within the construction site flowing into the public drainage was observed. Turbidity and suspended solid results were not high at station E (11.4NTU and 5.7mg/L) and station AC2 (5.8NTU and

am

Lam Environmental Services Limited

Service Contract No: EDO/01/2017
Environmental Team for
Development of Anderson Road Quarry Site
Road Improvement Works
Monthly EM&A Report (September 2020)

5.4mg/L) but high at station AC3 (16.3NTU and 18.1mg/L). In view of the above, it is considered that the exceedance was project related.

Site Inspections and Audit

- xvii. The Environmental Team (ET) conducted weekly site inspections for the Contract on 4, 11, 18, 25 and 30 September 2020. IEC attended the joint site inspection on 11 September 2020. No non-compliance was found during the site inspection while reminders on environmental measures were recommended.
- xviii. The Environmental Team (ET) conducted biweekly landscape site inspections for the Contract on 8 and 23 September 2020. No non-compliance was found during the site inspection while reminders on environmental measures were recommended.
- xix. The Environmental Team (ET) conducted monthly ecological monitoring for the Contract on 23 September 2020. No non-compliance was found during the monitoring while reminders on environmental measures were recommended.

Complaints, Notifications of Summons and Successful Prosecutions

xx. Six environmental complaints were received in this reporting month. Investigation summary are attached in **Appendix 8.1**.

Reporting Changes

xxi. There are no particular reporting changes.

Future Key Issues

xxii. In coming reporting 2 months, the scheduled construction activities and the recommended mitigation measures are listed as follows:

Key Construction Works	Recommended Mitigation Measures		
 Site formation and temporary soil nail installation at RWC2 Type 1 & 1a and 2; Site formation and temporary soil nail installation for RIW2 Type 6,7 & 8; Gasmain redirection at Slip Road 2; RC base slab construction at KS27; and Construction at FE1 Footing. ELS at Zone 6 & 7; Retaining wall construction for Bay 2 to 	 Dust control during dust generating works; Implementation of proper noise pollution control; and Provision of protection to ensure no runoff out of site area or direct discharge into public drainage system. 		

5



Service Contract No: EDO/01/2017 Environmental Team for Development of Anderson Road Quarry Site Road Improvement Works Monthly EM&A Report (September 2020)

Key Construction Works	Recommended Mitigation Measures
8;	
Removal of Lamp posts and erect	
temporary lamp posts at Central Median	
for later road diversion;	
Piling construction at CT4;	
Predrilling works at SE2;	
Mini-pile installation works at RWD1;	
ELS construction for Noise Barrier	
Footing SE1;	
Mini-pile and ELS construction at Slope	
D2;	
Plate Load Test at Bay 3 of Retaining	
Wall RWD2 at Slope D2;	
Construction of Retaining Wall RWD2 at	
Slope D2;	
Stage 1 rock excavation at Slope D3;	
and	
Retaining wall construction at Slope D3;	
No-fines concrete construction at Slope	
D3;	
Rock-fall Fence (Stage 2) along Lin Tak	
Road.	
Watermain works at Sau Mau Ping	
Road	



Service Contract No: EDO/01/2017
Environmental Team for
Development of Anderson Road Quarry Site
Road Improvement Works
Monthly EM&A Report (September 2020)

1 Introduction

1.1 Scope of the Report

- 1.1.1. Lam Environmental Services Limited (LES) has been appointed to work as the Environmental Team (ET) under Environmental Permit (EP) no. EP-513/2016 to implement the Environmental Monitoring and Audit (EM&A) programme as stipulated in the EM&A Manual of the approved Environmental Impact Assessment (EIA) Report for Development of Anderson Road Quarry site Road Improvement Works (Register No.: AEIAR-195/2016).
- 1.1.2. In accordance with Clause 3.4 stated in EP-513/2016, four hard copy and one electronic copy of the monthly EM&A Report shall be submitted to the Director within 2 weeks after the end of each reporting month throughout the entire construction period.
- 1.1.3. In accordance with Section 11.3.1 of the Project EM&A Manual, the first Monthly EM&A Report should be prepared and submitted to EPD within a month after the major construction works commences with the subsequently Monthly EM&A Reports due in 10 works day of the end of each reporting month.

1.2 Structure of the Report

- **Section 1** *Introduction* details the scope and structure of the report.
- **Section 2 Project Background** summarizes background and scope of the project, site description, project organization and contact details of key personnel during the reporting period.
- Section 3 Status of Regulatory Compliance summarizes the status of valid Environmental Permits / Licenses during the reporting period.
- **Section 4** *Monitoring Requirements* summarizes all monitoring parameters, monitoring methodology and equipment, monitoring locations, monitoring frequency, criteria and respective event and action plan and monitoring programmes.
- **Section 5** *Monitoring Results* summarizes the monitoring results obtained in the reporting period.
- **Section 6** Compliance Audit summarizes the auditing of monitoring results, all exceedances environmental parameters.



Service Contract No: EDO/01/2017 Environmental Team for Development of Anderson Road Quarry Site Road Improvement Works Monthly EM&A Report (September 2020)

Section 7 Environmental Site Audit – summarizes the findings of weekly site inspections undertaken within the reporting period, with a review of any relevant follow-up actions within the reporting period.

Section 8 Complaints, Notification of summons and Prosecution – summarizes the cumulative statistics on complaints, notification of summons and prosecution

Section 9 Conclusion

Service Contract No: EDO/01/2017
Environmental Team for
Development of Anderson Road Quarry Site
Road Improvement Works
Monthly EM&A Report (September 2020)

2 Project Background

2.1 Background

- 2.1.1. The Development of Anderson Road Quarry (ARQ) Site is to provide land and the associated infrastructures for the proposed land uses at the existing ARQ site at the north-eastern of East Kowloon.
- 2.1.2. In addition to the site formation and infrastructure works within the ARQ site, a new bus-to-bus interchange (BBI) at the toll plaza of Tseung Kwan O Tunnel and a series of associated off-site road improvement works and pedestrian connectivity facilities are also proposed to mitigate the potential cumulative traffic impact arising from the proposed ARQ development.
- 2.1.3. The Project under Environmental Permit (EP) (EP No. EP-513/2016) is for the three associated of-site road improvement works which comprises: (i) improvement of junction of (J/O) Lin Tak Road / Sau Mau Ping Road (RIW3) (ii) widening and improvement of sections of Clear Water Bay Road and On Sau Road (RIW2); and (iii) widening and improvement of sections of New Clear Water Bay Road and Shun Lee Tsuen Road (RIW1). The location of the Project is shown Figure 2.1.

2.2 Scope of the Project and Site Description

2.2.1. The project contains various Schedule 2 Designated Projects (DPs) that, under the EIAO, require EPs to be granted by the DEP before they may be either constructed or operated.
Table 2.1 summarises the DPs under this Project.

Table 2.1 Schedule 2 Designated Projects under this Project

Item	Designated Project	EIAO Reference
DP2	A road which is an expressway, trunk road, primary	Schedule 2, Part I, A.1
	distributor road or district distributor road including new	
	roads, and major extensions or improvements to existing	
	road	

2.3 Project Organization and Contact Personnel

2.3.1 Civil Engineering and Development Department is the overall project controllers for the Project. For the construction phase of the Project, Project Engineer, Contractor(s), Environmental Team and Independent Environmental Checker are appointed to manage and control environmental issues.

Service Contract No: EDO/01/2017
Environmental Team for
Development of Anderson Road Quarry Site
Road Improvement Works
Monthly EM&A Report (September 2020)

2.3.2 The proposed project organization and lines of communication with respect to environmental protection works are shown in <u>Figure 2.2.</u> Key personnel and contact particulars are summarized in **Table 2.2**:

Table 2.2 Contact Details of Key Personnel

Party	Role	Post	Name	Contact No.	Contact Fax
AECOM	Engineer's Representative	Senior Resident Engineer	Mr. Brad Chan	5506 0068	2473 3221
Chun Wo – China Metallurgical Group	Contractor	Site Agent	Mr. Chris Lam	9801 9974	3965 9854
Corporation Joint Venture		Environmental Officer	Ms. King Lam	9570 6187	
ANewR Consulting Limited	Independent Environmental Checker (IEC)	Independent Environmental Checker (IEC)	Mr. Adi Lee	2618 2836	3007 8648
Lam Environmental Services Limited	Environmental Team (ET)	Environmental Team Leader (ETL)	Mr. Sam Lam	6178 3179	2882 3331

2.4 Construction Activities

2.4.1 In the reporting month, the principal work activities conducted are as follow.

Works in Road Improvement Works 1 (RIW1)

- Earth works (such as temporary soil nail, form working platform etc) at RWC2 in-progress; No fine concrete construction at RWC2 area is in progress;
- RC works at KS27 subway extension is in progress;
- RC works at FE1 was completed;
- Gasmain laying (by Towngas company) works is in-progress;

Works in Road Improvement Works 2 (RIW2)

- Retaining wall construction, RC works at Slope C3 type 3C was in progress;
- Preparation works for RC works at Slope C3 type 3A and 3D were in progress;
- Socket-H piles work at CT4 was in-progress;
- Modify existing pedestrian crossing facilities and remove existing central median works at at junction On Sau Road / Clean Water Bay Road and On Sau Road were in-progress;

am

Lam Environmental Services Limited

Service Contract No: EDO/01/2017 Environmental Team for Development of Anderson Road Quarry Site Road Improvement Works Monthly EM&A Report (September 2020)

Works in Road Improvement Works 3 (RIW3)

- Mini-pile construction at RWD1 along Sau Mau Ping Road is in progress.
- Water-main works for new Public Toilet at Sau Mau Ping Road is in progress;
- ELS works and construction pile cap for temporary platform were in-progress.
- Rock excavation works using drill and split method at Slope D3 along Lin Tak Road was in-progress;
- Retaining wall construction at slope crest of Slope D3 was in-progress;
- No-fines concrete construction at slope crest of Slope D3 is in progress;
- Inspection Pit for UU at Sau Mau Ping Road.
- Rock-fall fence for Lin Tak Road (Stage 2) was in-progress.

2.4.2 In coming reporting 2 months, the scheduled construction activities are listed as follows:

- Site formation and temporary soil nail installation at RWC2 Type 1 & 1a and 2;
- Site formation and temporary soil nail installation for RIW2 Type 6,7 & 8;
- Gasmain redirection at Slip Road 2;
- RC base slab construction at KS27; and
- Construction at FE1 Footing.
- ELS at Zone 6 & 7;
- Retaining wall construction for Bay 2 to 8;
- Removal of Lamp posts and erect temporary lamp posts at Central Median for later road diversion;
- Piling construction at CT4;
- Predrilling works at SE2;
- Mini-pile installation works at RWD1;
- ELS construction for Noise Barrier Footing SE1;
- Mini-pile and ELS construction at Slope D2;
- Plate Load Test at Bay 3 of Retaining Wall RWD2 at Slope D2;
- Construction of Retaining Wall RWD2 at Slope D2;
- Stage 1 rock excavation at Slope D3; and
- Retaining wall construction at Slope D3;
- No-fines concrete construction at Slope D3;
- Rock-fall Fence (Stage 2) along Lin Tak Road.
- Watermain works at Sau Mau Ping Road

11

Service Contract No: EDO/01/2017 Environmental Team for Development of Anderson Road Quarry Site Road Improvement Works Monthly EM&A Report (September 2020)

3 Status of Regulatory Compliance

3.1 Status of Environmental Licensing and Permitting under the Project

3.1.1. A summary of the current status on licences and/or permits on environmental protection pertinent to the Project is shown in *Table 3.1*.

Table 3.1 Summary of the current status on licences and/or permits on environmental protection pertinent to the Project

Permits and/or Licences	Permit. No. / Account No.	Valid From	Expiry Date	Status
Notification pursuant to Air Pollution Control (Construction Dust) Regulation	Form NA submitted to EPD on 29 May 2018.			
Environmental Permit	EP-513/2016	20 Jul 2016	N/A	Valid
Construction Noise Permit (CNP)				
CNP for a section of Sau Mau Ping Road in Area RIW3 for loading / unloading of construction material	GW-RE0389-20	22 May 2020	30 Sep 2020	Valid
Billing Account for Disposal				
Billing Account for Disposal of Construction Waste	7031075	20 Jul 2018	End of the Project	Valid
Chemical Waste Registration				
Registration as a Waste Producer for Sau Mau Ping Road to Lin Tak Road	5213-294-C4239-04	6 Aug 2018	N/A	Valid
Registration as a Waste Producer for Sau Mau Ping Area between Him Tat House and Sau Mau Ping Salt Water Service Reservoir	5213-293-C4239-05	6 Aug 2018	N/A	Valid
Registration as a Waste Producer for New Clear Water Bay Road (Start from 46 Clear Water Bay Road, End at Shun Lee Tsuen Road and San Lee Street	5213-291-C4239-02	13 Aug 2018	N/A	Valid
Registration as a Waste Producer for South Part of Hiu Ming Street Playground	5213-294-C4239-03	6 Aug 2018	N/A	Valid
Registration as a Waste Producer for Clear Water Bay Road and New Clear Water Bay Road (From the intersection of Fei Ngo Shan Road to Tai Pan Court) and on Sau Road (From the intersection of New Clear Water Bay Road to 9 Anderson Road	5213-831-C4239-08	6 Aug 2018	N/A	Valid

12

Service Contract No: EDO/01/2017 Environmental Team for Development of Anderson Road Quarry Site Road Improvement Works Monthly EM&A Report (September 2020)

Permits and/or Licences	Permit. No. / Account No.	Valid From	Expiry Date	Status
Registration as a Waste Producer for Sau Mau Ping Area Between Anderson Road and On Sau Road, next to Oi Tat House	5213-292-C4239-06	6 Aug 2018	N/A	Valid
Water Discharge Licence				
Water Pollution Ordinance Licence for Lin Tak Road to Sau Mau Ping Road including Tseung Kwan O Tunnel Toll Plaza	WT00032742-2018	18 Jan 2019	31 Jan 2024	Valid
Water Pollution Ordinance Licence for Sau Mau Ping Area between Anderson Road and On Sau Road, next to Oi Tat House	WT00033223-2019	31 Jan 2019	31 Jan 2024	Valid
Water Pollution Ordinance Licence for Sau Mau Ping Area at south part of Hiu Ming Street playground	WT00033224-2019	21 Mar 2019	31 Mar 2024	Valid
Water Pollution Ordinance Licence for intersection of Fei Ngo Shan Road to Tai Pan Court and on Sau Road (From the intersection of New Clear Water Bay Road to 9 Anderson Road	WT00033299-2019	5 Mar 2019	31 Mar 2024	Valid
Water Pollution Ordinance Licence for Sau Mau Ping area between Him Tat House and Sau Mau Ping Salt Water service Reservoir	WT00033229-2019	24 Jun 2019	30 Jun 2024	Valid

3.2 Status of Submission under the EP-513/2016

3.2.1. A summary of the current status on submission under EP-513/2016 is shown in *Table 3.2*.

Table 3.2 Summary of submission status under EP-513/2016

EP Condition	Submission	Date of Submission
Condition 1.12	Notification of Commencement Date of Works	24 September 2018
Condition 2.10	Management Organization of Main Construction Companies	27 September 2018
Condition 2.11	Submission of Design Drawing(s) of the Project	28 September 2018
Condition 2.12	Submission of Landscape and Visual Mitigation Plan(s)	28 September 2018
Condition 2.14 (a) and 2.15	Submission of Detailed Vegetation Survey Report (2nd submission)	7 December 2018



Service Contract No: EDO/01/2017 Environmental Team for Development of Anderson Road Quarry Site Road Improvement Works Monthly EM&A Report (September 2020)

EP Condition	Submission	Date of Submission
Condition 2.14 (b) and 2.15	Submission of Transplantation Proposal	7 December 2018
Condition 3.3	Submission of Baseline Environmental Monitoring Report (2nd submission)	18 December 2018
Condition 2.14 (c)	Transplantation Completion Report	3 May 2019
Condition 3.4	Monthly EM&A Report (August 2020)	14 September 2020



Service Contract No: EDO/01/2017
Environmental Team for
Development of Anderson Road Quarry Site
Road Improvement Works
Monthly EM&A Report (September 2020)

4 Monitoring Requirements

4.1 Noise Monitoring

NOISE MONITORING STATIONS

4.1.1. The noise monitoring stations for the Project are listed and shown in *Table 4.1* and <u>Figure 4.1</u>& 4.2.

Table 4.1 Noise Monitoring Station

Monitoring Station ID	Monitoring Location	Measurement Type	Level (in terms of no. of floor)
NMC01	Kei Shun Special School	Façade	G/F
NMC02	Shun Lee Disciplined Services Quarters Block 6	Façade	3/F podium
NMC03	Sienna Garden Block 6	Free-field	G/F
NMC04	Po Tat Estate Tat Kai House	Free-field	3/F podium
NMC05	Hong Wah Court Block B Yee Hong House	Façade	G/F

NOISE MONITORING PARAMETERS, FREQUENCY AND DURATION

- 4.1.2. Noise monitoring shall be carried out at all the designated monitoring stations. The monitoring frequency shall depend on the scale of the construction activities. The following is an initial guide on the regular monitoring frequency for each station on a weekly basis when noise generating activities are underway:
 - One set of measurements between 0700-1900 hours on normal weekdays (six consecutive Leg/5min readings);
 - One set of measurements between 1900-2300 hours;
 - One set of measurements between 2300-0700 hours of next day; and
 - One set of measurements between 0700-2300 hours on holidays (three consecutive Leg/5min readings).
- 4.1.3. For the latter 3 sets of measurements specified in Section 4.1.2 above, one set of measurements shall at least include 3 consecutive Leg (5min) results.
- 4.1.4. Supplementary information for data auditing, statistical results such as L10 and L90 shall also be obtained for reference.
- 4.1.5. If a school exists near the construction activity, noise monitoring shall be carried out at the monitoring stations for the schools during the examination periods. The ET leader shall liaise with the school's personnel and the examination authority to ascertain the exact dates and times of all examination periods during the course of the contract.

Service Contract No: EDO/01/2017
Environmental Team for
Development of Anderson Road Quarry Site
Road Improvement Works
Monthly EM&A Report (September 2020)

MONITORING EQUIPMENT

4.1.6. Noise monitoring was performed using sound level meter at the designated monitoring locations. The sound level meters shall comply with the International Electrotechnical Commission Publications 651:1979 (Type 1) and 804:1985 (Type 1) specifications. Acoustic calibrator shall be deployed to check the sound level meters at a known sound pressure level. Brand and model of the equipment is given in **Table 4.2**.

Table 4.2 Noise Monitoring Equipment

Equipment	Brand and Model	Series Number	
Integrated Sound Level Meter	NTi XL2	A2A-15269-EO	
Acoustic Calibrator	Larson Davis CAL200	13437	

4.1.7. The calibration certificates of the noise monitoring equipment are attached in Appendix 4.2.

SAMPLING PROCEDURE AND MONITORING EQUIPMENT

4.1.8. Monitoring Procedure

- (a) The monitoring station shall normally be at a point 1m from the exterior of the sensitive receiver's building façade and be at a position 1.2m above the ground.
- (b) Façade measurements were made at the monitoring locations. For free-field measurement, a correction factor of +3 dB (A) would be applied.
- (c) The battery condition was checked to ensure the correct functioning of the meter.
- (d) Parameters such as frequency weighting, the time weighting and the measurement time were set as follows:
- (e) Frequency weighting: A, Time weighting: Fast, Measurement time set: continuous 5 mins
- (f) Prior and after to the noise measurement, the meter was checked using the acoustic calibrator for 94dB (A) at 1000 Hz. If the difference in the calibration level before and after measurement was more than ±1 dB (A), the measurement would be considered invalid and repeat of noise measurement would be required after re-calibration or repair of the equipment.
- (g) Noise measurements shall not be made in fog, rain, wind with a steady speed exceeding 5m/s or wind with gusts exceeding 10m/s. The wind speed shall be checked with a portable wind speed meter capable of measuring the wind speed in m/s.



Service Contract No: EDO/01/2017
Environmental Team for
Development of Anderson Road Quarry Site
Road Improvement Works
Monthly EM&A Report (September 2020)

4.1.9. Maintenance and Calibration

- (a) The microphone head of the sound level meter was cleaned with soft cloth at regular intervals.
- (b) The sound level meter and calibrator were calibrated at yearly intervals.

EVENT AND ACTION PLAN

4.1.10. Noise Standards for Daytime Construction Activities are specified under EIAO-TM. The Action and Limit levels for construction noise are defined in **Table 4.3** and <u>Appendix 4.1</u>. Should non-compliance of the criteria occurs, action in accordance with the Event and Action Plan in <u>Appendix 6.1</u> shall be carried out.

Table 4.3 Action and Limit Level for Noise Monitoring

		Limit Level (dB(A))					
Monitoring Station	· I		0700-2300 hrs on holidays (including Sundays); and 1900-2300 hrs on all days ²	2300-0700 hrs of all days ²			
NMC01		65 / 70 ¹					
NMC02	When one	75					
NMC03	documented complaint is	75	60 / 65 / 70 ³	45 / 50 / 55 ³			
NMC04	received	75					
NMC05		75]				

Remark 1: Limit level of NMC01 - Kei Shun Special School reduce to 65 dB (A) during examination periods if any.

Remark 2: Construction noise during restricted hours is under the control of Noise Control Ordinance Limit Level to be selected based on Area Sensitivity Rating.

Remark 3: Limit Level for restricted hour monitoring shall act as reference level only. Investigation would be conducted on CNP compliance if exceedance recorded during restricted hour noise monitoring period.

Service Contract No: EDO/01/2017
Environmental Team for
Development of Anderson Road Quarry Site
Road Improvement Works
Monthly EM&A Report (September 2020)

4.2 Air Monitoring

AIR QUALITY MONITORING STATIONS

4.2.1. The air monitoring stations for the Project are listed and shown in *Table 4.4* and *Figure 4.3* & 4.4.

Table 4.4 Air Monitoring Station

Monitoring Station	Monitoring Location	Level (in terms of no. of floor)
NCWBR_AMS-1	Shun Lee Fire Station	2/F Roof
NCWBR_AMS-2	Shun Lee Estate Lee Hang House	G/F
NCWBR_AMS-3	Shun Lee Disciplined Services Quarters (Block 6)	4/F podium
NCWBR_AMS-4	Sienna Garden	G/F
NCWBR_AMS-5	Shun Chi Court Shun Fung House	Roof
LTR_AMS-1	St Edward's Catholic Primary School	G/F
LTR_AMS-2	Environmental Protection Department's Restored Landfill Site Office	G/F
LTR_AMS-3	Po Tat Estate Tat Kai House	3/F podium

AIR MONITORING PARAMETERS, FREQUENCY AND DURATION

- 4.2.2. One-hour TSP levels should be measured to indicate the impacts of construction dust on air quality.
- 4.2.3. The sampling frequency of at least three times in every six-days should be undertaken when the highest dust impact occurs.

SAMPLING PROCEDURE AND MONITORING EQUIPMENT

4.2.4. Monitoring Procedures

- (a) Check the calibration period of portable direct reading dust meter prior to monitoring (The direct reading dust meter was calibrated at 2-years interval and checked with High Volume Sampler (HVS) yearly.)
- (b) Record the site condition near / around the monitoring stations.
- (c) Install the portable direct reading dust meter to the monitoring location.
- (d) Slide the power switch to turn the power on.
- (e) Check of portable direct reading dust meter to ensure the equipment operation in normal condition.



Service Contract No: EDO/01/2017
Environmental Team for
Development of Anderson Road Quarry Site
Road Improvement Works
Monthly EM&A Report (September 2020)

- (f) Select the period of measurement to 60mins.
- (g) Check and set the correct time.
- (h) Select the appropriate unit display for the equipment.
- (i) Slide the power switch to turn the power off when the monitoring period ended (3 times 1 hour TSP monitoring per day).
- (j) Uninstall the portable direct reading dust meter
- (k) Collected the sampled data for analysis.
- (I) Remark: Procedures (c) to (h) may be different subject to the brands and models of portable direct reading dust meter

4.2.5. Maintenance and Calibration

- (a) The direct reading dust meter was calibrated at 2-years interval and checked with High Volume Sampler (HVS) yearly to determine the accuracy and validity of the results measured.
- (b) Checking of direct reading dust meter will be carried out in order to determine the conversion factor between the direct reading dust meter and the standard equipment, HVS. The comparison check is to be considered valid based on correlation coefficient checked by HOKLAS laboratory.
- 4.2.6. The 1-hour TSP air quality monitoring was performed by using portable direct reading dust meters at each designated monitoring station. The brand and model of the equipment are given in **Table 4.5**.

Table 4.5 Air Quality Monitoring Equipment

Equipment	Brand and model	Series Number
Portable direct reading	Met One BT- 645	X19295 X19296 X19297 X19298 X19299 R22586
dust meter	Met One AEROCET 831	W15448 W15449 W16848 Y23153 Y23154 Y23160

4.2.7. The calibration certificates of the air quality monitoring equipment are attached in Appendix 4.2.

Service Contract No: EDO/01/2017
Environmental Team for
Development of Anderson Road Quarry Site
Road Improvement Works
Monthly EM&A Report (September 2020)

WIND DATA

4.2.8. The representative wind data from Tate's Cairn HKO Automatic Weather Station and Tseung Kwan O HKO Automatic Weather Station were obtained covering the 1-hr TSP monitoring periods. The wind data were extracted and shown in Appendix 4.3.

EVENT AND ACTION PLAN

4.2.9. The Action and Limit levels for construction air quality are defined in **Table 4.6** and <u>Appendix 4.1</u>. Should non-compliance of the air quality criteria occur, action in accordance with the Event and Action Plan in <u>Appendix 6.1</u> shall be carried out.

Table 4.6 Action and Limit Level for Air Quality Monitoring

Monitoring Locations	1-hour TSP Level in μg/m3				
	Action Level	Limit Level			
NCWBR_AMS-1	284.4	500.0			
NCWBR_AMS-2	282.4	500.0			
NCWBR_AMS-3	287.9	500.0			
NCWBR_AMS-4	281.6	500.0			
NCWBR_AMS-5	270.0	500.0			
LTR_AMS-1	272.1	500.0			
LTR_AMS-2	281.1	500.0			
LTR_AMS-3	285.1	500.0			

4.3 Water Quality Monitoring

WATER QUALITY MONITORING STATIONS

4.3.1. Water quality monitoring was undertaken at 7 monitoring stations in the reporting month. The proposed water quality monitoring stations of the Project are shown in *Table 4.7* and *Figure* 4.5 & 4.6.

Table 4.7 Marine Water Quality Stations for Water Quality Monitoring

Inland Water	Stations	Description	Easting	Northing
	E	Upstream Control Station	841329	821753
	F	Downstream Impact Station	841469	821635
Channelized nullah across the Project site	AC1	Upstream Reference Station	-	-
	AC2	Upstream Reference Station	-	-



Service Contract No: EDO/01/2017 Environmental Team for Development of Anderson Road Quarry Site Road Improvement Works Monthly EM&A Report (September 2020)

	AC3	Upstream Reference Station	-	-
Ma Yau Tong Stream	Н	Upstream Control Station	843008	819880
ina raa rang dadan	I	Downstream Impact Station	842652	819573

WATER QUALITY PARAMETERS, FREQUENCY AND DURATION

- 4.3.2. The levels of dissolved oxygen (DO), turbidity and pH shall be measured in situ while suspended solids (SS) is determined by laboratory analysis at all the designated monitoring stations.
- 4.3.3. In association with the water quality parameters, other relevant data shall also be recorded, such as monitoring location / position, time, water temperature, salinity, DO saturation, weather conditions, and any special phenomena underway near the monitoring station.
- 4.3.4. The sampling frequency of at least three days per week should be undertaken when the highest dust impact occurs. Upon completion of the construction works, the monitoring exercise at the designated monitoring locations should be continued for four weeks in the same manner as the impact monitoring.
- 4.3.5. The interval between two sets of monitoring should not be less than 36 hours except where there are exceedances of Action and/or Limit Levels, in which case the monitoring frequency will be increased.
- 4.3.6. Replicate in-situ measurements should be carried out in each sampling event.

SAMPLING PROCEDURES AND MONITORING EQUIPMENT

<u>Dissolved Oxygen And Temperature Measuring Equipment</u>

- 4.3.7. The instrument should be a portable, weatherproof dissolved oxygen measuring instrument complete with cable, sensor, comprehensive operation manuals, and use a DC power source. It should be capable of measuring:
 - a dissolved oxygen level in the range of 0-20 mg/l and 0-200% saturation
 - a temperature of 0-45 degree Celsius
- 4.3.8. It should have a membrane electrode with automatic temperature compensation complete with a cable. Sufficient stocks of spare electrodes and cables should be available for replacement where necessary. (e.g. YSI model 59 meter, YSI 5739 probe, YSI 5795A submersible stirrer with reel and cable or an approved similar instrument).
- 4.3.9. Should salinity compensation not be build-in in the DO equipment, in-situ salinity shall be measured to calibrate the DO equipment prior to each DO measurement.

21

am

Lam Environmental Services Limited

Service Contract No: EDO/01/2017 Environmental Team for Development of Anderson Road Quarry Site Road Improvement Works Monthly EM&A Report (September 2020)

Turbidity Measurement Instrument

4.3.10. The instrument should be a portable, weatherproof turbidity-measuring instrument complete with comprehensive operation manual. The equipment should use a DC power source. It should have a photoelectric sensor capable of measuring turbidity between 0-1000 NTU and be complete with a cable (e.g. Hach model 2100P or an approved similar instrument).

Sampler

4.3.11. Due to low water level as mentioned in Section 6.4.3 of the EIA report, bucket sampler (Approximate 1L) will be use instead of water sampler in order to obtain surface water sample without disturb the stream sediment and collect representative results.

<u>Salinity</u>

4.3.12. A portable salinometer capable of measuring salinity in the range of 0-70 ppt shall be provided for measuring salinity of the water at each of monitoring location.

MONITORING METHODOLOGY

4.3.13. Monitoring Procedure

- (a) The condition near the monitoring stations shall be observed and recorded on the data log sheet.
- (b) Check of sensors and electrodes with certified standard solutions before each use.
- (c) Wet bulb calibration for a DO meter should be carried out before measurement.
- (d) Sample would be taken using bucket sampler at surface level.
- (e) Transfer the sampled water carefully into cleaned water bottles (2x 1000ml) provided by the laboratory at the spot after the collection of the water sample for the subsequent laboratory Suspended Solid testing.
- (f) Transfer the sampled water from the bucket sampler to the rinsed water container for in-situ measurement (In case of the in-situ measurement cannot be carried at spot due to safety and adverse weather condition, sampled water from the bucket sampler will be transfer to cleaned water bottles provided by laboratory. Then, In-situ measurement will be conducted at a safe location which sampled water inside cleaned water bottle will be transfer to the rinsed water container for in-situ measurement) In-situ measurement shall be measured in duplicate.
- (g) Parameters including Water Temperature (°C), pH (units), Salinity (ppt), DO (mg/L), DO saturation (%) will be measured by the Multifunctional Meter and Turbidity (NTU) will be measured by turbid meter. (Water Temperature and Salinity will be measured as reference parameters)
- (h) Record the result on the data log sheet and record any special finding during / after in-situ measurement.
- (i) The water sample bottles will be stored in a cool box (at cooled to 4°C without being frozen), which shall be delivered to HOKLAS laboratory (ALS Technichem (HK) Pty

Service Contract No: EDO/01/2017
Environmental Team for
Development of Anderson Road Quarry Site
Road Improvement Works
Monthly EM&A Report (September 2020)

Ltd) for further testing to determine the level of SS.

4.3.14. Maintenance and Calibration

- (a) The responses of sensors and electrodes of the water quality monitoring equipment were cleaned and checked at regular intervals.
- (b) DO meter (Multifunctional Meter) and turbid meter was certified by a laboratory accredited under HOKLAS or any other international accreditation scheme, and subsequently re-calibrated at three monthly intervals.
- 4.3.15. Brand and model of the equipment are given in Table 4.8.

Table 4.8 Water Quality Monitoring Equipment

Equipment	Brand and model	Series Number
Multifunctional Meter	YSI Professional Plus	17F100236 19H100656
Turbid meter	Xin Rui WGZ-3B	1807079 1807077

4.3.16. The calibration certificates of the water quality monitoring equipment are attached in Appendix 4.2.

LABORATORY MEASUREMENT / ANALYSIS

4.3.17. Analysis of suspended solids has been carried out in a HOKLAS accredited laboratory, which is ALS Technichem (HK) Pty Ltd.

EVENT AND ACTION PLAN

4.3.18. The Action and Limit levels for construction water quality are defined in **Table 4.9** and <u>Appendix 4.1</u>. Should the monitoring results of the water quality parameters at any designated monitoring station exceed the water quality criteria, action in accordance with the Event and Action Plan in <u>Appendix 6.1</u> shall be carried out.

Table 4.9 Action and Limit Level for Water Quality Monitoring

Monitoring Station	Surface pH			ce DO g/L)	Surf Turbidit		Surfa (mç	ce SS g/L)
	Action Level	Limit Level	Action Level	Limit Level	Action Level	Limit Level	Action Level	Limit Level
Е	-	-	-	-	-	-	-	-



Service Contract No: EDO/01/2017 Environmental Team for Development of Anderson Road Quarry Site Road Improvement Works Monthly EM&A Report (September 2020)

F	Beyond the range of 6.6-8.4	Beyond the range of 6.5-8.5	5.8	5.5	24.4	32.7	17.0	23.8
AC1	-	-	-	-	-	-	-	-
AC2	-	-	-	-	-	-	-	-
AC3	-	-	-	-	-	-	-	-
Н	-	-	-	-	-	-	-	-
I	Beyond the range of 6.6-8.4	Beyond the range of 6.5-8.5	5.5	5.4	206.9	214.2	172.8	201.4

^{*}Remarks:

The value of 1.0mg/L was taken as the value for measurement with suspended solid level of <1.0mg/L for Action and Limit level calculation.

It is recommended that upstream monitoring station (monitoring station E, AC1, AC2, AC3 and H) would be taken as control reference for exceedance investigation only. Action and limit level would not be establish using the baseline data.

am

Lam Environmental Services Limited

Service Contract No: EDO/01/2017
Environmental Team for
Development of Anderson Road Quarry Site
Road Improvement Works
Monthly EM&A Report (September 2020)

5. Monitoring Results

- 5.0.1 The environmental monitoring will be implemented based on the division of works areas of each designed projects. Overall layout showing work areas and monitoring stations is shown in <u>Figure 2.1</u> and Figure 4.1 4.6 respectively.
- 5.0.2 The environment monitoring schedules for reporting month and coming month are presented in **Appendix 5.1.**

5.1 Noise Monitoring Results

- 5.1.1 Ad- hoc noise monitoring for NMC05 was conducted on 2, 10, 16, 24 and 29 September 2020.
- 5.1.2 No action or limit level exceedance was recorded during this reporting period.
- 5.1.3 Noise monitoring results measured in this reporting period are reviewed and summarized.

 Details of noise monitoring results and graphical presentation can be referred in <u>Appendix</u>

 5.2.

5.2 Air Monitoring Results

- 5.2.1 All 1-hour TSP monitoring was conducted as scheduled in the reporting month.
- 5.2.2 One action level exceedance was recorded at station LTR_AMS-2 Environmental Protection Department's Restored Landfill Site Office on 15 September 2020 in the reporting period. After investigation, the exceedance was considered not related to Project.
- 5.2.3 Air quality monitoring results measured in this reporting period are reviewed and summarized.

 Details of air monitoring results and graphical presentation can be referred in Appendix 5.3.

5.3 Water Quality Monitoring Results

- 5.2.4 No water can be collected at Station AC1 during this reporting period as the station was dried out during the monitoring scheduled in the reporting month.
- 5.2.5 Two limit level exceedances of Suspended Solid at Station I were recorded on 2 and 23 September 2020.
- 5.2.6 Two action level exceedances of Suspended Solid at Station F were recorded on 2 and 23 September 2020.
- 5.2.7 Six limit level exceedances of Suspended Solid at Station F were recorded on 11, 16, 18, 21, 25 and 28 September 2020.

Service Contract No: EDO/01/2017
Environmental Team for
Development of Anderson Road Quarry Site
Road Improvement Works
Monthly EM&A Report (September 2020)

- 5.2.8 Four limit level exceedances of Turbidity at Station F were recorded on 11, 18, 21 and 23 September 2020.
- 5.2.9 Two limit level exceedances of pH at Station F were recorded on 11 and 21 September 2020.
- 5.2.10 After investigation, the exceedances recorded on 2, 11, 18, 21, 23, 25 and 28 September 2020 was not related to Project.
- 5.2.11 For the exceedance recorded on 16 September 2020, the weather was rainy from 14 to 16 September 2020 and flooding was observed on site. Water in slightly grey colour was observed at monitoring station F during water quality monitoring. RC works, ground investigation, demolition of median island and piling were commenced at RIW2 construction site area under Contract No. NE/2017/03 on 16 September 2020. Silty water within the construction site flowing into the public drainage was observed. Turbidity and suspended solid results were not high at station E (11.4NTU and 5.7mg/L) and station AC2 (5.8NTU and 5.4mg/L) but high at station AC3 (16.3NTU and 18.1mg/L). In view of the above, it is considered that the exceedance was project related.
- 5.3.1 Water quality monitoring results measured in this reporting period are reviewed and summarized. Details of water quality monitoring results and graphical presentation can be referred in **Appendix 5.4**.

5.4 Waste Management

5.4.1 The quantities of waste for disposal in the Reporting Period are summarized in **Table 5.1** and **Table 5.2**. The Monthly Summary Waste Flow Table is shown in <u>Appendix 5.5</u>. Whenever possible, materials were reused on-site as far as practicable.

Table 5.1 Summary of Quantities of Inert C&D Materials

Waste Type	Quantity (this month)	Quantity (Project commencement to the end of last month)	Cumulative Quantity-to-Date	Disposal Location
Hard Rock and Large Broken Concrete (Inert) (in '000m3)	0	0	0	Nil
Reused in this Contract (Inert) (in '000m3)	0.398	2.171	2.569	Nil

Service Contract No: EDO/01/2017 Environmental Team for Development of Anderson Road Quarry Site Road Improvement Works Monthly EM&A Report (September 2020)

Waste Type	Quantity (this month)	Quantity (Project commencement to the end of last month)	Cumulative Quantity-to-Date	Disposal Location
Reused in other Projects (Inert) (in '000m3)	0.570	15.003	15.573	Nil
Disposal as Public Fill (Inert) (in '000m3)	2.482	39.487	41.969	TKO137

Table 5.2 Summary of Quantities of C&D Wastes

Waste Type	Quantity (this month)	Quantity (Project commencement to the end of last month)	Cumulative Quantity-to-Date	Disposal Location
Metals (in '000kg)	0.003	0.143	0.146	Nil (waste recycle was arranged)
Paper / Cardboard Packing (in '000kg)	0.022	3.094	3.116	Nil (waste recycle was arranged)
Plastics (in '000kg)	0.751	4.581	5.332	Nil (waste recycle was arranged)
Chemical Wastes (in '000kg)	0	1.0	1.0	Nil
General Refuses (in '000m3)	0.024	0.632	0.656	SENT



Service Contract No: EDO/01/2017 Environmental Team for Development of Anderson Road Quarry Site Road Improvement Works Monthly EM&A Report (September 2020)

6. Compliance Audit

- 6.0.1. The Event Action Plan for construction noise, air quality and water quality are presented in *Appendix 6.1*.
- 6.0.2. The summary of exceedance is presented in *Appendix* 6.2.

6.1 Noise Monitoring.

6.1.1 No action or limit level exceedance was recorded during this reporting period.

6.2 Air Quality Monitoring

6.2.1 One action level exceedance was recorded at station LTR_AMS-2 – Environmental Protection Department's Restored Landfill Site Office on 15 September 2020 in the reporting period. After investigation, the exceedance was considered not related to Project.

6.3 Water Quality Monitoring

- 6.3.1 No water can be collected at Station AC1 during this reporting period as the station was dried out during the monitoring scheduled in the reporting month.
- 6.3.2 Two limit level exceedances of Suspended Solid at Station I were recorded on 2 and 23 September 2020.
- 6.3.3 Two action level exceedances of Suspended Solid at Station F were recorded on 2 and 23 September 2020.
- 6.3.4 Six limit level exceedances of Suspended Solid at Station F were recorded on 11, 16, 18, 21, 25 and 28 September 2020.
- 6.3.5 Four limit level exceedances of Turbidity at Station F were recorded on 11, 18, 21 and 23 September 2020.
- 6.3.6 Two limit level exceedances of pH at Station F were recorded on 11 and 21 September 2020.
- 6.3.7 After investigation, the exceedances recorded on 2, 11, 18, 21, 23, 25 and 28 September 2020 was not related to Project.
- 6.3.8 For the exceedance recorded on 16 September 2020, the weather was rainy from 14 to 16 September 2020 and flooding was observed on site. Water in slightly grey colour was observed at monitoring station F during water quality monitoring. RC works, ground investigation, demolition of median island and piling were commenced at RIW2 construction



Service Contract No: EDO/01/2017 Environmental Team for Development of Anderson Road Quarry Site Road Improvement Works Monthly EM&A Report (September 2020)

site area under Contract No. NE/2017/03 on 16 September 2020. Silty water within the construction site flowing into the public drainage was observed. Turbidity and suspended solid results were not high at station E (11.4NTU and 5.7mg/L) and station AC2 (5.8NTU and 5.4mg/L) but high at station AC3 (16.3NTU and 18.1mg/L). In view of the above, it is considered that the exceedance was project related.

- 6.4 Review of the Reasons for and the Implications of Non-compliance
- 6.4.1 No environmental non-compliance was recorded in the reporting month.
- 6.5 Summary of action taken in the event of and follow-up on non-compliance
- 6.5.1 There was no particular action taken since no non-compliance was recorded in the reporting period.

Service Contract No: EDO/01/2017 Environmental Team for Development of Anderson Road Quarry Site Road Improvement Works Monthly EM&A Report (September 2020)

7. Environmental Site Audit

- 7.0.1. Within this reporting month, weekly environmental site audits were conducted on 4, 11, 18, 25 and 30 September 2020. IEC attended the joint site inspection on 11 September 2020.
- 7.0.2. No non-compliance was found during the site inspection while reminders on environmental measures were recommended. Results and findings of these inspections in this reporting month are listed below in Table 7.1.

Table 7.1 Summary of Environmental Inspections

Item	Date	Reminder(s)/ Observation(s)	Action taken by Contractor	Outcome
20200911_1	11 Sep 2020	The debris in the U-channel shall be removed (D3 slope of RIW3)	The debris have been removed	Item was rectified on 18 September 2020
20200911_2	11 Sep 2020	The gaps and spacing among the noise barriers should be avoided (D3 slope of RIW3)	Pending	Pending
20200911_3	11 Sep 2020	Chemical leakage was observed. It should be removed with proper procedure, like treating as chemical waste (D3 slope of RIW3)	Rectified	Item was rectified on 25 September 2020
20200911_4	11 Sep 2020	Bunds should be improved (D3 slope of RIW3)	Bunds have been improved	Item was rectified on 25 September 2020
20200918_1	18 Sep 2020	The noise barriers should be erected properly that gaps and spacing should be avoided (D3 slope of RIW3)	Pending	Pending
20200918_2	18 Sep 2020	The chemical containers should be stored properly to avoid leakage contaminating the surroundings	The chemical containers have been removed	Item was rectified on 25 September 2020
20200925_1	25 Sep 2020	The damaged sandbags as bunds should be replaced (RIW 1)	Damaged sand bags have been replaced	Item was rectified on 30 September 2020
20200925_2	25 Sep 2020	The NRMM label should be replaced with correct colour (RIW1)	NRMM label has been replaced	Item was rectified on 30 September 2020
20200925_3	25 Sep 2020	The chemical containers should be removed and stored properly on	The chemical containers have been removed	Item was rectified on 30 September



Service Contract No: EDO/01/2017 Environmental Team for Development of Anderson Road Quarry Site Road Improvement Works Monthly EM&A Report (September 2020)

		chemical waste (RIW1)		2020
20200930_1	30 Sep 2020	Noise barriers should be erected properly in order to screen the working area of the breaker (D3 slope of RIW3)	Pending	Pending
20200930_2	30 Sep 2020	The discharge quality was not satisfactory. The wastewater treatment facilities should be reviewed (D3 slope of RIW3)	Pending	Pending

- 7.0.3. Within this reporting month, biweekly landscape site audits were conducted on 8 and 23 September 2020.
- 7.0.4. No non-compliance was found during the landscape site inspection. Results and findings of these inspections in this reporting month are listed below in Table 7.2.

Table 7.2 Summary of Landscape site inspections

Item	Date	Reminder(s)/ Observation(s)	Action taken by Contractor	Outcome
20200908_1	8 Sep 2020	Hangers was reminded to remove on tree. (RIW1)	Hangers has been removed.	Item was rectified on 23 September 2020
20200908_2	26 Aug 2020	Tag missing was observed on P-T00087(T). (RIW3)	Tree tag has been provided.	Item was rectified on 23 September 2020
20200908_3	8 Sep 2020	Construction tools shall not store in nusery area. (RIW3)	Construction tools have been removed.	Item was rectified on 23 September 2020
20200923_1	23 Sep 2020	Construction material should be stored outside the tree protection zone. (RIW1)	On-going	On-going

- 7.0.5. Within this reporting month, monthly ecological monitoring was conducted on 23 September 2020.
- 7.0.6. No non-compliance was found during the ecological monitoring. Results and finding of the inspection in this reporting month is listed below in Table 7.3



Service Contract No: EDO/01/2017 Environmental Team for Development of Anderson Road Quarry Site Road Improvement Works Monthly EM&A Report (September 2020)

Table 7.3 Summary of Ecological Monitoring

Date	Item	Reminder(s)/ Observation(s)	Action taken by Contractor	Outcome
-	-	-	-	1

Service Contract No: EDO/01/2017
Environmental Team for
Development of Anderson Road Quarry Site
Road Improvement Works
Monthly EM&A Report (September 2020)

8. Complaints, Notification of Summons and Prosecution

- 8.0.1. Six environmental complaints were received in this reporting month. Investigation summary are attached in **Appendix 8.1**.
- 8.0.2. The details of cumulative complaint log and updated summary of complaints are presented in **Appendix 8.1**.
- 8.0.3. Cumulative statistic on complaints and successful prosecutions are summarized in **Table 8.1** and **Table 8.2** respectively.

Table 8.1 Cumulative Statistics on Complaints

Reporting Period	No. of Complaints
September 2020	6
Project commencement to the end of last reporting month	13
Total	19

Table 8.2 Cumulative Statistics on Successful Prosecutions

Environmental Parameters	Cumulative No. Brought Forward	No. of Successful Prosecutions this month (Offence Date)	Cumulative No. Project-to-Date
Air	-	0	0
Noise	-	0	0
Water	-	0	0
Waste	-	0	0
Total	-	0	0

8.0.4. Several complaints for noise nuisance at Lin Tak Road were received from public and district councillor referred by EPD and AECOM respectively. Ad-hoc measurement for investigating the complaints in September, other than the regular monitoring as scheduled according to EM&A manual and ad-hoc monitoring due to the previous complaints, has been done on 30 September 2020 at NMC-05 - G/F, Hong Wah Court Block B Yee Hong House. As exceedances were recorded in ad-hoc measurement dated 30 September, additional monitoring was arranged in 3 October. Details of the complaint investigation will be presented in EM&A report of October. The results are as shown in **Table 8.3**. According to the results of the ad-hoc measurement, construction noise levels exceeding 75 dB have been recorded and the breaking work was observed as the major source causing the exceedance. Base on the

Lam Environmental Services Limited

Service Contract No: EDO/01/2017 Environmental Team for Development of Anderson Road Quarry Site Road Improvement Works Monthly EM&A Report (September 2020)

observation during the monitoring, the breaking work at Lin Tak Road should be the major noise source causing the exceedance and should also be the major noise nuisance to the public. The contractor was recommended to erect the noise barrier properly, reviewing the condition of noise barrier before operation and better sequencing and scheduling of works.

Table 8.3 Results of special measurements conducted due to complaint investigation

			Measur	ement Nois	se Level	Average Noise Level	Baseline Level	Construction Noise Level	Limit Level			
Date	Weather	Time	Leq	L10	L90	Leq	Leq	Leq	Leq			
			Unit	dB(A), (5-	min)		Unit: dB(A), (30-min)					
		14:15	66.3	67.3	65.2							
30 Sep 2020		14:20	62.2	64.0	58.6							
	Fine	14:25	62.4	64.8	59.1	64	61.8	59	75			
	FILE	14:30	61.7	63.7	59.2	04	01.0	39	73			
		14:35	62.5	64.7	59.7							
		14:40	64.0	66.5	60.3							
		16:07	78.9	81.7	65.3		61.8	77				
		16:12	77.7	80.6	65.9	77						
30 Sep 2020	Fine	16:17	77.4	79.7	66.1				75			
		16:22	75.5	79.0	62.8							
		16:27	77.3	80.0	65.6							
		16:32	76.2	79.6	63.8							
		17:00	76.6	79.9	63.2	1	61.8	75				
		17:05	67.5	70.2	62.1							
30 Sep 2020	Fine	17:10	76.5	79.3	66.3	76			75			
•		17:15	73.8	77.7	59.3							
		17:20	76.3	79.8	61.2							
		17:25	77.3	80.4	63.7							
		17:31	77.6	80.7	63.8							
		17:36	77.8	81.2	61.5							
30 Sep 2020	Fine	17:41	75.4	79.5	59.3	77	61.8	77	75			
		17:46	76.8	81.0	60.8							
		17:51	78.2	81.0	67.6							
		17:56	74.8	78.6	65.9							



Lam Environmental Services Limited

Service Contract No: EDO/01/2017 Environmental Team for Development of Anderson Road Quarry Site Road Improvement Works Monthly EM&A Report (September 2020)

9. Conclusion

- 9.0.1. The EM&A programme was carried out in accordance with the EM&A Manual requirements, minor alterations to the programme proposed were made in response to changing circumstances.
- 9.0.2. The performance of the environmental management system of the previous three months (quarter) was generally satisfied. Mitigation measures according to the environmental mitigation implementation schedule and the EIA were generally implemented by the Contractor. Hence, the EM&A programme was considered effective and shall be maintained. The status of the water quality station shall be kept in view, as station E usually was dried out.
- 9.0.3. The scheduled construction activities and the recommended mitigation measures for the coming 2 months are listed in **Table 9.1**. The construction programmes of the Project are provided in **Appendix 9.1**.

Table 9.1 Construction Activities and Recommended Mitigation Measures in Coming Reporting 2 Months

Key Construction Works	Recommended Mitigation Measures
Site formation and temporary soil nail	Dust control during dust generating works;
installation at RWC2 Type 1 & 1a and 2;	• Implementation of proper noise pollution control;
Site formation and temporary soil nail	and
installation for RIW2 Type 6,7 & 8;	Provision of protection to ensure no runoff out of
Gasmain redirection at Slip Road 2;	site area or direct discharge into public drainage
RC base slab construction at KS27; and	system.
Construction at FE1 Footing.	
ELS at Zone 6 & 7;	
Retaining wall construction for Bay 2 to	
8;	
Removal of Lamp posts and erect	
temporary lamp posts at Central Median	
for later road diversion;	
Piling construction at CT4;	
Predrilling works at SE2;	
Mini-pile installation works at RWD1;	
ELS construction for Noise Barrier	
Footing SE1;	
Mini-pile and ELS construction at Slope	
D2;	



Lam Environmental Services Limited

Service Contract No: EDO/01/2017 Environmental Team for Development of Anderson Road Quarry Site Road Improvement Works Monthly EM&A Report (September 2020)

Key Construction Works	Recommended Mitigation Measures
Plate Load Test at Bay 3 of Retaining	
Wall RWD2 at Slope D2;	
Construction of Retaining Wall RWD2 at	
Slope D2;	
Stage 1 rock excavation at Slope D3;	
and	
Retaining wall construction at Slope D3;	
No-fines concrete construction at Slope	
D3;	
Rock-fall Fence (Stage 2) along Lin Tak	
Road.	
Watermain works at Sau Mau Ping	
Road	

Figure 2.1

Project Layout



Figure 2.2

Project Organization Chart

Project Organization Chart

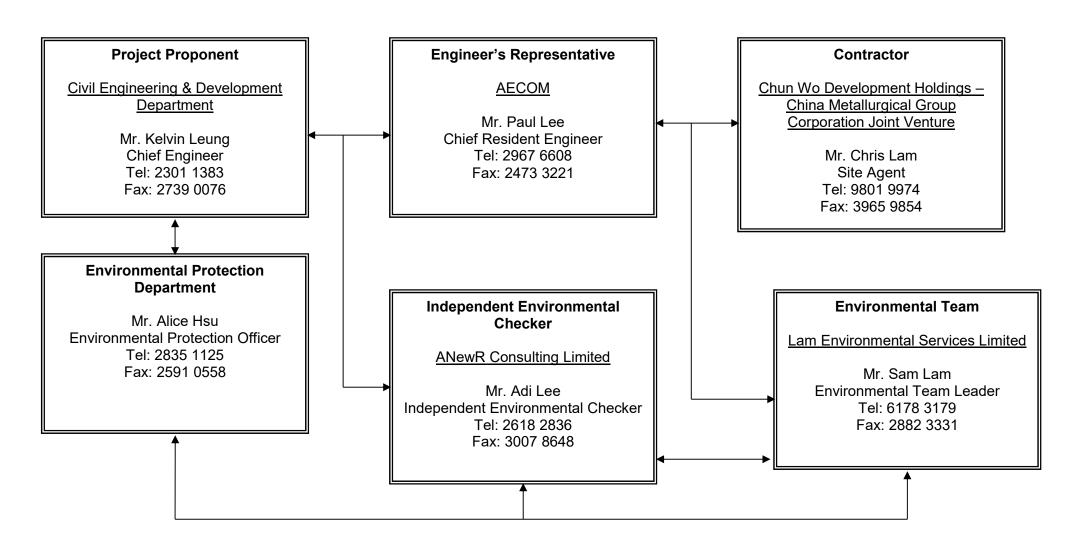
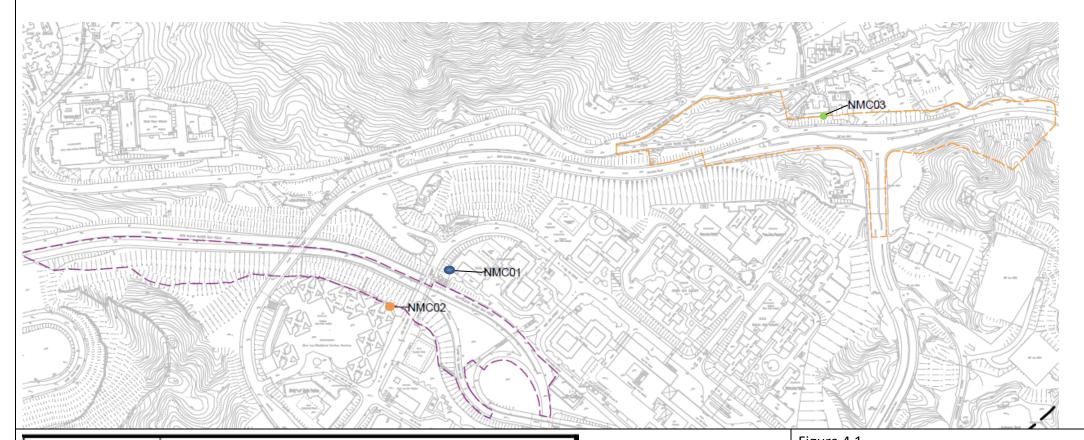


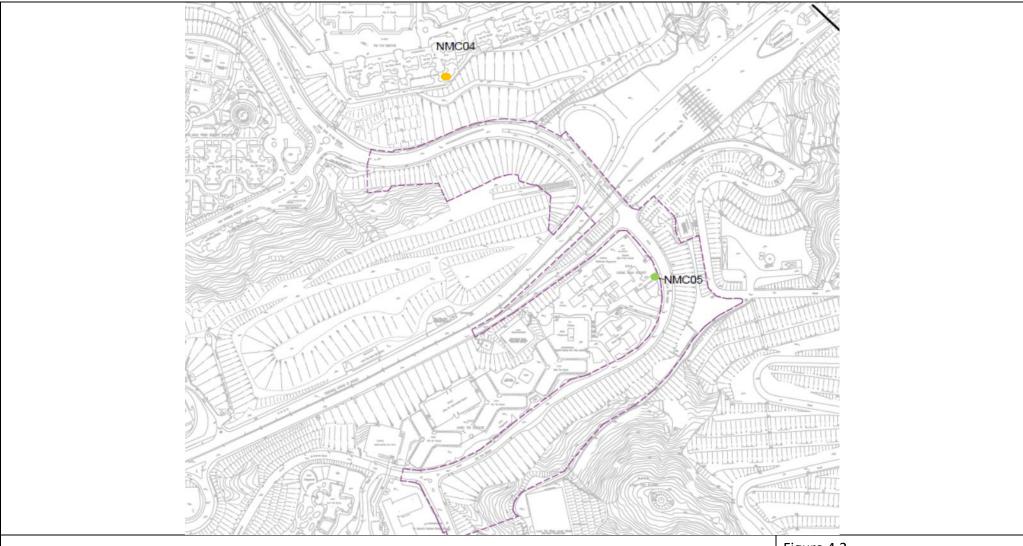
Figure 4.1 to Figure 4.6

Locations of Monitoring Stations



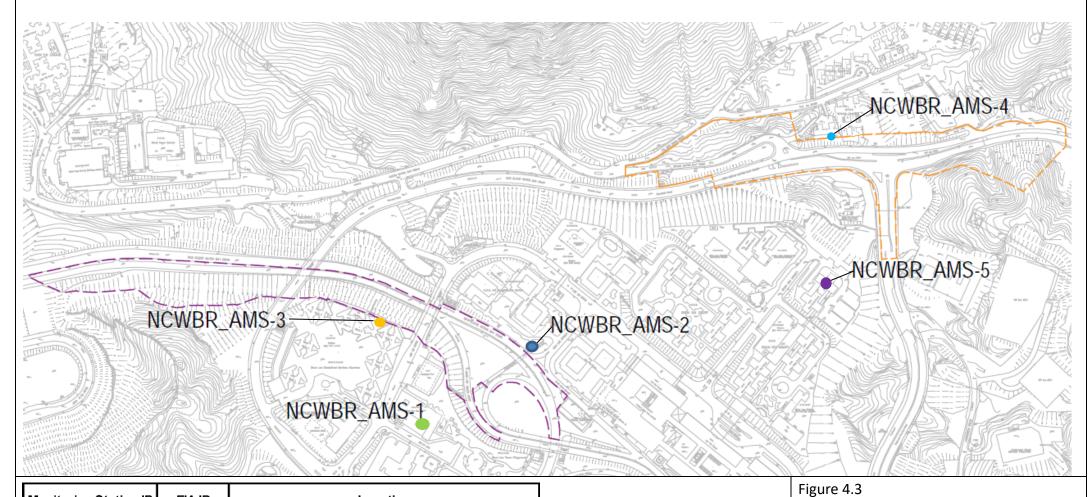
Monitoring Location ID	Description				
Noise Monitoring	Station (Construction Phase)				
NMC01	Kei Shun Special School				
NMC02 Shun Lee Disciplined Services Quarters Block 6					
NMC03 Sienna Garden Block 6					

Figure 4.1
Location of Noise Monitoring Station
(Construction Phase)
(for Road Improvement Work 1 & 2)



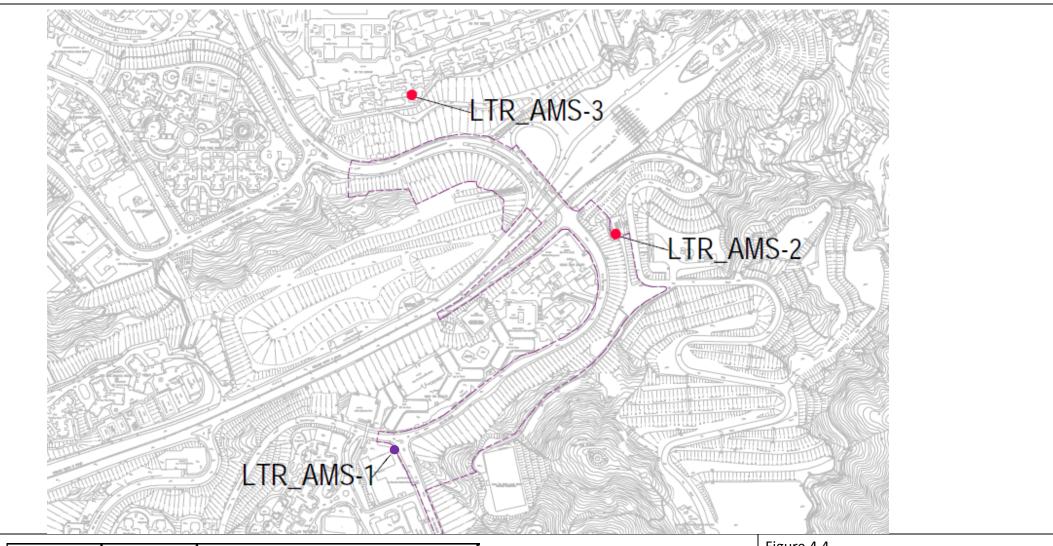
Monitoring Location ID	Description
NMC04	Po Tat Estate Tat Kai House
NMC05	Hong Wah Court Block B Yee Hong House

Figure 4.2
Location of Noise Monitoring Station
(Construction Phase)
(for Road Improvement Work 3)



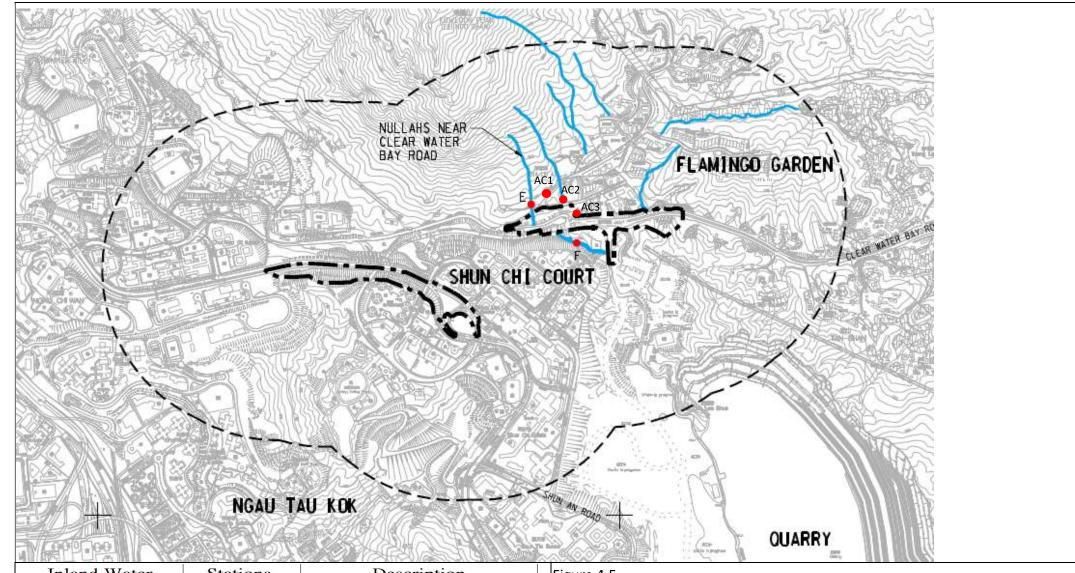
Monitoring Station ID	EIA ID	Location	
NCWBR RIW			
NCWBR_AMS-1	ASLF-1	Shun Lee Fire Station	
NCWBR_AMS-2	ASLE-21	Shun Lee Estate Lee Hang House	
NCWBR_AMS-3	ASLD-10	Shun Lee Disciplined Services Quarters (Block 6)	
NCWBR_AMS-4	AFNS-3	Sienna Garden	
NCWBR_AMS-5 ASCC-05 Shun Chi Court Shun Fung Hou			

Figure 4.3
Location of Air Quality Monitoring Station
(for Road Improvement Work 1 & 2)



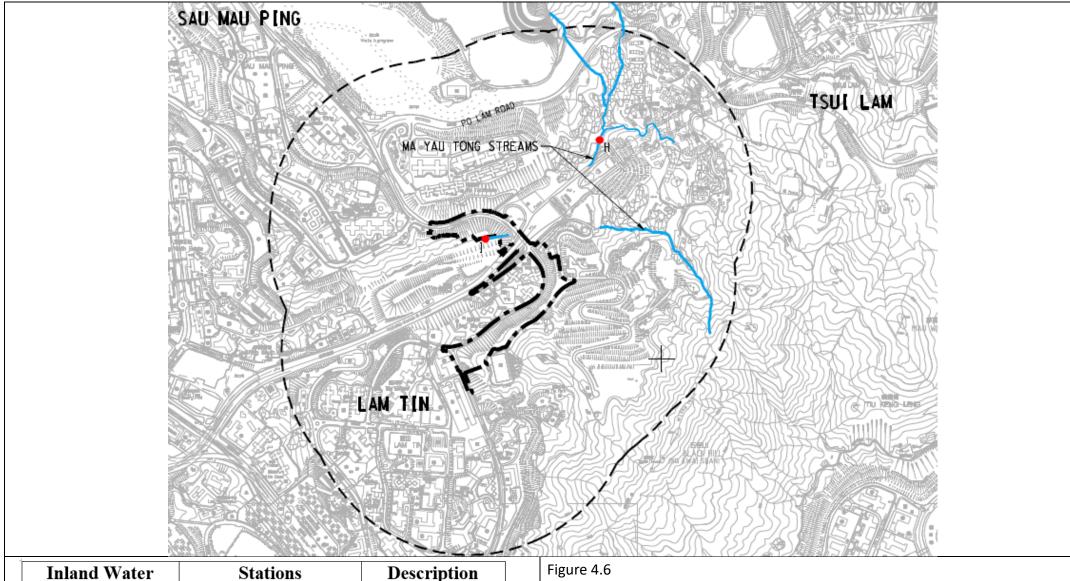
Monitoring Station ID	EIA ID	Location
LTR RIW		
LTR_AMS-1	ASECP-2	St Edward's Catholic Primary School
LTR_AMS-2	AEPD-01	Environmental Protection Department's Restored Landfill Site Office
LTR_AMS-3	APTE-14	Po Tat Estate Tat Kai House

Figure 4.4
Location of Air Quality Monitoring Station
(for Road Improvement Work 3)



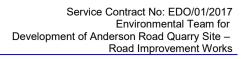
Inland Water	Stations	Description
	Е	Upstream Control Station
Channelized nullah	F	Downstream Impact Station
across the Project	AC1	Upstream Reference Station
site	AC2	Upstream Reference Station
	AC3	Upstream Reference Station

Figure 4.5
Location of Water Quality Monitoring Station
(for Road Improvement Work 1 & 2)



Inland Water	Stations	Description
Ma Yau Tong	Н	Upstream
Stream		Control Station
	I	Downstream
		Impact Station

Location of Water Quality Monitoring Station (for Road Improvement Work 3)



Appendix 3.1

Environmental Mitigation Implementation Schedule

APPENDIX C - IMPLEMENTATION SCHEDULE OF MITIGATION MEASURES

Introduction

This chapter presents the implementation schedule of mitigation measures for the Project. **Table C.1** summarizes the details of the recommended mitigation measures for all works areas. For each recommended mitigation measure, both the location and timing for the mitigation measures have clearly been identified as well as the parties responsible for implementing the mitigation measures and for maintenance (where applicable).

Table C.1 Implementation Schedule of Mitigation Measures

		Location of the	Implementation	Implementation Stage ⁽¹⁾				Relevant
EIA Ref.	Recommeded Mitigation Measures	Measures	Agent	Des	С	0	Dec	Legislation and Guidelines
Air Quality	Impact (Construction Phase)							
4.7.1	Hourly watering with intensity of 0.0455 L/m ² (tentatively) on the active construction area so as to achieve a dust removal efficiency of 87.5%.	Active works areas	CEDD/Contractor		✓			EIAO-TM, AQOs
4.7.2	To minimize the dust impact to the surrounding ASRs, dust suppression measures stipulated in the Air Pollution Control (Construction Dust) Regulation should be incorporated to control dust emission from the site. Major control measures relevant to this Project are listed below, and they are recommended to be included in relevant contract documents.	All works areas	CEDD/Contractor		√			Air Pollution Control (Construction Dust) Regulation
	 Any excavated or stockpile of dusty material should be covered entirely by impervious sheeting or sprayed with water to maintain the entire surface wet and then removed or backfilled or reinstated where practicable within 24 hours of the excavation or unloading; 							
	 Any dusty material remaining after a stockpile is removed should be wetted with water and cleared from the surface of roads; 							
	 A stockpile of dusty material should not extend beyond the pedestrian barriers, fencing or traffic cones; 							
	 The load of dusty materials on a vehicles leaving a construction site should be covered entirely by impervious sheeting to ensure that the dusty materials do not leak form the vehicle; 							

		Location of the	Implementation	Impl	ementa	age ⁽¹⁾	Relevant	
EIA Ref.	Recommeded Mitigation Measures	Measures	Agent	Des	С	0	Dec	Legislation and Guidelines
	 Where practicable, vehicles washing facilities including a high pressure water jet should be provided at every discernible or designated vehicle exit point. The area where vehicle washing takes place and the road section between the washing facilities and the exit point should be paved with concrete, bituminous materials or hardcores; 							
	 When there are open excavation and reinstatement works, hoarding of not less than 2.4m high should be provided as far as practicable along the site boundary with provision for public crossing. Good site practice shall also be adopted by the Contractor to ensure the conditions of the hoardings are properly maintained throughout the construction period; 							
	 The portion of any road leading only to construction site that is within 30m of a vehicle entrance or exit should be kept clear of dusty materials; 							
	 Surfaces where any pneumatic or power-driven drilling, cutting, polishing or other mechanical breaking operation takes place should be sprayed with water or a dust suppression chemical continuously; 							
	 Any area that involves demolition activities should be sprayed with water or a dust suppression chemical immediately prior to, during and immediately after the activities so as to maintain the entire surface wet; 							
	 Where a scaffolding is erected around the perimeter of a building under construction, effective dust screens, sheeting or netting should be provided to enclose the scaffolding from the ground floor level of the building, or a canopy should be provided from the first floor level up to the highest level of the scaffolding; 							
	 Any skip hoist for material transport should be totally enclosed by impervious sheeting; 							
	 Every stock of more than 20 bags of cement or dry pulverised fuel ash (PFA) should be covered entirely by impervious sheeting or placed in an area sheltered on the top and the three sides; 							

		Location of the	Implementation	Impl	ementa	tion Sta	age ⁽¹⁾	Relevant Legislation and Guidelines
EIA Ref.	Recommeded Mitigation Measures	Measures	Agent	Des	С	0	Dec	
	 Cement or dry PFA delivered in bulk should be stored in a closed silo fitted with an audible high level alarm which is interlocked with the material filling line and no overfilling is allowed; and 							
	 Exposed earth should be properly treated by compaction, turfing, hydroseeding, vegetation planting or sealing with latex, vinyl, bitumen, shortcrete or other suitable surface stabiliser within six months after the last construction activity on the construction site or part of the construction site where the exposed earth lies. 							
Air Quality	Impact (Operational Phase)	1						1
N/A	N/A	N/A	N/A					N/A
Noise Impa	act (Construction Phase)							
5.8.1 – 5.8.4	Adoption of Quiet PMEs To reduce the noise impacts at the affected NSRs during normal daytime working hours, mitigation measures such as adopting quiet PME and construction noise barriers are recommended.	All works areas	CEDD/Contractor		√			EIAO-TM
	Construction Noise Barriers							
	To alleviate the construction noise impact on the affected NSRs, construction noise barriers or enclosures would be erected to provide screening from the construction plant.							
Noise Impa	act (Operational Phase)							
5.8.5	Direct mitigation measures in the form of Vertical Noise Barriers, Cantilevered Noise Barriers, Semi-Enclosures and Full Enclosures are proposed on the Project Roads such that the noise level would be reduced to fulfil the EIAO requirements for RIW sites at:	Project roads	CEDD/Contractor			√		EIAO-TM
	Sau Mau Ping Road and Lin Tak Road,							
	J/O Clear Water Bay Road and On Sau Road and							
	New Clear Water Bay Road and Shun Lee Tsuen Road							

		Location of the	Implementation	Imp	lementa	tion St	age ⁽¹⁾	Relevant
EIA Ref.	Recommeded Mitigation Measures	Measures	Agent	Des	С	0	Dec	Legislation and Guidelines
	•							
Water Qua	lity Impact (Construction Phase)	-	1					1
6.9.1 -	Construction Site Run-off and General Construction Activities	All works areas	CEDD/Contractor		✓			ProPECC PN 1/94
6.9.13	Boring and Drilling Water							Construction Site Drainage
	 Water used in ground boring and drilling for site investigation or rock / soil anchoring should as far as practicable be re-circulated after sedimentation. When there is a need for final disposal, the wastewater should be discharged into storm drains via silt removal facilities. 							TM-DSS Water Pollution
	Wheel Washing Water							Control Ordinance
	• All vehicles and plant should be cleaned before they leave a construction site to minimize the deposition of earth, mud, debris on roads. A wheel washing bay should be provided at every site exit if practicable and wash-water should have sand and silt settled out or removed before discharging into storm drains. The section of construction road between the wheel washing bay and the public road should be paved with backfill to reduce vehicle tracking of soil and to prevent site run-off from entering public road drains.							
	Rubbish and Litter							
	 Good site practices should be adopted to remove rubbish and litter from construction sites so as to prevent the rubbish and litter from spreading from the site area. It is recommended to clean the construction sites on a regular basis. 							
	Construction Site Run-off							
	 The site practices outlined in ProPECC PN 1/94 "Construction Site Drainage" should be followed as far as practicable to minimise surface run-off and the chance of erosion. The following measures are recommended to protect water quality and sensitive uses of the coastal area, and when properly implemented should be sufficient to adequately control site discharges so as to avoid water quality impact. 							
	Surface run-off from construction sites should be discharged into storm drains via adequately designed sand/silt removal facilities							

		Location of the	Implementation	lmpl	ementa	tion Sta	age ⁽¹⁾	Relevant
EIA Ref.	Recommeded Mitigation Measures	Measures	Agent	Des	С	0	Dec	Legislation and Guidelines
	such as sand traps, silt traps and sedimentation basins. Channels or earth bunds or sand bag barriers should be provided on site to properly direct stormwater to such silt removal facilities. Perimeter channels at site boundaries should be provided on site boundaries where necessary to intercept storm run-off from outside the site so that it will not wash across the site. Catchpits and perimeter channels should be constructed in advance of site formation works and earthworks.							
	 Silt removal facilities, channels and manholes should be maintained and the deposited silt and grit should be removed regularly, at the onset of and after each rainstorm to prevent local flooding. Any practical options for the diversion and re-alignment of drainage should comply with both engineering and environmental requirements in order to provide adequate hydraulic capacity of all drains. Minimum distance of 100m should be maintained between the discharge points of construction site run-off and the existing saltwater intakes. No effluent will be discharged into typhoon shelter. 							
	• Construction works should be programmed to minimize soil excavation works in rainy seasons (April to September). If excavation in soil cannot be avoided in these months or at any time of year when rainstorms are likely, for the purpose of preventing soil erosion, temporary exposed slope surfaces should be covered e.g. by tarpaulin, and temporary access roads should be protected by crushed stone or gravel, as excavation proceeds. Intercepting channels should be provided (e.g. along the crest / edge of excavation) to prevent storm runoff from washing across exposed soil surfaces. Arrangements should always be in place in such a way that adequate surface protection measures can be safely carried out well before the arrival of a rainstorm.							
	 Earthworks final surfaces should be well compacted and the subsequent permanent work or surface protection should be carried out immediately after the final surfaces are formed to prevent erosion caused by rainstorms. Appropriate drainage like intercepting channels should be provided where necessary. 							
	 Measures should be taken to minimize the ingress of rainwater into trenches. If excavation of trenches in wet seasons is necessary, they should be dug and backfilled in short sections. Rainwater 							

		Location of the	Implementation	lmpl	ementa	tion Sta	age ⁽¹⁾	Relevant
EIA Ref.	Recommeded Mitigation Measures	Measures	Agent	Des	С	0	Dec	Legislation and Guidelines
	 pumped out from trenches or foundation excavations should be discharged into storm drains via silt removal facilities. Construction materials (e.g. aggregates, sand and fill material) on sites should be covered with tarpaulin or similar fabric during rainstorms. Manholes (including newly constructed ones) should always be adequately covered and temporarily sealed so as to prevent silt, construction materials or debris from getting into the drainage system, and to prevent storm run-off from getting into foul sewers. Discharge of surface run-off into foul sewers must always be prevented in order not to unduly overload the foul sewerage system. Good site practices should be adopted to remove rubbish and litter from construction sites so as to prevent the rubbish and litter from spreading from the site area. It is recommended to clean the 							
	construction sites on a regular basis. Site Effluent There is a need to apply to EPD for a discharge licence for							
	discharge of effluent from the construction site under the WPCO. The discharge quality must meet the requirements specified in the discharge licence. All the runoff and wastewater generated from the works areas should be treated so that it satisfies all the standards listed in the TM-DSS. The beneficial uses of the treated effluent for other on-site activities such as dust suppression, wheel washing and general cleaning etc., can minimise water consumption and reduce the effluent discharge volume. If monitoring of the treated effluent quality from the works areas is required during the construction phase of the Project, the monitoring should be carried out in accordance with the relevant WPCO licence which is under the ambit of regional office (RO) of EPD.							
6.9.14 - 6.9.16	Accidental Spillage and Potential Contamination of Surface Water and Groundwater Contractor must register as a chemical waste producer if chemical	All works areas	CEDD/Contractor		✓			Waste Disposal Ordinance
	wastes would be produced from the construction activities. The Waste Disposal Ordinance (Cap 354) and its subsidiary regulations							Waste Disposal (Chemical Waste)

		Location of the	Implementation	lmpl	ementa	tion Sta	ige ⁽¹⁾	Relevant
EIA Ref.	Recommeded Mitigation Measures	Measures	Agent	Des	С	0	Dec	Legislation and Guidelines
	in particular the Waste Disposal (Chemical Waste) (General) Regulation, should be observed and complied with for control of chemical wastes.							(General) Regulation
	 Any service shop and maintenance facilities should be located on hard standings within a bunded area, and sumps and oil interceptors should be provided. Maintenance of vehicles and equipment involving activities with potential for leakage and spillage should only be undertaken within the areas appropriately equipped to control these discharges. 							The Code of Practice on the Packaging, Labelling and Storage of Chemical Wastes
	 Disposal of chemical wastes should be carried out in compliance with the Waste Disposal Ordinance. The Code of Practice on the Packaging, Labelling and Storage of Chemical Wastes published under the Waste Disposal Ordinance details the requirements to deal with chemical wastes. General requirements are given as follows: 							
	 Suitable containers should be used to hold the chemical wastes to avoid leakage or spillage during storage, handling and transport; 							
	 Chemical waste containers should be suitably labelled, to notify and warn the personnel who are handling the wastes, to avoid accidents; and 							
	 Storage area should be selected at a safe location on site and adequate space should be allocated to the storage area. 							
6.9.17 -	Sewage Effluent from Construction Workforce	All works areas	CEDD/Contractor		✓			Water Pollution
6.9.18	 The construction workforce on site will generate sewage. It is recommended to provide sufficient chemical toilets in the works areas. A licensed waste collector should be deployed to clean the chemical toilets on a regular basis. 							Control Ordinance
	 Notices should be posted at conspicuous locations to remind the workers not to discharge any sewage or wastewater into the surrounding environment. Regular environmental audit of the construction site will provide an effective control of any malpractices and can encourage continual improvement of environmental performance on site. It is anticipated that sewage generation during the construction phase of the project would not cause water 							

		Location of the	Implementation	Impl	ementa	tion Sta	age ⁽¹⁾	Relevant
EIA Ref.	Recommeded Mitigation Measures	Measures	Agent	Des	С	0	Dec	Legislation and Guidelines
	pollution problem after undertaking all required measures.							
6.9.19	Construction Works in Close Proximity of Inland Waters The practices outlined in ETWB TC (Works) No. 5/2005 "Protection of natural streams/rivers from adverse impacts arising from construction works" should also be adopted where applicable to minimize the water quality impacts upon any natural streams or surface water systems. Relevant mitigation measures from the ETWB TC (Works) No. 5/2005 are listed below:	All works areas	CEDD/Contractor		√			Water Pollution Control Ordinance
	 Construction works close to the inland waters should be carried out in dry season as far as practicable where the flow in the surface channel or stream is low. 							
	The use of less or smaller construction plants may be specified in areas close to the water courses to reduce the disturbance to the surface water.							
	 Temporary storage of materials (e.g. equipment, chemicals and fuel) and temporary stockpile of construction materials should be located well away from any water courses during carrying out of the construction works. 							
	 Stockpiling of construction materials and dusty materials should be covered and located away from any water courses. 							
	 Construction debris and spoil should be covered up and/or disposed of as soon as possible to avoid being washed into the nearby water receivers. 							
	 Proper shoring may need to be erected in order to prevent soil or mud from slipping into the watercourses. 							
Water Qua	lity Impact (Operational Phase)							
6.9.20 - 6.9.23	Best Management Practices (BMPs) to reduce storm water and non-point source pollution have been proposed for the RIW as follows:	All works areas	CEDD/HyD	✓		✓		Water Pollution Control Ordinance
	Design Measures							
	Exposed surface shall be avoided within the RIW sites to minimize soil erosion. The development site shall be either hard paved or							

		Location of the	Implementation	lmpl	ementa	tion St	age ⁽¹⁾	Relevant
EIA Ref.	Recommeded Mitigation Measures	Measures	Agent	Des	С	0	Dec	Legislation and Guidelines
	covered by landscaping area where appropriate.							
	 The streams and channelized nullahs near the RIW sites will be retained to maintain the original flow path. The drainage system will be designed to avoid flooding. 							
	Green areas / tree / shrub planting etc. will be introduced along roadside amenity strips and central dividers as far as possible, which can help to reduce soil erosion.							
	Evergreen trees species, which in general generate relatively smaller amount of fallen leaves, should be selected where possible.							
	Devices/ Facilities to Control Pollution							
	 Screening facilities such as standard gully grating and trash grille, with spacing which is capable of screening off large substances such as fallen leaves and rubbish should be provided at the inlet of drainage system. 							
	 Road gullies with standard design and silt traps and oil interceptors should be incorporated during the detailed design to remove particles present in stormwater runoff, where appropriate. 							
	Administrative Measures							
	 Good management measures such as regular cleaning and sweeping of road surface/ open areas are suggested. The road surface/ open area cleaning should also be carried out prior to occurrence rainstorm. 							
	 Manholes, as well as stormwater gullies, ditches provided at the Project sites should be regularly inspected and cleaned (e.g. monthly). Additional inspection and cleansing should be carried out before forecast heavy rainfall. 							
Waste Mana	agement Implication (Construction Phase)							
7.6.1 – 7.6.3	Good Site Practices	All works areas	CEDD/Contractor		✓			Waste Disposal Ordinance
	 Appropriate waste handling, transportation and disposal methods for all waste arising generated during the construction works for the Project should be implemented to ensure that construction wastes do not enter the nearby streams or drainage channel. 							DEVB TCW No. 6/2010, ETWB
	It is anticipated that adverse impacts would not arise on the							TCW No. 19/2005

EIA Dof		Location of the	e implementation . Le		Implementation Stage ⁽¹⁾			Relevant
EIA Ref.	Recommeded Mitigation Measures	Measures		Des	С	0	Dec	Legislation and Guidelines
	construction site, provided that good site practices are strictly followed. Recommendations for good site practices during the construction activities include:							
	 Nomination of approved personnel, such as a site manager, to be responsible for good site practices, and making arrangements for collection of all wastes generated at the site and effective disposal to an appropriate facility. 							
	 Training of site personnel in proper waste management and chemical waste handling procedures. 							
	 Provision of sufficient waste reception/ disposal points, of a suitable vermin-proof design that minimises windblown litter. 							
	 Arrangement for regular collection of waste for transport off- site and final disposal. 							
	 Appropriate measures to minimise windblown litter and dust during transportation of waste by either covering trucks or by transporting wastes in enclosed containers. 							
	 Regular cleaning and maintenance programme for drainage systems, sumps and oil interceptors. 							
	 A recording system for the amount of wastes generated, recycled and disposed (including the disposal sites) should be proposed. 							
	 A Waste Management Plan should be prepared and should be submitted to the Engineer for approval. One may make reference to ETWB TCW No. 19/2005 for details. 							
	 In order to monitor the disposal of C&D materials at landfills and public filling areas, as appropriate, and to control fly tipping, a trip- ticket system should be included as one of the contractual requirements to be implemented by an Environmental Team undertaking the Environmental Monitoring and Audit work. One may take reference to DEVB TCW No.6/2010 for details. 							
7.6.4 – 7.6.5	Waste Reduction Measures Good management and control of construction site activities/	All works areas	CEDD/Contractor	✓	✓			Waste Disposal Ordinance

		Location of the	Implementation	lmpl	ementa	tion Sta	age ⁽¹⁾	Relevant
EIA Ref.	Recommeded Mitigation Measures	Measures	Agent	Des	С	0	Dec	Legislation and Guidelines
	processes can minimise the generation of waste. Waste reduction is best achieved at the planning and design stage, as well as by ensuring the implementation of good site practices. Recommendations to achieve waste reduction include:							ETWB TCW No. 19/2005
	 Segregate and store different types of construction related waste in different containers, skips or stockpiles to enhance reuse or recycling of materials and their proper disposal. 							
	 Provide separate labelled bins to segregate recyclable waste such as aluminium cans from other general refuse generated by the work force, and to encourage collection by individual collectors. 							
	 Any unused chemicals or those with remaining functional capacity shall be recycled. 							
	 Maximising the use of reusable steel formwork to reduce the amount of C&D materials. 							
	 Prior to disposal of C&D waste, it is recommended that wood, steel and other metals shall be separated for re-use and / or recycling to minimise the quantity of waste to be disposed of to landfill. 							
	 Adopt proper storage and site practices to minimise the potential for damage to, or contamination of, construction materials. 							
	 Plan the delivery and stock of construction materials carefully to minimise the amount of waste generated. 							
	 Minimize over ordering of concrete, mortars and cement grout by doing careful check before ordering. 							
	In addition to the above measures, other specific mitigation measures are recommended below to minimise environmental impacts during handling, transportation and disposal of wastes.							
7.6.6 – 7.6.8	Construction and Demolition Materials The CSD materials generated from site clearance, demolition of	All works areas	CEDD/Contractor		✓			Waste Disposal Ordinance
	The C&D materials generated from site clearance, demolition of existing roads, slope excavation works, and construction of new							Waste Disposal

		Location of the	Implementation	lmpl	ementa	tion Sta	ige ⁽¹⁾	Relevant
EIA Ref.	Recommeded Mitigation Measures	Measures	Agent	Des	С	0	Dec	Legislation and Guidelines
	roads, retaining wall and piling works should be sorted on-site into inert C&D materials (that is, public fill) and C&D waste. To minimise the impact resulting from collection and transportation of C&D							(Chemical Waste) (General) Regulation
	materials as far as practicable. C&D waste, such as wood, plastic, steel and other metals should be reused or recycled and, as a last resort, disposed to landfill. A suitable area should be designated within the site for temporary stockpiling of C&D materials and to facilitate the sorting process. Within the stockpile areas, the following measures should be taken to control potential environmental impacts or nuisance:							Public Health and Municipal Services Ordinance (Cap. 132) - Public Cleansing and Prevention of
	 Waste such as soil should be handled and stored well to ensure secure containment; 							Nuisances Regulation
	- Covering material during heavy rainfall;							Land
	 Stockpiling area should be provided with covers and water spraying system to prevent materials from wind-blown or being washed away; 							(Miscellaneous Provisions) Ordinance
	- Locating stockpiles to minimise potential visual impacts; and							Code of Practice on the Packaging,
	- Minimising land intake of stockpile areas as far as possible.							Labelling and
	General Refuse							Storage of Chemical Wastes
	 General refuse should be stored in enclosed bins or compaction units separate from C&D materials. A reputable waste collector should be employed by the contractor to remove general refuse from the site, separately from C&D materials. An enclosed and covered area is preferred to reduce the occurrence of 'wind blown' light material. 							Packaging, Labelling and Storage of Chemical Wastes
	<u>Chemical Wastes</u>							
	• If chemical wastes were to be produced at the construction site, the Contractor would be required to register with the EPD as a Chemical Waste Producer, and to follow the guidelines stated in the Code of Practice on the Packaging, Labelling and Storage of Chemical Wastes. Good quality containers compatible with the chemical wastes should be used, and incompatible chemicals should be stored separately. Appropriate labels should be securely attached on each chemical waste container indicating the							

		Location of the	Implementation	Impl	ementa	tion Sta	age ⁽¹⁾	Relevant
EIA Ref.	Recommeded Mitigation Measures	Measures	Agent	Des	C	0	Dec	Legislation and Guidelines
	corresponding chemical characteristics of the waste such as explosive, flammable, oxidizing, irritant, toxic, harmful, corrosive, etc. The Contractor shall use a licensed collector to transport the chemical wastes. The licensed collector shall deliver the waste to the Chemical Waste Treatment Centre at Tsing Yi, or other licensed facility, in accordance with the Waste Disposal (Chemical Waste) (General) Regulation.							
Waste Man	nagement Implication (Operational Phase)							
N/A	N/A	N/A	N/A					
Land Conta	amination (Construction Phase)							
N/A	N/A	N/A	N/A					
Land Conta	amination (Operational Phase)		•					
N/A	N/A	N/A	N/A					
Ecological	Impact (Terrestrial) (Construction Phase)		•					
9.13.2- 9.13.5	Measures to Avoid/ Minimize Impacts to Flora Species of Conservation Importance Within the Project Site boundary, two flora species of conservation importance (Incense Tree and Luofushan Joint-fir) would be subject to direct impacts. A detailed vegetation survey should be conducted by a qualified ecologist / botanist within the Project Site boundary.	All works areas	CEDD/Contractor		√			EIAO-TM
	• A Transplantation Proposal should be prepared by a qualified ecologist / botanist with detailed findings of the vegetation survey (i.e. number and locations of the affected individuals, assessment of the suitability and / or practicality of the transplantation) and locations of receptor site(s), transplantation methodology, implementation programme of transplantation, post-transplantation monitoring and maintenance programme. The proposal should be submitted to and approved by AFCD prior to commencement of any works (including ground investigation. The approved transplantation works should be supervised by a qualified botanist / horticulturist / Certified Arborist with relevant experience in transplantation, a 3-year monitoring and maintenance programme							

		Location of the	Implementation	lmpl	ementa	tion Sta	age ⁽¹⁾	Relevant
EIA Ref.	Recommeded Mitigation Measures	Measures	Agent	Des	С	0	Dec	Legislation and Guidelines
	of the transplanted species should be conducted to ensure the establishment of the transplanted trees. • Hoarding or fencing should be erected around the works areas during the construction phase to restrict access, to adjacent habitats supporting flora species of conservation importance, by site workers and to reduce human disturbance.							
9.13.6- 9.13.8	Measures to Avoid/ Minimize Habitat Loss to Woodland and Plantation Habitat loss could be avoided in the first instance by retaining existing vegetation wherever possible, particularly mature and semi-mature trees present within the works areas. Any trees retained should be adequately protected during construction phase to promote their health and longevity. Areas which would be temporarily affected by construction activities (i.e. slope works) should be reinstated after completing the construction works. Hoarding or fencing should be erected around the works areas during construction phase to restrict access to natural habitats adjacent to works areas by site workers.	All works areas	CEDD/Contractor	*	·			EIAO-TM
9.13.9- 9.13.12	 Measures to Minimise Disturbance from Construction Activities Construction dust should be suppressed to avoid and minimize the dust covering leaves of plants that would affect their photosynthesis, and thus their health and growth: Regular spraying of haul roads. Proper storage of construction materials. Covering trucks or transporting wastes in enclosed containers to minimize windblown litter and dust during transportation of waste. Noise impact during construction phase should be avoided and minimized to reduce the disturbance to the habitats adjacent to the works areas: Machines and plant (e.g. trucks) that may be in intermittent use should be shut down between work periods or should be throttled down to a minimum. Machines and plants known to emit strong directional noise 	All works areas	CEDD/Contractor		✓			EIAO-TM

		Location of the	Implementation	Des C O Dec G	Relevant			
EIA Ref.	Recommeded Mitigation Measures	Measures	Agent	Des	С	0	Dec	Legislation and Guidelines
	should, wherever possible, be orientated so that the noise is directed away from the nearby habitats.							
	 Material stockpiles and other structures should be effectively utilized, wherever practicable, in screening noise from on-site construction activities. 							
	 Using Quiet Mechanical Plant (QMP) to limit noise emissions at source. 							
	 QMP and other machines and plants (e.g. air compressors, concrete pumps) should be covered by noise enclosure to further reduce noise impact. 							
	Through night-time lighting control during construction phase, glare disturbance to wildlife would be controlled.							
9.13.13	Measures to Minimise Pollution to Watercourses	All works areas	CEDD/Contractor		√			EIAO-TM
	Good site practices should be adopted to avoid any pollution from entering the watercourses. Practices to minimize surface runoff and to reduce suspended solid levels should be undertaken.							
	 Drainage arrangements should include sediment traps to collect and control construction run-off. 							
	 All works and storage area should be restricted to the site boundary. 							
	 General refuse and construction wastes should be collected and disposed of in a timely and appropriate manner. 							
	 Regular check of the construction boundary to avoid unmitigated impacts imposed on nearby watercourse. 							
Ecological	I Impact (Terrestrial) (Operational Phase)		1			l	I	l
9.13.14	Measures to Minimize Impacts from Noise Barriers	All works areas	CEDD/Contractor			✓		EIAO-TM
	 During the operational phase, the road networks and associated noise barriers may result in bird collision and mortality. Mitigation measures such as use of tinted materials and superimposing dark patterns or strips on the barrier, as per EPD / Highways Department requirements would be employed to minimise incidents 							

		Location of the Measures	Implementation	lmp	lementa	Relevant			
EIA Ref.	Recommeded Mitigation Measures		Agent	Des	С	0	Dec	Legislation and Guidelines	
	of mortality from collision.								
Landscape	e and Visual (Construction Phase)								
10.10.4 (Table 10.9)	All existing trees to be retained shall be carefully protected during construction.	All works areas	CEDD/Contractor	*	✓			DEVB TC (W) No.10/2013	
10.10.4	Tree Transplantation	All works areas	CEDD/Contractor	✓	✓			ETWB TCW No.	
(Table 10.9)	Detailed transplanting proposal will be submitted to relevant government departments for approval in accordance with ETWB TCW No. 29/2004,							29/2004 DEVB TC (W) No.7/2015	
	DEVB TC (W) No.7/2015 and "Guidelines on Tree Transplanting", GLTMS of DEVB.							Guidelines on Tree Transplanting, GLTMS of DEVB	
10.10.4	Erection of decorative screen hoarding for reducing visual impacts	All works areas	CEDD/Contractor		✓			EIAO-TM	
(Table 10.9)									
10.10.4	Measures to avoid / minimize impacts to flora species of conservation	All works areas	CEDD/Contractor	✓	✓			EIAO-TM	
(Table 10.9)	importance.								
Landscape	e and Visual (Operational Phase)								
10.10.4 (Table	Compensatory tree planting for loss of existing trees (Compensation for loss of road side amenity)	All works areas	Design and Construction Stage - CEDD	√	✓	✓		DEVB TC (W) No.7/2015	
10.10)			Operational Stage – HyD/LCSD					GEO publication No. 1/2011	
10.10.4 (Table	Compensatory woodland planting	All works areas	Design and Construction Stage -	✓	✓	~		DEVB TC (W) No.7/2015	
10.10)			CEDD Operational Stage – HyD/ArchSD					GEO publication No. 1/2011	

	Recommeded Mitigation Measures	Location of the Measures	Implementation	lmp	lementa	Relevant		
EIA Ref.			Agent	Des	С	0	Dec	Legislation and Guidelines
10.10.4 (Table 10.10)	Compensatory shrub mix planting	All works areas	Design and Construction Stage - CEDD Operational Stage – HyD	✓	√	✓		DEVB TC (W) No.7/2015 GEO publication No. 1/2011
10.10.4 (Table 10.10)	Hydro-seeding planting with shrub seed mix	All works areas	Design and Construction Stage - CEDD Operational Stage – HyD	✓	✓	✓		DEVB TC (W) No.7/2015 GEO publication No. 1/2011
10.10.4 (Table 10.10)	Tall buffer advance screen tree / shrub / climber planting	All works areas	Design and Construction Stage - CEDD Operational Stage – HyD	✓	√	✓		DEVB TC (W) No.7/2015 GEO publication No. 1/2011
10.10.4 (Table 10.10)	Planting of road verges, central divider and around structures	All works areas	Design and Construction Stage - CEDD Operational Stage - HyD, LCSD	✓	✓	✓		ETWB(W) No. 2/2004 Subject to ACABAS approval
10.10.4 (Table 10.10)	Reinstate modified watercourse	All works areas	Design and Construction Stage - CEDD Operational Stage - DSD	✓	✓	√		EIAO-TM
10.10.4 (Table 10.10)	Provision of visually pleasing aesthetic treatment on noise barriers (with climbers provided if space available) and enclosures	All works areas	Design and Construction Stage - CEDD Operational Stage - HyD	✓	✓	√		ETWB(W) No. 2/2004 Subject to ACABAS approval
10.10.4 (Table 10.10)	Hard Landscape Treatment Carriageway, Structures and Roadside Furniture (for example, pleasing aesthetic finishing of retaining wall)	All works areas	Design and Construction Stage - CEDD	√	√	√		ETWB(W) No. 10/2005 Subject to

	Locatio	Location of the	Implementation	Imp	lementa	ation Sta	age ⁽¹⁾	Relevant Legislation and Guidelines
EIA Ref.	Recommeded Mitigation Measures	Measures	Agent	Des	С	0	Dec	
			Operational Stage – HyD/LCSD/ArchSD					ACABAS approval
10.10.4 (Table 10.10)	Planting of toe planters for slope enhancement	All works areas	Design and Construction Stage - CEDD Operational Stage - LCSD	✓	✓	√		EIAO-TM GEO publication No. 1/2011
10.10.4 (Table 10.10)	Planting of berm planters/ planting strips for slope enhancement	All works areas	Design and Construction Stage - CEDD Operational Stage – HyD	✓	✓	√		EIAO-TM GEO publication No. 1/2011
Landfill Ga	s Hazard (Construction Phase)							
11.9.2 - 11.9.4	 Contractors shall note the possible presence of landfill gas in the ground (even if it is unlikely) and shall take this into account in the design, construction of the proposed works. A Safety Officer or an appropriately qualified person, trained in the use of gas detection equipment, landfill gas related hazards and the appropriate actions to take in the event of adverse circumstances, shall be present on site throughout the works, in particular, when works are undertaken below ground. The contractor shall take cognizance of the presence of surface water and leachate management system and landfill gas management systems near the proposed works area. The contractor shall take all reasonable care to avoid any damage, loss, injury, interruption or impairment of the integrity of the landfill facilities within the works limits, storage area and across road area. The contractor shall also liaise and seek EPD and their landfill contractor – Hong Kong Landfill Restoration Group Limited (HKLRG) agreement on site arrangement before carrying out the proposed work. 	Works areas within landfill consultation zones	CEDD/Contractor		•	*		EPD's Landfill Gas Hazard Assessment Guidance Note
11.9.5 - 11.9.11	Safety Measures The contractor shall be aware of, and inform all workers accordingly, that methane and carbon dioxide is always likely to be	Works areas within landfill consultation zones	CEDD/Contractor		√			EPD's Landfill Gas Hazard Assessment

		Location of the	Implementation	Impl	ementa	tion Sta	age ⁽¹⁾	Relevant
EIA Ref.	Recommeded Mitigation Measures	Measures	Agent	Des	С	0	Dec	Legislation and Guidelines
	 Present in the soil voids. All personnel working on site and all visitors to the site be informed of the nearby landfill site and the possibility of landfill gas in the vicinity of the proposed works area. Safety warning notices shall be posted. No worker shall be allowed to work alone at any time inside the trenches or joint bays or near to any excavation. At least one other worker shall be available to assist in a rescue in an emergency case. Smoking and naked flames shall be strictly prohibited within the site or confined space if any. 'No Smoking' and 'No Naked Flame' notices shall be posted prominently at the site entrance and other conspicuous locations. All electrical equipment, such as motors and extension cords, shall be intrinsically safe. Adequate safely equipment shall be available at all times. This includes but is not limited to fire extinguishing equipment, breathing apparatus and personal protective equipment. In the event of working inside a confined space is required, sufficient approved resuscitation equipment, breathing apparatus and safety torches shall be available. Persons involved in or supervising such work shall be trained and practiced for the use of such equipment. A permit-to-work system for entry into confined space shall be established by an approved qualified person and consistently enforced. All relevant Ordinances, Legislations, Guidelines and Codes of Practice pertaining to work in confined space must be strictly adhered to. 							Guidance Note Labour Department's Code of Practice for Safety and Health at Work in Confined Space
11.9.12- 11.9.16	Monitoring The works area shall be monitored periodically during construction for the presence of methane, carbon dioxide and oxygen using gas detection equipment. The gas detection equipment shall be an intrinsically safe portable instrument, appropriately calibrated and capable of measuring the following gases in the ranges indicated below: — Methane 0 – 100% LEL and 0 – 100% v/v;	Works areas within landfill consultation zones	CEDD/Contractor		*			EPD's Landfill Gas Hazard Assessment Guidance Note

EIA Ref.	Recommeded Mitigation Measures	Location of the	Implementation	Implementation Stage ⁽¹⁾			age ⁽¹⁾	Relevant
		Measures	Agent	Des	С	0	Dec	Legislation and Guidelines
	− Carbon dioxide 0 − 100%; and							
	− Oxygen 0 − 21%.							
	During construction, monitoring of excavations shall be undertaken as follows:							
	For excavation deeper than 1 m, measurements shall be made:							
	 At the ground surface before excavation commences; 							
	 Immediately before any worker enters an excavation; 							
	 At the beginning of each working day for the entire period the excavation remains open; and 							
	 Periodically through the working day whilst workers are in the excavation. 							
	For excavation between 300 mm and 1 m deep, measurements shall be made:							
	 Directly after the excavation has been completed; and 							
	 Periodically whilst the excavation remains open. 							
	For excavation less than 300 mm, monitoring may be omitted at the discretion of the Safety Officer or other appropriate qualified person.							
	The monitoring frequency and area to be monitored shall be set down prior to commencement of ground works either by the Safety Officer or by an appropriately qualified person.							
	 Monitoring should be undertaken by the Safety Officer or by an appropriately qualified person. The monitoring results shall be recorded and kept on site and shall be readily available at all times for inspection by the relevant authority. 							
	 Depending upon the results of measurements, actions will vary. Actions shall be set down by the Safety Officer or other appropriately qualified person prior to commencement of occupancy of the proposed works area. 							

			Location of the	Implementation	Impl	ementa	tion Sta	age ⁽¹⁾	Relevant Legislation and Guidelines					
EIA Ref.		Recommeded Mitigation Measures	Measures	Agent	Des	С	0	Dec						
11.10.2 – 11.10.3	•	The presence of landfill gas should be assumed at all times by maintenance workers.	Works areas within landfill consultation	Maintenance contractor/Utility			✓		EPD's Landfill Gas Hazard					
	•	All maintenance workers inspecting any manhole should be fully trained in the issue of landfill gas hazard.	zones	companies					Assessment Guidance Note					
	•	Any manhole which is large enough to permit to access to personnel should be subject to safe entry procedures.							Labour Department's					
	•	Working in confined spaces is controlled by the Factories and Industrial Undertakings (Confined Spaces) Regulations of the Factories and Industrial Undertakings Ordinance. Following the Code of Practice on Safety and Health at Work in Confined Spaces (Labour Department, Hong Kong) maintains compliance with the above regulations.							Code of Practice for Safety and Health at Work in Confined Space					
	•	A strictly regulated "work permit procedure" should be implemented and the relevant safety procedures must be rigidly followed.	d											
	•	Adequate communication with maintenance staff should be maintained with respect to landfill gas hazard.												
	•	Utility companies should undertake a landfill gas surveillance exercise at the utility manholes/inspection chambers.												
	•	Undertaken using an intrinsically safe portable instrument, appropriately calibrated and capable of measuring the following gases in the ranges indicated:												
		 Methane 0 − 100% LEL and 0 − 100% v/v; 												
		− Carbon dioxide 0 − 100%; and												
		− Oxygen 0 − 21%.												
	•	Undertaken for the duration of the site occupancy, or until such time that EPD agrees that surveillance is no longer required.												
	•	Depending on the results of the measurements, actions required will vary and should be set down by appropriately qualified person.												

Note:

⁽¹⁾ Des = Design; C = Construction; O = Operation; Dec = Decommissioning

Appendix 4.1

Action and Limit Level

Action and Limit Level

Action and Limit Level for Noise Monitoring

		Limit Level (dB(A))					
Monitoring Station	Action Level	0700-1900 hrs on normal weekdays	normal 0700-2300 hrs on holidays (including Sundays); and 1900-2300 hrs on all days ²				
NMC01		65 / 70 ¹					
NMC02	When one	75					
NMC03	documented complaint is	75	60 / 65 / 70 ³	45 / 50 / 55 ³			
NMC04	received	75					
NMC05		75					

Remark 1: Limit level of NMC01 - Kei Shun Special School reduce to 65 dB (A) during examination periods if any.

Remark 2: Construction noise during restricted hours is under the control of Noise Control Ordinance Limit Level to be selected based on Area Sensitivity Rating.

Remark 3: Limit Level for restricted hour monitoring shall act as reference level only. Investigation would be conducted on CNP compliance if exceedance recorded during restricted hour noise monitoring period.

Baseline Level for Noise Monitoring (For reference and calculation of Construction Noise Levels (CNLs))

		Baseline Level (dB(A))					
Monitoring Station	Action Level	0700-1900 hrs on normal weekdays	0700-2300 hrs on holidays (including Sundays); and 1900- 2300 hrs on all days	2300-0700 hrs of all days			
NMC01		69.3	69.0	66.6			
NMC02	When one	72.0	66.3	68.6			
NMC03	documented complaint is	78.2	77.9	73.8			
NMC04	received	66.6	64.0	62.1			
NMC05		61.8	59.8	57.9			

All the Construction Noise Levels (CNLs) reported in this report were adjusted with the corresponding baseline level (i.e. Measured Leq - Baseline Leq = CNL), in order to facilitate the interpretation of the noise exceedance.



Action and Limit Level for Air Quality Monitoring

Monitoring Locations	1-hour TSP Level inµg/m3				
	Action Level	Limit Level			
NCWBR_AMS-1	284.4	500.0			
NCWBR_AMS-2	282.4	500.0			
NCWBR_AMS-3	287.9	500.0			
NCWBR_AMS-4	281.6	500.0			
NCWBR_AMS-5	270.0	500.0			
LTR_AMS-1	272.1	500.0			
LTR_AMS-2	281.1	500.0			
LTR_AMS-3	285.1	500.0			

Action and Limit Level for Water Monitoring

Monitoring Station	Surface pH		Surface DO (mg/L)		Surface Turbidity (NTU)		Surface SS (mg/L)	
	Action	Limit	Action	Limit	Action	Limit	Action	Limit
	Level	Level	Level	Level	Level	Level	Level	Level
E	-	-	-	-	-	-	-	-
	Beyond	Beyond						
F	the range	the range	5.8	5.5	24.4	32.7	17.0	23.8
	of 6.6-8.4	of 6.5-8.5						
Н	-	-	-	-	-	-	-	-
	Beyond	Beyond						
I	the range	the range	5.5	5.4	206.9	214.2	172.8	201.4
	of 6.6-8.4	of 6.5-8.5						

*Remarks:

The value of 1.0mg/L was taken as the value for measurement with suspended solid level of <1.0mg/L for Action and Limit level calculation.

It is recommended that upstream monitoring station (monitoring station E and H) would be taken as control reference for exceedance investigation only. Action and limit level would not be establish using the baseline data.



Appendix 4.2

Copies of Calibration Certificates



綜 合 試 驗 有 限 公 司 SOILS & MATERIALS ENGINEERING CO., LTD.

港黄竹坑道37號利達中心12樓 12/F., Leader Centre, 37 Wong Chuk Hang Road, Aberdeen, Hong Kong. E-mail: smec@cigismec.com Website: www.cigismec.com

Tel: (852) 2873 6860 Fax: (852) 2555 7533



CERTIFICATE OF CALIBRATION

Certificate No.:

20CA0214 01-02

Page

2

Item tested

Description: Manufacturer: Sound Level Meter (Type 1)

Microphone Nti Andio

Preamp Nti Andio

Type/Model No.:

XL₂

MC230A A14232

MA220 6830

Serial/Equipment No.: Adaptors used:

A2A-15269-EO

Item submitted by

Customer Name:

Lam Environmental Services Limited.

Address of Customer:

Request No.: Date of receipt:

14-Feb-2020

Date of test:

17-Feb-2020

Reference equipment used in the calibration

Description:

Multi function sound calibrator

Model:

Serial No.

Expiry Date:

Traceable to:

Signal generator

B&K 4226 DS 360

2288444 33873

23-Aug-2020 10-May-2020 CIGISMEC CEPREI

Ambient conditions

Temperature:

21 ± 1 °C 55 ± 10 %

Relative humidity: Air pressure:

1000 ± 5 hPa

Test specifications

1, The Sound Level Meter has been calibrated in accordance with the requirements as specified in BS 7580: Part 1: 1997 and the lab calibration procedure SMTP004-CA-152.

The electrical tests were performed using an electrical signal substituted for the microphone which was removed and 2, replaced by an equivalent capacitance within a tolerance of ±20%.

The acoustic calibration was performed using an B&K 4226 sound calibrator and corrections was applied for the difference 3, between the free-field and pressure responsess of the Sound Level Meter.

Test results

This is to certify that the Sound Level Meter conforms to BS 7580: Part 1: 1997 for the conditions under which the test was performed.

Details of the performed measurements are presented on page 2 of this certificate.

Feng Junqi

Actual Measurement data are documented on worksheets.

Approved Signatory:

Date:

18-Feb-2020

Company Chop:

The results reported in this certificate refer to the condition of the instrument on the date of calibration and carry no implication regarding the long-term stability of the instrument.

© Soils & Materials Engineering Co., Ltd

Form No.CARP152-1/Issue 1/Rev.C/01/02/2007



綜合試驗有限公司 SOILS&MATERIALS ENGINEERING CO., LTD.

香港黄竹坑道37號利達中心12樓 12/F., Leader Centre, 37 Wong Chuk Hang Road, Aberdeen, Hong Kong. E-mail: smec@cigismec.com Website: www.cigismec.com

Tel: (852) 2873 6860 Fax: (852) 2555 7533



CERTIFICATE OF CALIBRATION

(Continuation Page)

Certificate No.:

20CA0214 01-02

Page

of

2

1, Electrical Tests

The electrical tests were performed using an equivalent capacitance substituted for the microphone. The results are given in below with test status and the estimated uncertainties. The "Pass" means the result of the test is inside the tolerances stated in the test specifications. The "-" means the result of test is outside these tolerances.

Test:	Subtest:	Status:	Expanded Uncertanity (dB)	Coverage Factor
Self-generated noise	A	Pass	0.3	
J	С	Pass	0.8	2.1
	Lin	Pass	1.6	2.2
Linearity range for Leq	At reference range, Step 5 dB at 4 kHz	Pass	0.3	
,	Reference SPL on all other ranges	Pass	0.3	
	2 dB below upper limit of each range	Pass	0.3	
	2 dB above lower limit of each range	Pass	0.3	
Linearity range for SPL	At reference range, Step 5 dB at 4 kHz	Pass	0.3	
Frequency weightings	Α	Pass	0.3	
	С	Pass	0.3	
	Lin	Pass	0.3	
Time weightings	Single Burst Fast	Pass	0.3	
	Single Burst Slow	Pass	0.3	
Peak response	Single 100µs rectangular pulse	Pass	0.3	
R.M.S. accuracy	Crest factor of 3	Pass	0.3	
Time weighting I	Single burst 5 ms at 2000 Hz	Pass	0.3	
	Repeated at frequency of 100 Hz	Pass	0.3	
Time averaging	1 ms burst duty factor 1/103 at 4kHz	Pass	0.3	
	1 ms burst duty factor 1/10 ⁴ at 4kHz	Pass	0.3	
Pulse range	Single burst 10 ms at 4 kHz	Pass	0.4	
Sound exposure level	Single burst 10 ms at 4 kHz	Pass	0.4	
Overload indication	SPL	Pass	0.3	
	Leq	Pass	0.4	

2, Acoustic tests

The complete sound level meter was calibrated on the reference range using a B&K 4226 acoustic calibrator with 1000Hz and SPL 94 dB. The sensitivity of the sound level meter was adjusted. The test result at 125 Hz and 8000 Hz are given in below with test status and the estimated uncertainties.

Test:	Subtest	Status	Expanded Uncertanity (dB)	Coverage Factor
Acoustic response	Weighting A at 125 Hz	Pass	0.3	
	Weighting A at 8000 Hz	Pass	0.5	

3, Response to associated sound calibrator

N/A

The expanded uncertainties have been calculated in accordance with the ISO Publication "Guide to the expression of uncertainty in measurement", and gives an interval estimated to have a level of confidence of 95%. A coverage factor of 2 is assumed unless explicitly stated.

Calibrated by:

Date:

Fung Chi Yip 17-Feb-2020

End

Checked by:

Date:

Shek Kwong Tat 18-Feb-2020

The standard(s) and equipment used in the calibration are traceable to national or international recognised standards and are calibrated on a schedule to maintain the required accuracy level.

© Soils & Materials Engineering Co., Ltd.

Form No.CARP152-2/Issue 1/Rev.C/01/02/2007



綜合試驗有限公司 SOILS&MATERIALSENGINEERINGCO.,LTD.

香港 黄 竹 坑 道 3 7 號 利 達 中 心 1 2 樓 12/F., Leader Centre, 37 Wong Chuk Hang Road, Aberdeen, Hong Kong. E-mail: smec@cigismec.com Website: www.cigismec.com Tel: (852) 2873 6860 Fax: (852) 2555 7533 **SMECLab**

Test Data for Sound Level Meter

Page 1 of 6

Sound level meter type:

XL2

Serial No.

A2A-15269-EO Date

17-Feb-2020

Microphone

type:

MC230A

Serial No.

A14232

Report: 20CA0214 01-02

SELF GENERATED NOISE TEST

The noise test is performed in the most sensitive range of the SLM with the microphone replaced by an equivalent impedance.

Noise level in A weighting

10.5

dB

Noise level in C weighting

14.2

dB

Noise level in Lin

21.4

4 dB

LINEARITY TEST

The linearity is tested relative to the reference sound pressure level using a continuous sinusoidal signal of frequency 4 kHz. The measurement is made on the reference range for indications at 5 dB intervals starting from the 94 dB reference sound pressure level. And until within 5 dB of the upper and lower limits of the reference range, the measurements shall be made at 1 dB intervals.(SLM set to LEQ/SPL)

Reference/Expected level	Actua	al level	Tolerance	Devia	Deviation		
Neierence/Expected level	non-integrated	integrated		non-integrated	integrated		
dB	dB	dB	+/- dB	dB	dB		
94.0	94.0	94.0	0.7	0.0	0.0		
99.0	99.0	99.0	0.7	0.0	0.0		
104.0	104.0	104.0	0.7	0.0	0.0		
109.0	109.0	109.0	0.7	0.0	0.0		
114.0	114.0	114.0	0.7	0.0	0.0		
115.0	115.0	115.0	0.7	0.0	0.0		
116.0	116.0	116.0	0.7	0.0	0.0		
117.0	117.0	117.0	0.7	0.0	0.0		
118.0	118.0	118.0	0.7	0.0	0.0		
119.0	119.0	119.0	0.7	0.0	0.0		
120.0	120.0	120.0	0.7	0.0	0.0		
89.0	89.0	89.0	0.7	0.0	0.0		
84.0	84.0	84.0	0.7	0.0	0.0		
79.0	79.0	79.0	0.7	0.0	0.0		
74.0	74.0	74.0	0.7	0.0	0.0		
69.0	69.0	69.0	0.7	0.0	0.0		
64.0	64.0	64.0	0.7	0.0	0.0		
59.0	59.0	59.0	0.7	0.0	0.0		
54.0	54.0	54.0	0.7	0.0	0.0		
49.0	49.0	49.0	0.7	0.0	0.0		
44.0	44.0	44.0	0.7	0.0	0.0		
39.0	39.0	39.0	0.7	0.0	0.0		
34.0	34.1	34.1	0.7	0.1	0.1		
33.0	33.1	33.1	0.7	0.1	0.1		



綜合試驗有限公司 SOILS&MATERIALSENGINEERINGCO.,LTD.

香港黄竹坑道37號利達中心12樓 12/F., Leader Centre, 37 Wong Chuk Hang Road, Aberdeen, Hong Kong. E-mail: smec@cigismec.com Website: www.cigismec.com Tel: (852) 2873 6860 Fax: (852) 2555 7533 **SMECLab**

Test Data for Sound Level Meter

Page 2 of 6

Sound level meter Microphone	r type: type:	XL2 MC230A		Serial No. Serial No.	A2A-15269-EO A14232	Date 17-Fe	b-2020
						Report: 20CAC	214 01-02
32.0		32.2	32.2	0.7	0.2	0.2	
31.0		31.2	31.2	0.7	0.2	0.2	
30.0		30.3	30.3	0.7	0.3	0.3	

Measurements for an indication of the reference SPL on all other ranges which include it

Other ranges	Expected level	Actual level	Tolerance	Deviation
dB	dB	dB	+/- dB	dB
40-140	94.0	94.0	0.7	0.0
20-120	94.0	94.0	0.7	0.0
0-100	94.0	94.0	0.7	0.0

Measurements on all level ranges for indications 2 dB below the upper limit and 2 dB above the lower limit

Ranges	Reference/Expected level	Actual level	Tolerance	Deviation
dB	dB	dB	+/- dB	dB
40-140	52.0	52.5	0.7	0.5
40-140	138.0	138.0	0.7	0.0
20-120	30.0	30.3	0.7	0.3
20-120	118.0	118.0	0.7	0.0
0.100	30.0	30.0	0.7	0.0
0-100	98.0	98.0	0.7	0.0

FREQUENCY WEIGHTING TEST

The frequency response of the weighting netwoks are tested at octave intervals over the frequency ranges 31.5 Hz to 12500 Hz. The signal level at 1000 Hz is set to give an indication of the reference SPL.

Frequency weighting A:

Frequency	Ref. level	Expected level	Actual level	Tolerar	nce(dB)	Deviation
Hz	dB	dB	dB	+	-	dB
1000.0	94.0	94.0	94.0	0.0	0.0	0.0
31.6	94.0	54.6	54.7	1.5	1.5	0.1
63.1	94.0	67.8	67.7	1.5	1.5	-0.1
125.9	94.0	77.9	77.9	1.0	1.0	0.0
251.2	94.0	85.4	85.4	1.0	1.0	0.0
501.2	94.0	90.8	90.8	1.0	1.0	0.0
1995.0	94.0	95.2	95.2	1.0	1.0	0.0
3981.0	94.0	95.0	95.0	1.0	1.0	0.0
7943.0	94.0	92.9	92.9	1.5	3.0	0.0
12590.0	94.0	89.7	89.6	3.0	6.0	-0.1

Frequency weighting C:

Frequency	Ref. level	Expected level	Actual level	Tolerance(dB)		Deviation
Hz	dB	dB	dB	+	-	dB



綜合試驗有限公司 SOILS&MATERIALSENGINEERINGCO.,LTD.

香港黄竹坑道37號利達中心12樓 12/F., Leader Centre, 37 Wong Chuk Hang Road, Aberdeen, Hong Kong. E-mail: smec@cigismec.com Website: www.cigismec.com Tel: (852) 2873 6860 Fax: (852) 2555 7533

SMECLab

Test Data for Sound Level Meter

Page 3 of 6

Sound level met	er type:	XL2	Serial No.	A2A	∖-15269-EO	Date	17-Feb-2020
Microphone	type:	MC230A	Serial No.	A14	232		
						Report:	20CA0214 01-02
1000.0	94.0	94.0	94.0	0.0	0.0	0.0	
31.6	94.0	91.0	90.9	1.5	1.5	-0.1	
63.1	94.0	93.2	93.1	1.5	1.5	-0.1	
125.9	94.0	93.8	93.8	1.0	1.0	0.0	
251.2	94.0	94.0	94.0	1.0	1.0	0.0	
501.2	94.0	94.0	94.0	1.0	1.0	0.0	
1995.0	94.0	93.8	93.8	1.0	1.0	0.0	
3981.0	94.0	93.2	93.2	1.0	1.0	0.0	
7943.0	94.0	91.0	91.0	1.5	3.0	0.0	
12590.0	94.0	87.8	87.6	3.0	6,0	-0.2	

Frequency weighting Lin:

Frequency	Ref. level	Expected level	Actual level	Tolerar	nce(dB)	Deviation
Hz	dB	dB	dB	+	-	dB
1000.0	94.0	94.0	94.0	0.0	0.0	0.0
31.6	94.0	94.0	93.9	1.5	1.5	-0.1
63.1	94.0	94.0	93.9	1.5	1.5	-0.1
125.9	94.0	94.0	94.0	1.0	1.0	0.0
251.2	94.0	94.0	94.0	1.0	1.0	0.0
501.2	94.0	94.0	94.0	1.0	1.0	0.0
1995.0	94.0	94.0	94.0	1.0	1.0	0.0
3981.0	94.0	94.0	94.0	1.0	1.0	0.0
7943.0	94.0	94.0	94.0	1.5	3.0	0.0
12590.0	94.0	94.0	94.0	3.0	6.0	0.0

Note: No corrections for the frequency response of the microphone, instrument case and windshield are made to the sound level meter.

TIME WEIGHTING FAST TEST

Time weighting F is tested on the reference range with a single sinusoidal burst of duration 200 ms at a frequency 2000 Hz and an amplitude which produces an indication 4 dB below the upper limit of the primary indicator range when the signal is continuous. (Weight A, Maximum hold)

Ref. level	Expected level	Actual level	Tolera	nce(dB)	Deviation	
dB	dB	dB	+	-	dB	
116.0	115.0	115.0	1.0	1.0	0.0	

TIME WEIGHTING SLOW TEST

Time weighting S is tested on the reference range with a single sinusoidal burst of duration 500 ms at a frequency 2000 Hz and an amplitude which produces an indication 4 dB below the upper limit of the primary indicator range when the signal is continuous. (Weight A, Maximum hold)

	, , ,				
Ref. level	Expected level	Actual level	Tolerance(dB)		Deviation
dB	dB	dB	+	-	dB
116.0	111.9	111.9	1.0	1.0	0.0

(c)Soils Materials Eng. Co., Ltd. Form No.: CAWS 152/Issue 1/Rev. B/01/02/2007



綜合試驗有限公司 SOILS & MATERIALS ENGINEERING CO., LTD.

香港黄竹坑道37號利達中心12樓 12/F., Leader Centre, 37 Wong Chuk Hang Road, Aberdeen, Hong Kong. E-mail: smec@cigismec.com Website: www.cigismec.com Tel: (852) 2873 6860 Fax: (852) 2555 7533 **SMECLab**

Test Data for Sound Level Meter

Page 4 of 6

Sound level meter type:

XL2

Serial No.

A2A-15269-EO Date

17-Feb-2020

Microphone

type:

MC230A

Serial No.

A14232

Report: 20CA0214 01-02

PEAK RESPONSE TEST

The onset time of the peak detector is tested on the reference range by comparing the response to a 100 us rectangular test pulse with the response to a 10 ms reference pulse of the same amplitude. The amplitude of the 10 ms reference pulse is such as to produce an indication 1 dB below the upper limit of the primary indicator range.

Positive polarities:

(Weighting Z, set the generator signal to single, Lzpeak)

Ref. level	Response to 10 ms	Response to 100 us	Tolerance	Deviation
dB	dB	dB	+/- dB	dB
119.0	119.0	119.4	2.0	0.4

Negative polarities:

, Ref. level	Response to 10 ms	Response to 100 us	Tolerance	Deviation
dB	dB	dB	+/- dB	dB
119.0	119.0	119.4	2.0	0.4

RMS ACCURACY TEST

The RMS detector accuracy is tested on the reference range for a crest factor of 3.

Test frequency:

2000 Hz

Amplitude:

2 dB below the upper limit of the primary indicator range.

Burst repetition frequency:

40 Hz

Tone burst signal:

11 cycles of a sine wave of frequency 2000 Hz. (Set to INT)

	Ref. Level	Expected level	Tone burst signal	Tolerance	Deviation
Time wighting	dB	dB	indication(dB)	+/- dB	dB
Slow	118.0+6.6	118.0	118.0	0.5	0.0

TIME WEIGHTING IMPULSE TEST

Time weighting I is tested on the reference range (Set the SLM to LAImax)

Test frequency:

2000 Hz

Amplitude:

The upper limit of the primary indicator range.

Single sinusoidal burst of duration 5 ms:

Ref. Level	Single burs	Single burst indication		Deviation
dB	Expected (dB)	Actual (dB)	+/- dB	dB
120.0	111.2	111.1	2.0	-0.1

Repeated at 100 Hz

Ref. Level	Repeated bu	Repeated burst indication		Deviation
dB	Expected (dB)	Actual (dB)	+/- dB	dB
120.0	117.3	117.2	1.0	-0.1

TIME AVERAGING TEST

This test compares the SLM reading for continuous sine signals with readings obtained from a sine tone burst sequence having the same RMS level. The test level is 30 dB below the upper limit of the linearity range and repeated for Type 1 SLM with 40 dB below the upper limit of the linearity.

Frequency of tone burst:

4000 Hz

Duration of tone burst:

1 ms

Repetition Time	Level of	Expected	Actual	Tolerance	Deviation	Remarks
	tone burst	Leq	Leq			



綜合試驗有限公司 SOILS&MATERIALS ENGINEERING CO., LTD.

香港黄竹坑道37號利達中心12樓 12/F., Leader Centre, 37 Wong Chuk Hang Road, Aberdeen, Hong Kong. E-mail: smec@cigismec.com Website: www.cigismec.com **SMECLab**

Test Data for Sound Level Meter

Page 5 of 6

Sound level meter type:

XL2

Serial No.

A2A-15269-EO Date

17-Feb-2020

Microphone

type:

MC230A

Serial No.

A14232

Tel: (852) 2873 6860

Fax: (852) 2555 7533

Report: 20CA0214 01-02

Form No.: CAWS 152/Issue 1/Rev. B/01/02/2007

msec	dB	dB	dB	+/- dB	dB	
1000	90.0	90.0	89.9	1.0	-0.1	60s integ.
10000	80.0	80.0	79.9	1.0	-0.1	6min. integ.

PULSE RANGE AND SOUND EXPOSURE LEVEL TEST

The test tone burst signal is superimposed on a baseline signal corresponding to the lower limit of reference range

Test frequency:

4000 Hz

Integration time:

10 sec

The integrating sound level meter set to Leg:

Duration	Rms level of	Expected	Actual	Tolerance	Deviation
msec	tone burst (dB)	dB	dB	+/- dB	dB
10	88.0	58.0	58.0	1.7	0.0

The integrating sound level meter set to SEL:

Duration	Rms level of	Expected	Actual	Tolerance	Deviation
msec	tone burst (dB)	dB	dB	+/- dB	dB
10.0	88.0	68.0	68.0	1.7	0.0

OVERLOAD INDICATION TEST

For SLM capable of operating in a non-integrating mode.

Test frequency:

2000 Hz

Amplitude:

2 dB below the upper limit of the primary indicator range.

Burst repetition frequency:

40 Hz

Tone burst signal:

nal: 11 cycles of a sine wave of frequency 2000 Hz.

Level	Level reduced by	Further reduced	Difference	Tolerance	Deviation
at overload (dB)	1 dB	3 dB	dB	dB	dB
121.6	120.6	117.6	3.0	1.0	0.0

For integrating SLM, with the instrument indicating Leq.

For integrating SLM, with the instrument indicating Leq and set to the reference range. The test signal as following: The test tone burst signal is superimposed on a baseline signal corresponding to the lower limit of reference range

Test frequency:

4000 Hz

Integration time:

10 sec

Single burst duration:

1 msec

Rms level	Level reduced by	Expected level	Actual level	Tolerance	Deviation
at overload (dB)	1 dB	dB	dB	dB	dB
127.6	126.6	86.6	86.6	2.2	0.0

ACOUSTIC TEST

The acoustic test of the complete SLM is tested at the frequency 125 Hz and 8000 Hz using a B&K type 4226 Multifunction Acoustic Calibrator. The test is performed in A weighting.

Frequency	Expected level	Actual level	Tolerand	ce (dB)	Deviation
Hz	dB	Measured (dB)	+	-	dB

(c)Soils Materials Eng. Co., Ltd.



綜合試驗有限公司 SOILS & MATERIALS ENGINEERING CO., LTD.

香港黄竹坑道37號利達中心12樓 12/F., Leader Centre, 37 Wong Chuk Hang Road, Aberdeen, Hong Kong. E-mail: smec@cigismec.com Website: www.cigismec.com Tel: (852) 2873 6860 Fax: (852) 2555 7533

SMECLab

Test Data for Sound Level Meter

Page 6 of 6

Sound level me Microphone	eter type: type:	XL2 MC230A		Serial No. Serial No.		A-15269-EO 1232	Date	17-Feb-2020
тинегорионе туре.		c Genarite				Report	: 20CA0214 01-02	
1000	94.0		94.0		0.0	0.0	0.0	
125	77.9		77.9		1.0	1.0	0.0	
8000	92.9		92.0		1.5	3.0	-0.9	

-----END-----



綜合試驗有限公司 SOILS & MATERIALS ENGINEERING CO., LTD.

港黄竹坑道37號利達中心12樓 12/F., Leader Centre, 37 Wong Chuk Hang Road, Aberdeen, Hong Kong. Website: www.cigismec.com E-mail: smec@cigismec.com

Tel: (852) 2873 6860 Fax: (852) 2555 7533



CERTIFICATE OF CALIBRATION

Certificate No.:

19CA1105 03

Page:

of

Item tested

Description:

Acoustical Calibrator (Class 1)

Manufacturer:

Larson Davis CAL200

Type/Model No.: Serial/Equipment No.:

13437

Adaptors used:

Item submitted by

Curstomer:

Lam Environmental Services Limited.

Address of Customer:

Request No .:

Date of receipt:

05-Nov-2019

Date of test:

06-Nov-2019

Reference equipment used in the calibration

Description:	Model:	Serial No.	Expiry Date:	Traceable to:
Lab standard microphone	B&K 4180	2341427	03-May-2020	SCL
Preamplifier	B&K 2673	2239857	17-May-2020	CEPREI
Measuring amplifier	B&K 2610	2346941	05-Jun-2020	CEPREI
Signal generator	DS 360	33873	10-May-2020	CEPREI
Digital multi-meter	34401A	US36087050	08-May-2020	CEPREI
Audio analyzer	8903B	GB41300350	13-May-2020	CEPREI
Universal counter	53132A	MY40003662	10-May-2020	CEPREI

Ambient conditions

Temperature: Air pressure:

21 ± 1 °C

Relative humidity:

50 ± 10 % 1000 ± 5 hPa

Test specifications

- 1, The Sound Calibrator has been calibrated in accordance with the requirements as specified in IEC 60942 1997 Annex B and the lab calibration procedure SMTP004-CA-156.
- 2, The calibrator was tested with its axis vertical facing downwards at the specific frequency using insert voltage technique.
- The results are rounded to the nearest 0.01 dB and 0.1 Hz and have not been corrected for variations from a reference 3, pressure of 1013.25 hectoPascals as the maker's information indicates that the instrument is insensitive to pressure changes.

Test results

This is to certify that the sound calibrator conforms to the requirements of annex B of IEC 60942: 1997 for the conditions under which the test was performed. This does not imply that the sound calibrator meets IEC 60942 under any other conditions.

Details of the performed measurements are presented on page 2 of this certificate.

Feng

Approved Signatory:

Date:

06-Nov-2019

Company Chop:

Comments: The results reported in this continue refer to the condition of the instrument on the date of calibration and carry no implication regarding the long-term stability of the instrument.

© Soils & Materials Engineering Co., Ltd.

Form No.CARP156-1/Issue 1/Rev.D/01/03/2007



綜 合 試 驗 有 限 公 司 SOILS & MATERIALS ENGINEERING CO., LTD.

港黄竹坑道37號利達中心12樓 12/F., Leader Centre, 37 Wong Chuk Hang Road, Aberdeen, Hong Kong. E-mail: smec@cigismec.com Website: www.cigismec.com

Tel: (852) 2873 6860 Fax: (852) 2555 7533



CERTIFICATE OF CALIBRATION

(Continuation Page)

Certificate No.:

19CA1105 03

Page:

2

Measured Sound Pressure Level

The output Sound Pressure Level in the calibrator head was measured at the setting and frequency shown using a calibrated laboratory standard microphone and insert voltage technique. The results are given in below with the estimated uncertainties.

(Output level in dB re 20 µPa)

			(
Frequency Shown Hz	Output Sound Pressure Level Setting dB	Measured Output Sound Pressure Level dB	Estimated Expanded Uncertainty dB
1000	94.00	93.83	0.10

Sound Pressure Level Stability - Short Term Fluctuations 2,

The Short Term Fluctuations was determined by measuring the maximum and minimum of the fast weighted DC output of the B&K 2610 measuring amplifier over a 20 second time interval as required in the standard. The Short Term Fluctuation was found to be:

At 1000 Hz

STF = 0.031 dB

Estimated expanded uncertainty

0.005 dB

Actual Output Frequency 3,

The determination of actual output frequency was made using a B&K 4180 microphone together with a B&K 2673 preamplifier connected to a B&K 2610 measuring amplifier. The AC output of the B&K 2610 was taken to an universal counter which was used to determine the frequency averaged over 20 second of operation as required by the standard. The actual output frequency at 1 KHz was:

At 1000 Hz

Actual Frequency = 1000.2 Hz

Estimated expanded uncertainty

0.1 Hz

Coverage factor k = 2.2

4, **Total Noise and Distortion**

For the Total Noise and Distortion measurement, the unfiltered AC output of the B&K 2610 measuring amplifier was connected to an Agilent Type 8903 B distortion analyser. The TND result at 1 KHz was:

At 1000 Hz

TND = 0.5%

Estimated expanded uncertainty

0.7 %

The expanded uncertainties have been calculated in accordance with the ISO Publication "Guide to the expression of uncertainty in measurement", and gives an interval estimated to have a level of confidence of 95%. A coverage factor of 2 is assumed unless explicitly stated.

Calibrated by:

End

Fung Chi Yip

Checked by

Date:

06-Nov-2019

The standard(s) and equipment used in the calibration are traceable to national or international recognised standards and are calibrated on a schedule to maintain the required accuracy level.

© Soils & Materials Engineering Co., Ltd.

Form No.CARP156-2/Issue 1/Rev.C/01/05/2005



Portable Dust Meter Performance Check Record

Portable Dust Meter

Гуре	: Particulare Monitor

Manufacturer : MET ONE INSTRUMENTS

Model Number : BT645

Serial Number : X19295

Performance Check Date : 17-Mar-20

Standard Equipment

Type : High Volume Sampler

Manufacturer : TISCH

Model Number : TE-5170

Equipment Number : HVS006

Last Calibration Date : 07-Mar-20

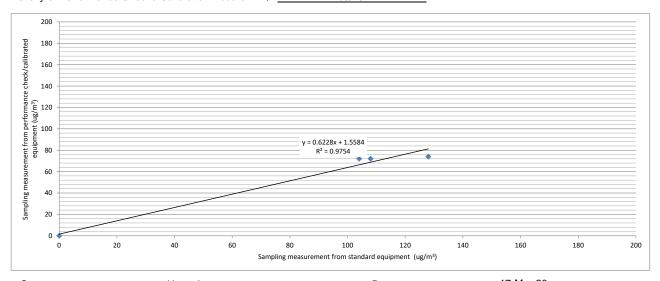
Portable Dust Meter Performance Check Results

Trial no. in 1-hr period	Time	Mean Pressure (hPa)	Mean Temp (°C)	Concentration in ug/m ³ (Standard equipment) (X - Axis)	Concentration in ug/m³ (Performance Check / Calibrated equipment) (Y - Axis)
Zero Check	16/3/2020 00:00	1020	20	0	0
1	17/3/2020 08:16	1019	20	108	72
2	17/3/2020 09:17	1019	20	128	74
3	17/3/2020 10:18	1019	20	104	72

^{*} Filter paper weighting was conducted by HOKLAS accredited laboratory

Linear Regression of Y on X

Slope (K- factor) : 1.60
Correlation Coefficient : 0.98
Validity of Performance Check / Calibration Record : 17/3/



Operator:	Henry Lau	Date:	17-Mar-20	
Checked by:	James Chu	Date:	18-Mar-20	



Portable Dust Meter Performance Check Record

Portable Dust Meter

Type : Particulare Monitor

Manufacturer : Metone AEROCET 831

Model Number : BT-645

Serial Number : X19296

Performance Check Date : 16-Sep-20

Standard Equipment

Type : High Volume Sampler

Manufacturer : TISCH

Model Number : TE-5170

Equipment Number : HVS000

Last Calibration Date : 17-Aug-20

Portable Dust Meter Performance Check Results

Tainles in 4 ha		Mana Danasana		Concentration in ug/m ³	_
Trial no. in 1-hr period	Time	Mean Pressure (hPa)	Mean Temp (°C)	(Standard equipment)	(Performance Check / Calibrated equipment)
				(X - Axis)	(Y - Axis)
Zero Check	15/6/2020 08:00	1009	27	0	0
1	16/9/2020 11:42	1008	30	486	281
2	16/9/2020 12:43	1008	30	543	441
3	16/9/2020 13:44	1008	30	366	273

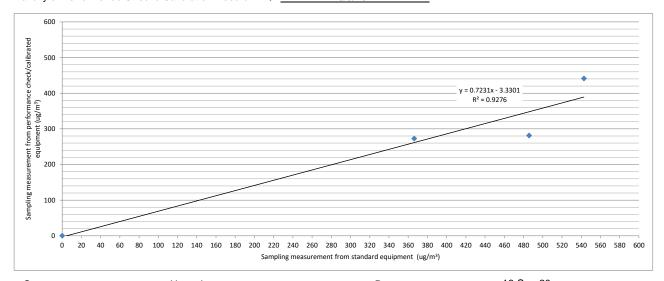
^{*} Filter paper weighting was conducted by HOKLAS accredited laboratory

Linear Regression of Y on X

 Slope (K- factor)
 : 1.3000

 Correlation Coefficient
 : 0.9631

 Validity of Performance Check / Calibration Record
 : 16/9/2021



Operator:	Henry Lau	Date:	16-Sep-20	
_	.			
Checked by:	James Chu	Date:	17-Sep-20	



Portable Dust Meter Performance Check Record

Portable Dust Meter

|--|

Manufacturer : MET ONE INSTRUMENTS

Model Number : BT645

Serial Number : X19297

Performance Check Date : 17-Mar-20

Standard Equipment

Type : High Volume Sampler

Manufacturer : TISCH

Model Number : TE-5170

Equipment Number : HVS006

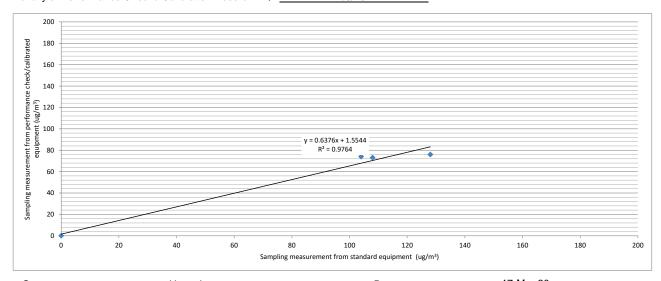
Last Calibration Date : 07-Mar-20

Portable Dust Meter Performance Check Results

				Concentration in ug/m ³	Concentration in ug/m ³
Trial no. in 1-hr period	Time	Mean Pressure (hPa)	Mean Temp (°C)	(Standard equipment)	(Performance Check / Calibrated equipment)
				(X - Axis)	(Y - Axis)
Zero Check	16/3/2020 00:00	1020	20	0	0
1	17/3/2020 08:16	1019	20	108	73
2	17/3/2020 09:17	1019	20	128	76
3	17/3/2020 10:18	1019	20	104	74

^{*} Filter paper weighting was conducted by HOKLAS accredited laboratory

Linear Regression of Y on X



Operator:	Henry Lau	Date:	17-Mar-20	
Checked by:	James Chu	Date:	18-Mar-20	



Portable Dust Meter Performance Check Record

Portable Dust Meter

Type : Particulare Monitor

Manufacturer : Metone AEROCET 831

Model Number : BT-645

Serial Number : X19298

Performance Check Date : 16-Sep-20

Standard Equipment

Type : High Volume Sampler

Manufacturer : TISCH

Model Number : TE-5170

Equipment Number : HVS000

Last Calibration Date : 17-Aug-20

Portable Dust Meter Performance Check Results

				Concentration in ug/m ³	Concentration in ug/m ³
Trial no. in 1-hr period	Time	Mean Pressure (hPa)	Mean Temp (°C)	(Standard equipment)	(Performance Check / Calibrated equipment)
				(X - Axis)	(Y - Axis)
Zero Check	15/6/2020 08:00	1009	27	0	0
1	16/9/2020 11:40	1008	30	486	249
2	16/9/2020 12:41	1008	30	543	448
3	16/9/2020 13:42	1008	30	366	243

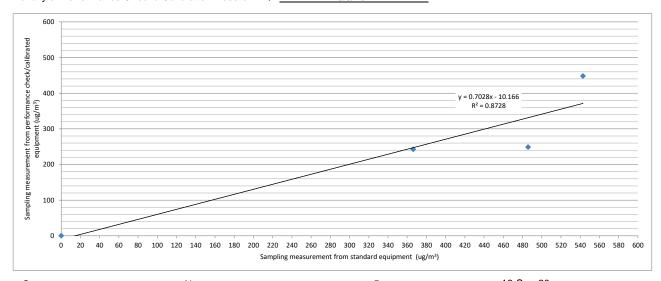
^{*} Filter paper weighting was conducted by HOKLAS accredited laboratory

Linear Regression of Y on X

 Slope (K- factor)
 : 1.3000

 Correlation Coefficient
 : 0.9342

 Validity of Performance Check / Calibration Record
 : 16/9/2021



Operator:	Alan	Date:	16-Sep-20
Checked by:	James Chu	Date:	17-Sep-20



Portable Dust Meter Performance Check Record

Portable Dust Meter

Type : Particulare Monitor

Manufacturer : Metone AEROCET 831

Model Number : BT-645

Serial Number : X19299

Performance Check Date : 16-Sep-20

Standard Equipment

Type : High Volume Sampler

Manufacturer : TISCH

Model Number : TE-5170

Equipment Number : HVS000

Last Calibration Date : 17-Aug-20

Portable Dust Meter Performance Check Results

				Concentration in ug/m ³	Concentration in ug/m ³
Trial no. in 1-hr period	Time	Mean Pressure (hPa)	Mean Temp (°C)	(Standard equipment)	(Performance Check / Calibrated equipment)
				(X - Axis)	(Y - Axis)
Zero Check	15/6/2020 08:00	1009	27	0	0
1	16/9/2020 11:40	1008	30	486	185
2	16/9/2020 12:41	1008	30	543	506
3	16/9/2020 13:42	1008	30	366	263

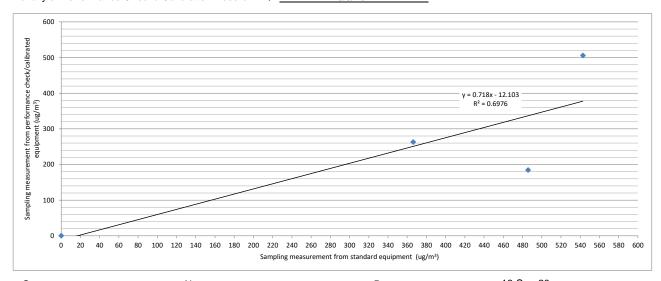
^{*} Filter paper weighting was conducted by HOKLAS accredited laboratory

Linear Regression of Y on X

 Slope (K- factor)
 :
 1.0000

 Correlation Coefficient
 :
 0.8352

 Validity of Performance Check / Calibration Record
 :
 16/9/2021



Operator:	Alan	Date:	16-Sep-20
_			
Checked by:	James Chu	Date:	17-Sep-20



Portable Dust Meter Performance Check Record

Portable Dust Meter

Type Particulare Monitor

Manufacturer MET ONE INSTRUMENTS

Model Number BT-645

Serial Number R22586

Performance Check Date 02-May-20

Standard Equipment

Type High Volume Sampler

Manufacturer TISCH

Model Number TE-5170

Equipment Number HVS006

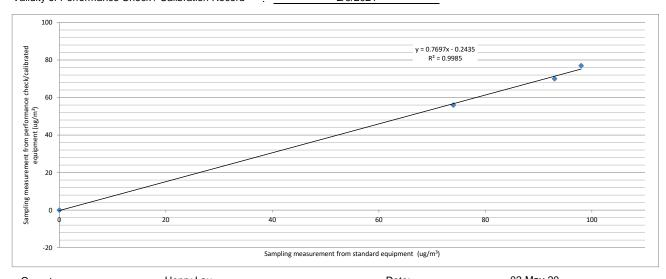
Last Calibration Date 07-Mar-20

Portable Dust Meter Performance Check Results

				Concentration in ug/m ³	Concentration in ug/m ³
Trial no. in 1-hr period	Time	Mean Pressure (hPa)	Mean Temp (°C)	(Standard equipment)	(Performance Check / Calibrated equipment)
				(X - Axis)	(Y - Axis)
Zero Check	01/05/2020 08:00	1025	19	0	0
1	02/05/2020 08:06	1023	19	74	56
2	02/05/2020 09:07	1023	19	98	77
3	02/05/2020 10:08	1023	19	93	70

^{*} Filter paper weighting was conducted by HOKLAS accredited laboratory.

Linear Regression of Y on X Slope (K- factor) Correlation Coefficient Validity of Performance Check / Calibration Record



Operator:	Henry Lau	Date: _	02-May-20
Checked by:	Chan Ka Chun	Date:	21-Mar-19



Portable Dust Meter Performance Check Record

Portable Dust Meter

Type : Particulare Monitor

Manufacturer : MET ONE INSTRUMENTS

Model Number : 831

Serial Number : W15448

Performance Check Date : 30-Sep-19

Standard Equipment

Type : High Volume Sampler

Manufacturer : TISCH

Model Number : TE-5170

Equipment Number : HVS006

Last Calibration Date : 16-Sep-19

Portable Dust Meter Performance Check Results

				Concentration in ug/m ³	Concentration in ug/m ³
Trial no. in 1-hr period	Time	Mean Pressure (hPa)	Mean Temp (°C)	(Standard equipment)	(Performance Check / Calibrated equipment)
				(X - Axis)	(Y - Axis)
Zero Check	30/9/2019 08:00	1013	29	0	0
1	30/9/2019 08:16	1009	30	149	234
2	30/9/2019 09:17	1009	30	110	145
3	30/9/2019 10:18	1009	30	167	211

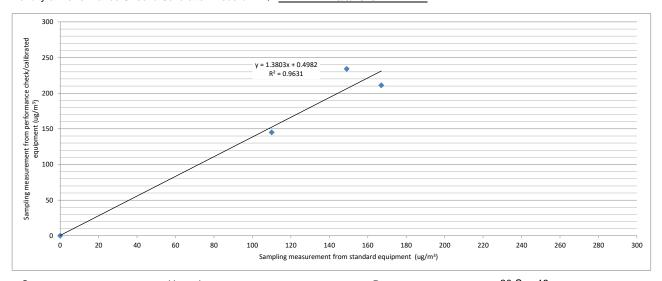
^{*} Filter paper weighting was conducted by HOKLAS accredited laboratory

Linear Regression of Y on X

Slope (K- factor) : 0.7000

Correlation Coefficient : 0.9814

Validity of Performance Check / Calibration Record : 29/9/2020



Operator:	Henry Lau	Date:	30-Sep-19	
Checked by:	Chan Ka Chun	Date:	01-Oct-19	
Checked by.	Chan Ra Chun	Date.	01-001-13	



Portable Dust Meter Performance Check Record

Portable Dust Meter

Type : Particulare Monitor

Manufacturer : MET ONE INSTRUMENTS

Model Number : 831

Serial Number : W15449

Performance Check Date : 07-Dec-19

Standard Equipment

Type : High Volume Sampler

Manufacturer : TISCH

Model Number : TE-5170

Equipment Number : HVS002

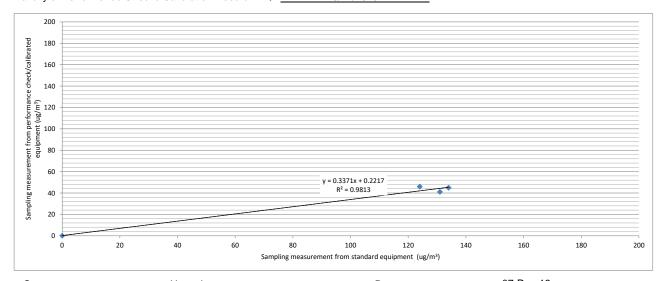
Last Calibration Date : 18-Oct-19

Portable Dust Meter Performance Check Results

				Concentration in ug/m ³	Concentration in ug/m ³
Trial no. in 1-hr period	Time	Mean Pressure (hPa)	Mean Temp (°C)	(Standard equipment)	(Performance Check / Calibrated equipment)
,		,		(X - Axis)	(Y - Axis)
Zero Check	6/12/2019 08:00	1025	17	0	0
1	7/12/2019 09:45	1025	16	131	41
2	7/12/2019 10:46	1025	16	124	46
3	7/12/2019 13:00	1025	16	134	45

^{*} Filter paper weighting was conducted by HOKLAS accredited laborator

Linear Regression of Y on X



Operator:	Henry Lau	Date:	07-Dec-19	
Chaplead by	Chan Ka Chun	Data	08-Dec-19	
Checked by:	Chan Ka Chun	Date:	00-060-19	



Portable Dust Meter Performance Check Record

Portable Dust Meter

Type : Particulare Monitor

Manufacturer : MET ONE INSTRUMENTS

Model Number : 831

Serial Number : W16848

Performance Check Date : 06-Nov-19

Standard Equipment

Type : High Volume Sampler

Manufacturer : TISCH

Model Number : TE-5170

Equipment Number : HVS018

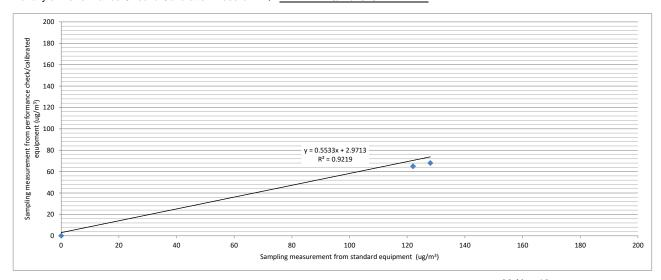
Last Calibration Date : 30-Sep-19

Portable Dust Meter Performance Check Results

				Concentration in ug/m ³	Concentration in ug/m ³
Trial no. in 1-hr period	Time	Mean Pressure (hPa)	Mean Temp (°C)	(Standard equipment)	(Performance Check / Calibrated equipment)
				(X - Axis)	(Y - Axis)
Zero Check	5/11/2019 08:00	1013	24	0	0
1	6/11/2019 18:41	1012	24	99	72
2	6/11/2019 19:43	1012	24	128	68
3	6/11/2019 20:44	1012	24	122	65

^{*} Filter paper weighting was conducted by HOKLAS accredited laboratory

Linear Regression of Y on X



Operator:	Henry Lau	Date:	06-Nov-19
Checked by:	Chan Ka Chun	Date:	07-Nov-19



Portable Dust Meter Performance Check Record

Portable Dust Meter

Туре	: _	Particulare Monitor
Manufacturer	: <u>-</u>	Metone AEROCET 831

Model Number 831

Serial Number Y23153

03-Jan-20 **Performance Check Date**

Standard Equipment

High Volume Sampler Type

Manufacturer TISCH

Model Number TE-5170

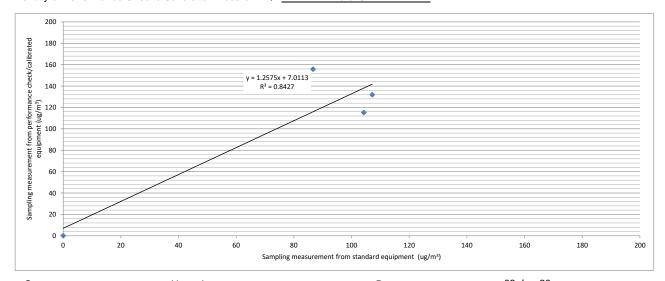
Equipment Number HVS018

Last Calibration Date 29-Nov-19

Portable Dust Meter Performance Check Results

				Concentration in ug/m ³	Concentration in ug/m ³
Trial no. in 1-hr period	Time	Mean Pressure (hPa)	Mean Temp (°C)	(Standard equipment)	(Performance Check / Calibrated equipment)
				(X - Axis)	(Y - Axis)
Zero Check	2/1/2020 08:00	1025	18	0	0
1	3/1/2020 09:26	1023	19	87	156
2	3/1/2020 10:27	1023	19	104	115
3	3/1/2020 11:28	1023	19	107	132

Linear Regression of Y on X Slope (K- factor) Correlation Coefficient Validity of Performance Check / Calibration Record



Operator:	Henry Lau	Date:	03-Jan-20	
Checked by:	James Chu	Date:	04-Jan-20	



Portable Dust Meter Performance Check Record

Portable Dust Meter

Туре	: Particulare Mo	nitor
Manufacturer	: Metone AEROCE	T 831

Model Number 831

Serial Number Y23154

03-Jan-20 **Performance Check Date**

Standard Equipment

High Volume Sampler Type

Manufacturer TISCH

Model Number TE-5170

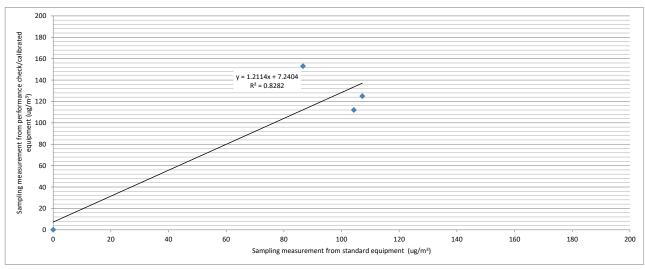
Equipment Number HVS018

Last Calibration Date 29-Nov-19

Portable Dust Meter Performance Check Results

Trial no. in 1-hr period	Time	Mean Pressure (hPa)	Mean Temp (°C)	Concentration in ug/m ³ (Standard equipment) (X - Axis)	Concentration in ug/m³ (Performance Check / Calibrated equipment) (Y - Axis)
Zero Check	2/1/2020 08:00	1025	18	0	0
1	3/1/2020 09:26	1023	19	87	153
2	3/1/2020 10:27	1023	19	104	112
3	3/1/2020 11:28	1023	19	107	125

Linear Regression of Y on X Slope (K- factor) Correlation Coefficient Validity of Performance Check / Calibration Record



Operator:	Henry Lau	Date:	03-Jan-20	
Checked by:	James Chu	Date:	04-Jan-20	



Portable Dust Meter Performance Check Record

Portable Dust Meter

Type Particulare Monitor

Manufacturer Metone AEROCET 831

Model Number

Serial Number Y23160

03-Jan-20 **Performance Check Date**

Standard Equipment

High Volume Sampler Type

Manufacturer TISCH

Model Number TE-5170

Equipment Number HVS018

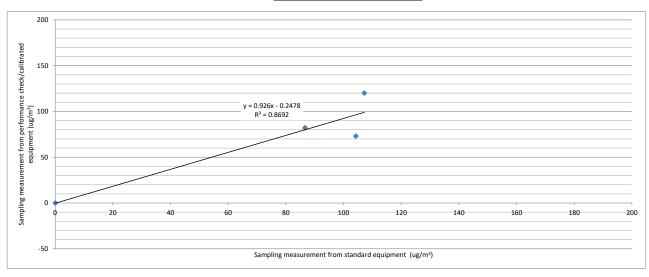
Last Calibration Date 29-Nov-19

Portable Dust Meter Performance Check Results

Trial no. in 1-hr	Time	Mean Pressure (hPa)	Mean Temp (°C)	Concentration in ug/m³ (Standard equipment)	Concentration in ug/m³ (Performance Check / Calibrated equipment)
ponou		(4)		(X - Axis)	(Y - Axis)
Zero Check	2/1/2020 08:00	1025	18	0	0
1	3/1/2020 09:26	1023	19	87	82
2	3/1/2020 10:27	1023	19	104	73
3	3/1/2020 11:28	1023	19	107	120

Linear Regression of Y on X

Slope (K- factor)
Correlation Coefficient
Validity of Performance Check / Calibration Record



Operator:	Henry Lau	Date:	03-Jan-20	
Checked by:	James Chu	Date:	04-Jan-20	



ALS Technichem (HK) Pty Ltd

11/F, Chung Shun Knitting Centre 1-3 Wing Yip Street, Kwai Chung N.T., Hong Kong T: +852 2610 1044 | F: +852 2610 2021

REPORT OF EQUIPMENT PERFORMANCE CHECK/CALIBRATION

CONTACT: JAMES CHU WORK ORDER: HK2024178

CLIENT: LAM ENVIRONMENTAL SERVICES LTD

ADDRESS: 11/F CENTRE POINT, SUB-BATCH: (

181-185 GLOUCESTER ROAD,LABORATORY:HONG KONGWANCHAI, HONG KONGDATE RECEIVED:30-Jun-2020DATE OF ISSUE:10-Jul-2020

SPECIFIC COMMENTS

Equipment information (Brand name, Model No., Serial No. and Equipment No.) is provided by client.

The performance of the equipment stated in this report is checked with independent reference material and results compared against a calibrated secondary source.

The "Tolerance Limit" quoted is the acceptance criteria applicable for similar equipment used by the laboratory or quoted from relevant international standards.

The "Next Calibration Date" is recommended according to best practice principle as practised by the laboratory or quoted from relevant international standards.

The validity of equipment/ meter performance only applies to the result(s) stated in the report.

Equipment Type: Multifunctional Meter Service Nature: Performance Check

Scope: Dissolved Oxygen, pH Value, Salinity and Temperature

Brand Name/ Model No.: YSI Professional Plus

Serial No./ Equipment No.: 17F100236 Date of Calibration: 10-July-2020

GENERAL COMMENTS

This is the Final Report and supersedes any preliminary report with this batch number.

Ms. Lin Wai Yu, Iris

Assistant Manager - Inorganic

 $This\ report\ may\ not\ be\ reproduced\ except\ with\ prior\ written\ approval\ from\ ALS\ Technichem\ (HK)\ Pty\ Ltd.$

WORK ORDER: HK2024178

SUB-BATCH: 0

DATE OF ISSUE: 10-Jul-2020

CLIENT: LAM ENVIRONMENTAL SERVICES LTD

Equipment Type: Multifunctional Meter

Brand Name/ Model No.:

YSI Professional Plus

Serial No./

17F100236

Equipment No.: 171100230 Date of Calibration: 10-July-2020

Date of Next Calibration: 10-October-2020

PARAMETERS:

Dissolved Oxygen

Method Ref: APHA (21st edition), 45000: G

	Expected Reading (mg/L)	Displayed Reading (mg/L)	Tolerance (mg/L)
ĺ	2.46	2.57	+0.11
	5.53	5.60	+0.07
	7.49	7.44	-0.05
		Tolerance Limit (mg/L)	±0.20

pH Value Method Ref: APHA (21st edition), 4500H: B

Expected Reading (pH unit)	Displayed Reading (pH unit)	Tolerance (pH unit)
4.0	3.98	-0.02
7.0	7.03	+0.03
10.0	9.87	-0.13
	Tolerance Limit (pH unit)	±0.20

Salinity Method Ref: APHA (21st edition), 2520B

Expected Reading (ppt)	Displayed Reading (ppt)	Tolerance (%)
0	0.00	
10	9.91	-0.9
20	20.32	+1.6
30	30.34	+1.1
	Tolerance Limit (%)	±10.0

Remark: "Displayed Reading" presents the figures shown on item under calibration / checking regardless of equipment precision or significant figures.

Ms. Lin Wai Yu, Iris

Assistant Manager - Inorganic

HK2024178 WORK ORDER:

SUB-BATCH:

DATE OF ISSUE: 10-Jul-2020

LAM ENVIRONMENTAL SERVICES LTD CLIENT:

Multifunctional Meter Equipment Type:

Brand Name/ Model No.:

YSI Professional Plus

Serial No./ 17F100236 Equipment No.:

Date of Calibration: Date of Next Calibration: 10-July-2020 10-October-2020

PARAMETERS:

Temperature Method Ref: Section 6 of International Accreditation New Zealand Technical

Guide No. 3 Second edition March 2008: Working Thermometer Calibration Procedure.

Expected Reading (°C)	Displayed Reading (°C)	Tolerance (°C)
9.0	8.1	-0.9
19.0	18.6	-0.4
40.0	39.7	-0.3
	Tolerance Limit (°C)	±2.0

Remark: "Displayed Reading" presents the figures shown on item under calibration / checking regardless

of equipment precision or significant figures.

Ms. Lin Wai Yu, Iris Assistant Manager - Inorganic



ALS Technichem (HK) Pty Ltd

11/F, Chung Shun Knitting Centre 1-3 Wing Yip Street, Kwai Chung N.T., Hong Kong

T: +852 2610 1044 | F: +852 2610 2021

REPORT OF EQUIPMENT PERFORMANCE CHECK/CALIBRATION

CONTACT: JAMES CHU HK2028452 WORK ORDER:

CLIENT: LAM ENVIRONMENTAL SERVICES LTD

11/F., CENTRE POINT, ADDRESS: SUB-BATCH:

> 181-185 GLOUCESTER ROAD, LABORATORY: HONG KONG WAN CHAL HONG KONG DATE RECEIVED: 31-Jul-2020 DATE OF ISSUE: 10-Aug-2020

SPECIFIC COMMENTS

Equipment information (Brand name, Model No., Serial No. and Equipment No.) is provided by client. The performance of the equipment stated in this report is checked with independent reference material and results compared against a calibrated secondary source.

The "Tolerance Limit" quoted is the acceptance criteria applicable for similar equipment used by the laboratory or quoted from relevant international standards.

The "Next Calibration Date" is recommended according to best practice principle as practised by the laboratory or quoted from relevant international standards.

The validity of equipment/ meter performance only applies to the result(s) stated in the report.

Multifunctional Meter Equipment Type: Service Nature: Performance Check

Scope: Dissolved Oxygen, pH Value, Salinity and Temperature

Brand Name/ Model No.: YSI Professional Plus

Serial No./ Equipment No.: 19H100656

Date of Calibration: 10-August-2020

GENERAL COMMENTS

This is the Final Report and supersedes any preliminary report with this batch number.

Mr Chan Siu Ming, Vico Manager - Inorganic

Ma Si

This report may not be reproduced except with prior written approval from ALS Technichem (HK) Pty Ltd.

WORK ORDER: HK2028452

SUB-BATCH: 0

DATE OF ISSUE: 10-Aug-2020

CLIENT: LAM ENVIRONMENTAL SERVICES LTD

Equipment Type: Multifunctional Meter Brand Name/ YSI Professional Plus

Model No.:

13111010331011811118

Serial No./
Equipment No.:

19H100656

Date of Calibration: 10-August-2020

Date of Next Calibration: 10-November-2020

PARAMETERS:

Dissolved Oxygen Method Ref: APHA (21st edition), 45000: G

Expected Reading (mg/L)	Displayed Reading (mg/L)	Tolerance (mg/L)
3.86	3.89	+0.03
5.08	4.96	-0.12
7.11	7.16	+0.05
	Tolerance Limit (mg/L)	±0.20

pH Value Method Ref: APHA (21st edition), 4500H: B

Expected Reading (pH unit)	Displayed Reading (pH unit)	Tolerance (pH unit)	
4.0	4.08	+0.08	
7.0	7.04	+0.04	
10.0	9.93	-0.07	
	Tolerance Limit (pH unit)	±0.20	

Salinity Method Ref: APHA (21st edition), 2520B

Expected Reading (ppt)	Displayed Reading (ppt)	Tolerance (%)
0	0.00	
10	9.84	-1.6
20	19.85	-O.7
30	29.59	-1.4
	Tolerance Limit (%)	±10.0

Remark: "Displayed Reading" presents the figures shown on item under calibration / checking regardless of equipment precision or significant figures.

Mr Chan Siu Ming, Vico Manager - Inorganic

Ma Si

WORK ORDER: HK2028452

SUB-BATCH: C

DATE OF ISSUE: 10-Aug-2020

CLIENT: LAM ENVIRONMENTAL SERVICES LTD

Equipment Type: Multifunctional Meter Brand Name/ YSI Professional Plus

Model No.: Serial No./

Equipment No.: 19H100656

Date of Calibration: 10-August-2020 Date of Next Calibration: 10-November-2020

PARAMETERS:

Temperature Method Ref: Section 6 of International Accreditation New Zealand Technical

Guide No. 3 Second edition March 2008: Working Thermometer Calibration Procedure.

Expected Reading (°C)	Displayed Reading (°C)	Tolerance (°C)
10.5	10.6	+0.1
19.5	19.8	+0.3
39.5	40.0	+0.5
	Tolerance Limit (°C)	±2.0

Remark: "Displayed Reading" presents the figures shown on item under calibration / checking regardless

of equipment precision or significant figures.

Mr Chan Siu Ming, Vico Manager - Inorganic

Ma Ship



Information supplied	by customer:		
CONTACT:	MR. CHAN KA CHUN JO	B REFERENCE NO.:	22777053-G27A5402
CLIENT:	LAM ENVIRONMENTAL SERVICES		22777035*G27A3402
DATE RECEIVED:	27/07/2020		
DATE OF ISSUE:	31/07/2020		
ADDRESS:	11/F, CENTRE POINT, 181-185, GLOU	CESTER ROAD.	
	WANCHAI, HONG KONG	,	
PROJECT:			
METHOD OF PERF	ORMANCE CHECK/ CALIBRATION.		

Ref: APHA22nd ed 2130B

COMMENTS

It is certified that the item under performance check/calibration has been calibrated/checked by corresponding calibrated equipment in the laboratory.

Maximum Tolerance and calibration frequency stated in the report, unless otherwise stated, the internal acceptance criteria of FT Laboratories Ltd will be followed.

Scope of Test:	Turbidity	
Equipment Type:	Turbidimeter	
Brand Name:	Xin Rui	
Model No.:	WGZ-3B	
Serial No.:	1807079	
Equipment No.:	u	
Date of Calibration:	30/07/2020	

Remarks:

This is the Final Report. Results apply to sample(s) as submitted. All pages of this report have been checked and approved for release.

Certified By:

Ho Lai Sze

Senior Chemist

31/07/2020 Issue Date:

This report may not be reproduced except with prior written approval from FT Laboratories Ltd.

Form No.: HG022-002 Rev 0 20190101

Page 1 of 2



WORK ORDER:

22777053-G27A5402

DATE OF ISSUE:

31/07/2020

CLIENT:

LAM ENVIRONMENTAL SERVICES

Equipment Type:	Turbidimeter	
Brand Name:	Xin Rui	
Model No.:	WGZ-3B	
Serial No.:	1807079	
Equipment No.:		
Date of Calibration:	30/07/2020	
Date of next Calibation:	30/10/2020	
Lab I.D.:	H200217-02	

Parameters:

Turbidity

Method Ref: APHA 22nd ed. 2130B

Expected Reading (NTU)	Display Reading (NTU)	Tolerance	
0	0.00		
4	4.02	0.5%	
10	9.77	-2.3%	
40	40.27	0.7%	
100	109.10	9.1%	
400	400	0.0%	
1000	1000	0.0%	
	Tolerance Limit (±)	10%	

Remark: "Displayed Reading" presents the figures shown on item under calibration/checking regardless of equipment precision or significant figures.

This report may not be reproduced except with prior written approval from FT Laboratories Ltd. Form No.: HG022-002 Rev 0 20190101



Information supplied by customer:	

CONTACT:

MR. CHAN KA CHUN

CLIENT:

LAM GEOTECHNICS LTD

JOB REFERENCE NO.:

22787053-G27A5301

DATE RECEIVED: 27/07/2020

DATE OF ISSUE:

31/07/2020

ADDRESS:

11/F, CENTRE POINT, 181-185, GLOUCESTER ROAD,

WANCHAI, HONG KONG

PROJECT:

METHOD OF PERFORMANCE CHECK/ CALIBRATION:

Ref: APHA22nd ed 2130B

COMMENTS

It is certified that the item under performance check/calibration has been calibrated/checked by corresponding calibrated equipment in the laboratory.

Maximum Tolerance and calibration frequency stated in the report, unless otherwise stated, the internal acceptance criteria of FT Laboratories Ltd will be followed.

Scope of Test:	Turbidity	
Equipment Type:	Turbidimeter	
Brand Name:	Xin Rui	
Model No.:	WGZ-3B	
Serial No.:	1807077	
Equipment No.:		
Date of Calibration:	30/07/2020	

Remarks:

This is the Final Report. Results apply to sample(s) as submitted. All pages of this report have been checked and approved for release.

Certified By:

Ho Lai Sze

Senior Chemist

Issue Date:

31/07/2020

This report may not be reproduced except with prior written approval from FT Laboratories Ltd.

Form No.: HG022-002 Rev 0 20190101

Page 1 of 2



WORK ORDER:

22787053-G27A5301

DATE OF ISSUE:

31/07/2020

CLIENT:

LAM GEOTECHNICS LTD

Equipment Type:	Turbidimeter	
Brand Name:	Xin Rui	
Model No.:	WGZ-3B	
Serial No.:	1807077	
Equipment No.:		
Date of Calibration:	30/07/2020	
Date of next Calibation:	30/10/2020	
Lab I.D.:	H200216-01	

Parameters:

Turbidity

Method Ref: APHA 22nd ed. 2130B

Expected Reading (NTU)	Display Reading (NTU)	Tolerance	
0	0.00		
4	3.96	-1.0%	
10	9.97	-0.3%	
40	36.14	-9.7%	
100	99.66	-0.3%	
400	370	-7.4%	
1000	974	-2.6%	
	Tolerance Limit (±)	10%	

Remark: "Displayed Reading" presents the figures shown on item under calibration/checking regardless of equipment precision or significant figures.

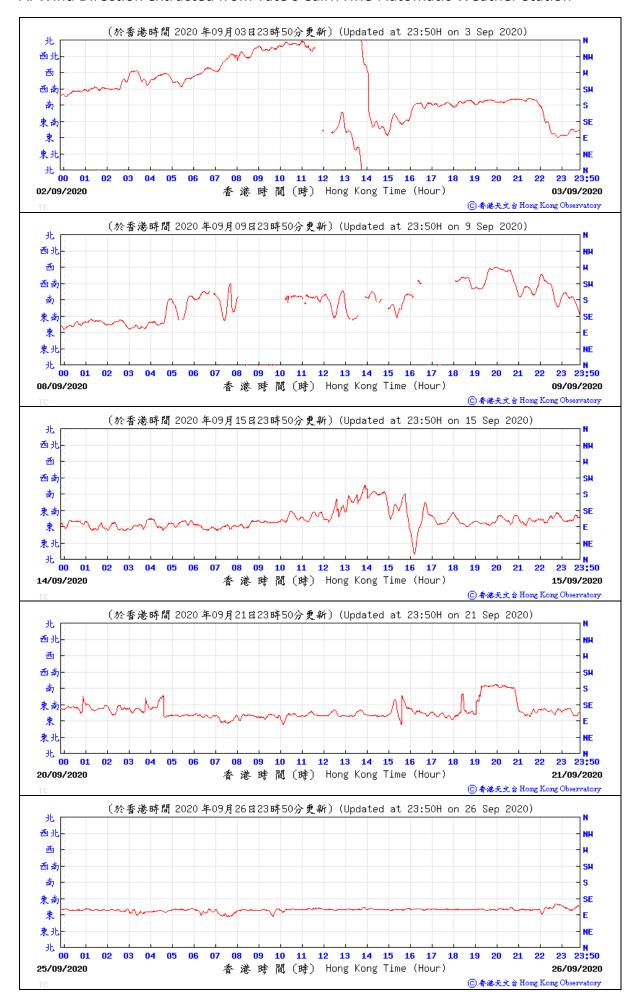
This report may not be reproduced except with prior written approval from FT Laboratories Ltd. Form No.: HG022-002 Rev 0 20190101



Appendix 4.3

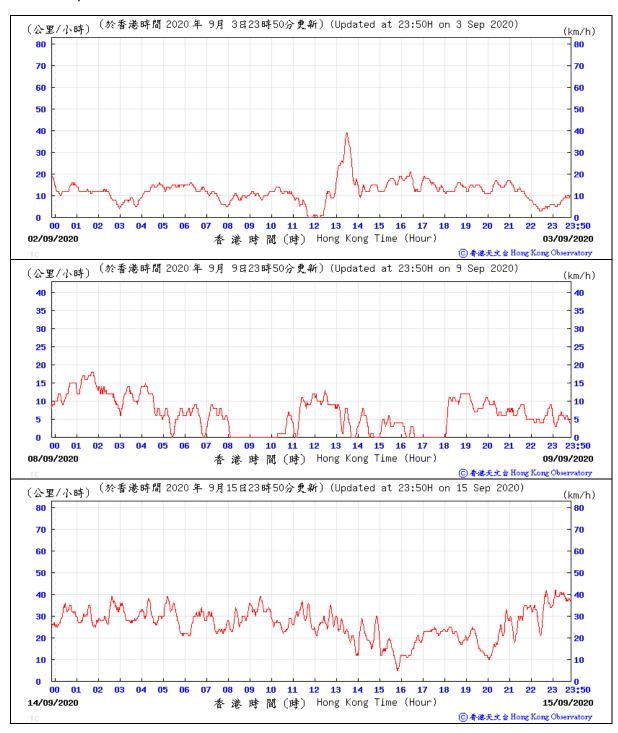
Wind data extracted from HKO Automatic Weather Station

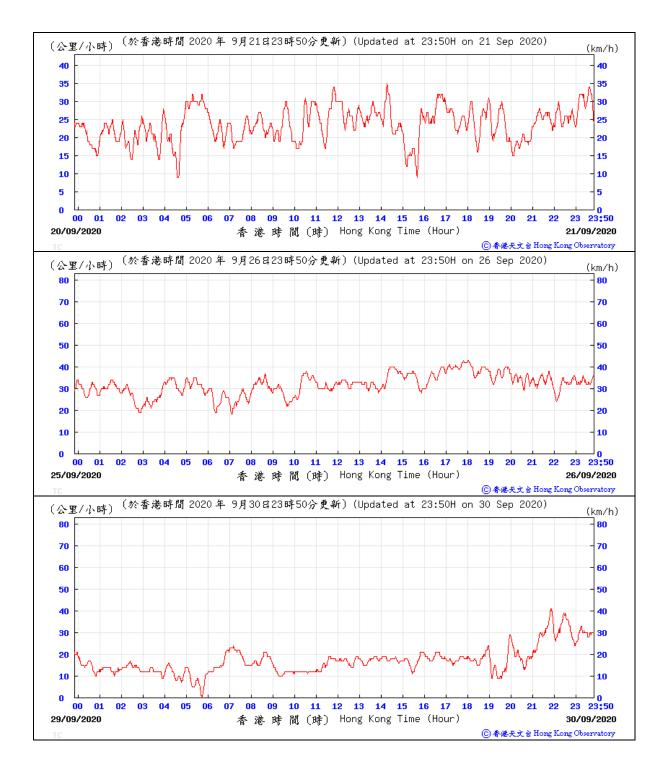
A. Wind Direction extracted from Tate's Cairn HKO Automatic Weather Station



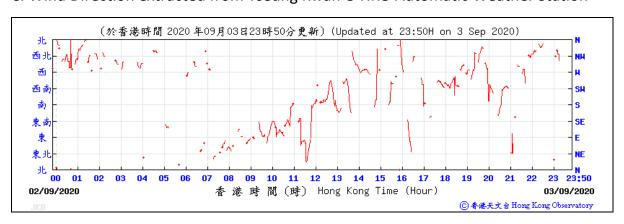


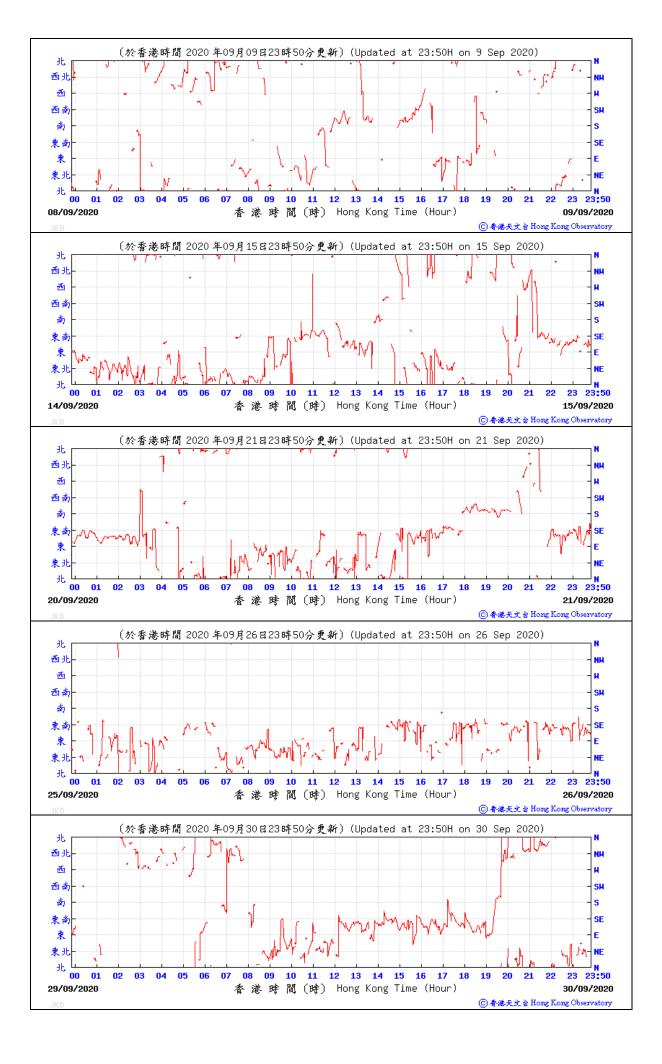
B. Wind Speed extracted from Tate's Cairn HKO Automatic Weather Station



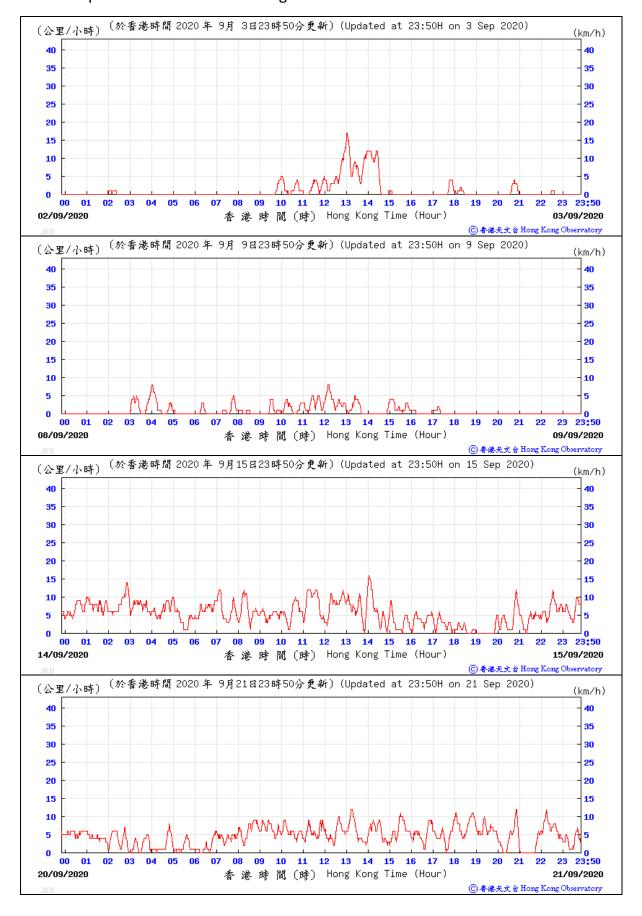


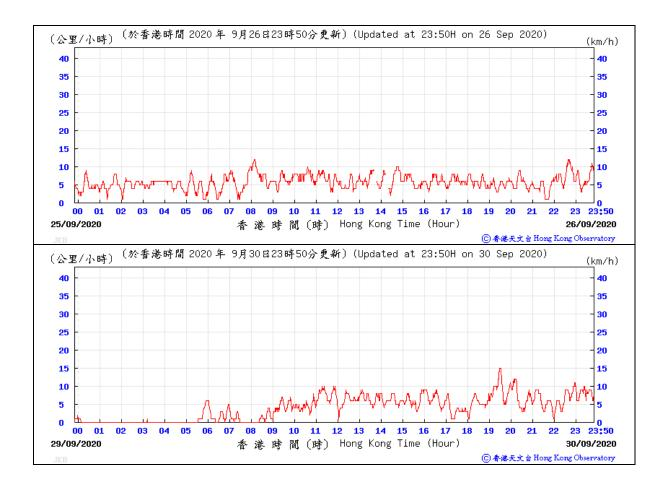
C. Wind Direction extracted from Tseung Kwan O HKO Automatic Weather Station





D. Wind Speed extracted from Tseung Kwan O HKO Automatic Weather Station







Appendix 5.1

Monitoring Schedules for Reporting Month



SERVICE CONTRACT NO. EDO/01/2017 ENVIRONMENTAL TEAM FOR DEVELOPMENT OF ANDERSON ROAD QUARRY SITE - ROAD IMPROVEMENT WORKS

Impact Water Quality, Air Quality and Noise Monitoring Schedule



Remark:

1. WQM: Water Quality Monitoring

AQM: Air Quality Monitoring

NM: Noise monitoring is scheduled at the beginning of each week

2. Monitoring Location:

Inland Water	Station	Description
	E	Upstream Control Station
0	F	Downstream Impact Station
Channelized nullah across the project site	AC1	Upstream Control Station
	AC2	Upstream Control Station
	AC3	Upstream Control Station
Ma Yau Tong Stream	Н	Upstream Control Station
ivia rau rong Stream	I	Downstream Impact Station

3. The interval between 2 sets of monitoring should not be less than 36 hours



Appendix 5.2

Noise Monitoring Results and Graphical Presentations



Day Time (0700 - 1900hrs on normal weekdays)

Location: NMC-01 - G/F, Kei Shun Special School

			Measur	ement Noi	se Level	Average Noise Level	Baseline Level	Construction Noise Level	Limit Level		
Date	Weather	Time	Leq	L10	L90	Leq	Leq	Leq	Leq		
			Unit	: dB(A), (5	-min)		Unit: dB(A), (30-min)				
		16:30	69.3	71.8	64.7						
		16:35	68.9	70.7	65.3						
7 Sep 2020	Fine	16:40	69.1	71.0	66.0	69	69.3	<baseline level<="" td=""><td>70</td></baseline>	70		
7 Gep 2020	1 1116	16:45	70.5	71.5	64.8	09	09.5	Chaseline Level	70		
		16:50	69.0	70.9	66.1						
		16:55	68.5	70.9	64.1						
		11:20	68.4	70.6	64.5						
		11:25	69.9	72.8	65.8		69.3	<baseline level<="" td=""><td rowspan="4">70</td></baseline>	70		
14 Sep 2020	Fine	11:30	68.7	70.7	64.1	69					
14 Oct 2020	11110	11:35	69.4	71.7	64.4						
		11:40	68.8	71.6	63.6						
		11:45	69.0	71.4	64.7						
		15:06	69.3	72.0	64.8			63			
		15:11	73.1	73.7	65.5				70		
22 Sep 2020	Fine	15:16	69.5	71.5	66.4	70	69.3				
22 Oop 2020	11110	15:21	69.2	72.0	64.9	10	05.5	03	70		
		15:26	68.4	70.9	63.7						
		15:31	69.6	71.5	66.5						
		11:06	69.2	71.3	65.3						
	11:11 68.6 71.0	64.2									
28 Sep 2020	Cloudy	11:16	68.6	71.0	64.4	69	69.3	<baseline level<="" td=""><td>70</td></baseline>	70		
20 00p 2020	Cibudy	11:21	69.3	71.6	65.4		55.5	Spaconillo Ecvol	, 0		
		11:26	68.3	70.5	65.0]					
	11:31	69.3	71.1	66.3		<u> </u>					



Day Time (0700 - 1900hrs on normal weekdays)

Location: NMC-02 - 3/F podium, Shun Lee Disciplined Services Quarters Block 6

			Measure	ement Noi	se Level	Average Noise Level	Baseline Level	Construction Noise Level	Limit Level
Date	Weather	Time	Leq	L10	L90	Leq	Leq	Leq	Leq
			Unit:	dB(A), (5	-min)		Unit:	dB(A), (30-min)	
		15:46	71.6	74.4	66.8				
		15:51	71.8	74.9	67.2				
7 Sep 2020	Fine	15:56	71.6	73.4	68.0	72	72.0	<baseline level<="" td=""><td>75</td></baseline>	75
7 Sep 2020	FILLE	16:01	71.5	73.9	67.5	12	72.0	<daseille level<="" p=""></daseille>	75
		16:06	70.4	72.5	65.5				
		16:11	72.2	75.1	66.9				
		10:32	72.4	74.9	66.2				
		10:37	70.3	72.7	65.4		72.0	60	75
14 Sep 2020	Fine	10:42	74.1	76.0	67.5	72			
14 Ocp 2020	Tille	10:47	72.8	74.8	68.2	12			
		10:52	70.9	73.2	67.0				
		10:57	72.1	74.1	68.7				
		13:28	71.8	74.2	67.8			<baseline level<="" td=""><td rowspan="3">75</td></baseline>	75
		13:33	70.8	73.1	67.0				
21 Sep 2020	Cloudy	13:38	71.6	73.9	68.3	72	72.0		
21 Ocp 2020	Oloudy	13:43	72.1	74.5	68.9	12	72.0	CDascille Level	73
		13:48	71.7	74.1	68.1				
		13:53	71.7	73.9	68.1				
		10:19	71.7	74.1	68.2				
		10:24	72.3	74.7	69.0				
28 Sep 2020	Cloudy	10:29	73.1	75.4	68.2	73	72.0	64	75
20 Oop 2020	Cioudy	10:34	73.5	75.4	66.1] "	72.0	"	75
		10:39	72.5	75.2	67.0]			
		10:44	72.3	75.3	67.8				



Day Time (0700 - 1900hrs on normal weekdays)

Location: NMC-03 - G/F, Sienna Garden Block 6

			Measure	ement Noi	se Level	Average Noise Level	Baseline Level	Construction Noise Level	Limit Level
Date	Weather	Time	Leq	L10	L90	Leq	Leq	Leq	Leq
			Unit:	Unit: dB(A), (5-min)			Unit:	dB(A), (30-min)	
		15:52	72.8	76.8	62.2				
		15:57	75.8	79.2	63.2				
8 Sep 2020	Cloudy	16:02	72.7	76.6	56.6	75	78.2	<baseline level<="" td=""><td>75</td></baseline>	75
6 Sep 2020	Cloudy	16:07	75.2	78.6	63.9	75	70.2	 	75
		16:12	74.8	79.0	60.7				
		16:17	75.1	78.9	59.5				
		15:38	74.1	77.6	60.8				
		15:43	74.4	78.4	61.7			<baseline level<="" td=""><td rowspan="2">75</td></baseline>	75
14 Sep 2020	Cloudy	15:48	75.0	78.3	62.8	75	78.2		
14 Sep 2020	Cloudy	15:53	74.9	78.2	60.8	- 75			75
		15:58	76.2	80.1	63.5				
		16:03	73.6	77.6	60.3				
		10:58	77.4	80.0	62.5			<baseline level<="" td=""><td></td></baseline>	
		11:03	75.6	79.0	61.5				75
21 Sep 2020	Cloudy	11:08	78.1	81.5	65.2	76	78.2		
21 Och 2020	Oloddy	11:13	73.5	77.2	61.2	70	70.2		
		11:18	77.4	80.2	64.2				
		11:23	74.8	78.6	59.8				
		15:23	74.7	76.9	67.0				
		15:28	75.1	78.4	64.1				
28 Sep 2020	Cloudy	15:33	74.5	77.2	66.7	75	78.2	<baseline level<="" td=""><td>75</td></baseline>	75
20 00p 2020	Cioday	15:38	75.6	78.7	66.6		70.2		,,
		15:43	75.5	78.0	68.5				
		15:48	77.0	79.7	67.3				



Day Time (0700 - 1900hrs on normal weekdays)

Location: NMC-04 - 3/F Podium, Po Tat Estate Tat Kai House

			Measur	ement Noi	se Level	Average Noise Level	Baseline Level	Construction Noise Level	Limit Level
Date	Weather	Time	Leq	L10	L90	Leq	Leq	Leq	Leq
			Unit: dB(A), (5-min)		-min)		Unit:	dB(A), (30-min)	•
		14:35	69.5	71.4	65.3				
		14:40	68.4	70.2	65.3				
7 Sep 2020	Fine	14:45	68.1	69.6	65.5	68	66.6	64	75
7 Gep 2020	1 1116	14:50	67.7	69.6	64.9	- 00	00.0	04	7.5
		14:55	68.2	70.4	64.6				
		15:00	68.6	70.6	64.7				
		13:44	68.9	72.1	64.2				
		13:49	66.0	68.3	63.2			49	75
14 Sep 2020	Fine	13:54	65.9	68.2	63.4	67	66.6		
14 Sep 2020	1 1116	13:59	66.1	68.7	63.4	67			
		14:04	65.6	67.0	63.8				
		14:09	66.6	69.0	63.8				
		14:07	65.6	66.8	63.9			<baseline level<="" td=""><td></td></baseline>	
		14:12	65.7	67.2	63.2				75
22 Sep 2020	Fine	14:17	64.3	65.1	63.3	66	66.6		
22 Ocp 2020	1 1116	14:22	66.6	64.3	62.4	- 00	00.0	CDasellile Level	7.5
		14:27	65.3	66.4	63.7				
		14:32	67.2	68.9	64.9				
		14:10	65.1	66.1	63.9				
		14:15	64.9	66.3	63.3				
28 Sep 2020	Cloudy	14:20	64.9	65.9	63.1	65	66.6	<baseline level<="" td=""><td>75</td></baseline>	75
26 Sep 2020	Cioudy	14:25	64.7	65.8	63.4	05	00.0	<baseline level<="" td=""><td>15</td></baseline>	15
		14:30	65.2	66.5	63.3	1			
ĺ		14:35	65.3	66.5	63.4	1			



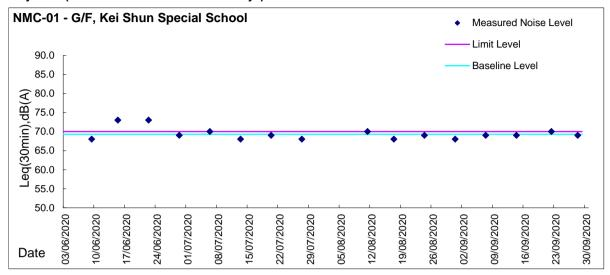
Day Time (0700 - 1900hrs on normal weekdays)

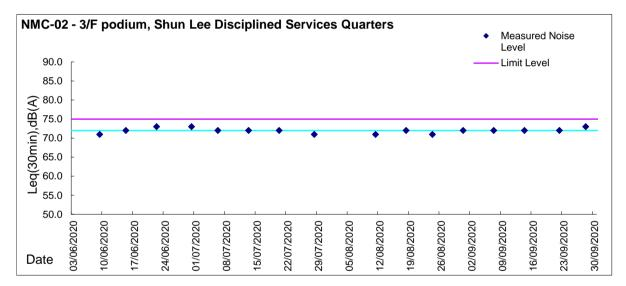
Location: NMC-05 - G/F, Hong Wah Court Block B Yee Hong House

			Measur	ement Noi	se Level	Average Noise Level	Baseline Level	Construction Noise Level	Limit Level
Date	Weather	Time	Leq	L10	L90	Leq	Leq	Leq	Leq
				dB(A), (5		1		dB(A), (30-min)	Loq
		13:51	72.0	74.0	64.6				
		13:56	73.6	75.2	68.6				
		14:01	74.5	76.4	72.0				
2 Sep 2020	Cloudy	14:06	73.5	75.2	71.1	73	61.8	72	75
		14:11	69.8	73.0	65.7				
		14:16	69.5	72.1	65.3				
		13:30	71.3	72.9	68.9				
		13:35	70.9	72.4	68.5				
		13:40	70.8	72.3	68.6				
7 Sep 2020	Fine	13:45	66.2	68.7	62.2	70	61.8	69	75
		13:50	68.5	71.6	63.1				
		13:55	66.5	69.1	60.9				
		13:22	62.4	64.3	60.0				
		13:27	71.2	74.7	63.1	1			
		13:32	71.1	73.1	68.5				
10 Sep 2020	Fine	13:37	71.1	74.5	68.6	71	61.8	70	75
		13:42	72.0	74.5	68.7				
		13:42	70.7	74.4	67.5				
		14:37	71.1	73.0	68.7				
		14:42	69.7	71.7	63.6				
				67.5			61.8	67	75
14 Sep 2020	Fine	14:47 14:52	65.2 66.3	69.2	61.7 62.1	68			
		14:57	67.3	70.0	62.9				
		15:02 15:40	66.0 67.3	68.5 70.0	61.4 63.3				
		15:45	70.9	72.2	69.1		61.8		
16 Sep 2020	Fine	15:50	71.7	72.9	70.1	70		70	75
		15:55	71.8	73.3	69.2				
		16:00	70.5	71.3	66.8				
		16:05 10:37	67.8 67.1	70.3 69.9	63.3 62.6				
		10:37		70.1	62.4				
			67.4					63	
22 Sep 2020	Fine	10:47	67.1	69.6	63.4	- 66	61.8		75
		10:52	65.1	67.7	60.9				
		10:57	62.0	64.0	58.5				
		11:02	61.9	63.8	59.1				
		10:19 10:24	68.3 69.7	69.2 71.3	67.1 63.9				
24 Sep 2020	Fine	10:29	67.4	68.7	63.2	- 68	61.8	67	75
		10:34	67.9	69.6	62.3				
		10:39 10:44	66.7 67.3	67.8 68.2	62.8				
		10:44	64.8	67.2	66.3 61.4				
			65.2	67.7					
		13:17			61.2				
28 Sep 2020	Cloudy	13:22	65.3	68.4	61.1	- 66	61.8	65	75
		13:27	66.0	68.2	62.3	-			
		13:32	69.3	71.9	64.6				
	 	13:37	66.1	68.7	62.2				
		18:01	76.8	79.9	70.4				
		18:06	77.6	80.3	65.2				
29 Sep 2020	Fine	18:11	74.4	78.5	63.6	. 74	61.8	73	75
		18:16	63.2	66.8	58.1				
		18:21	61.2	63.3	57.6				
	18:26	60.4	62.4	57.6					



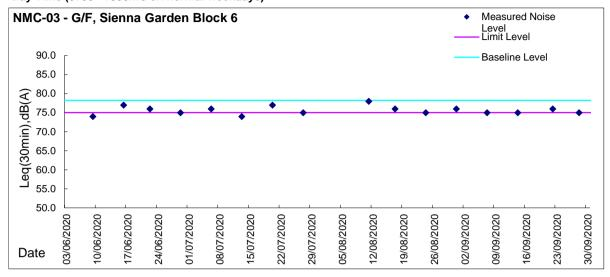
Graphic Presentation of Noise Monitoring Result Day Time (0700 - 1900hrs on normal weekdays)

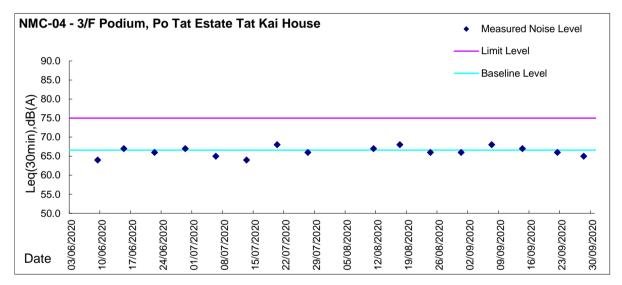






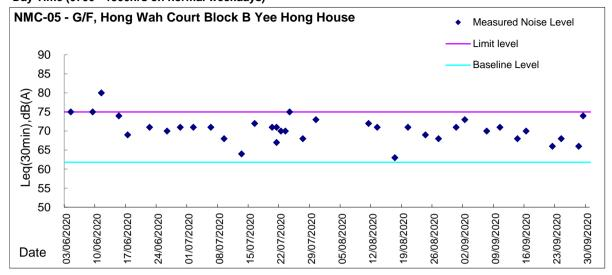
Graphic Presentation of Noise Monitoring Result Day Time (0700 - 1900hrs on normal weekdays)







Graphic Presentation of Noise Monitoring Result Day Time (0700 - 1900hrs on normal weekdays)





Appendix 5.3

Air Quality Monitoring Results and Graphical Presentations



Report on 1-hour TSP monitoring at NCWBR_AMS-1 - Shun Lee Fire Station

Action Level (μ g/m3) - 284.4 Limit Level (μ g/m3) - 500.0

Date	Weather Condition	Time	Mass Concentration (µg/m3)
03-Sep-20	Fine	8:38	87.7
03-Sep-20	Fine	9:39	76.4
03-Sep-20	Fine	10:40	79.1
09-Sep-20	Fine	9:49	29.4
09-Sep-20	Fine	10:50	25.0
09-Sep-20	Fine	13:00	24.7
15-Sep-20	Fine	8:25	88.5
15-Sep-20	Fine	9:26	110.6
15-Sep-20	Fine	10:27	96.4
21-Sep-20	Fine	09:42	30.5
21-Sep-20	Fine	10:43	35.0
21-Sep-20	Fine	13:00	35.2
26-Sep-20	Fine	08:01	59.2
26-Sep-20	Fine	09:02	62.2
26-Sep-20	Fine	10:03	41.6
30-Sep-20	Fine	08:28	17.1
30-Sep-20	Fine	09:29	13.0
30-Sep-20	Fine	10:30	13.0



Report on 1-hour TSP monitoring at NCWBR_AMS-2 - Shun Lee Estate Lee Hang House

Action Level (μ g/m3) - 282.4 Limit Level (μ g/m3) - 500.0

Date	Weather Condition	Time	Mass Concentration (µg/m3)
03-Sep-20	Fine	8:26	130.1
03-Sep-20	Fine	9:27	95.8
03-Sep-20	Fine	10:28	94.9
09-Sep-20	Fine	10:42	31.4
09-Sep-20	Fine	13:00	23.7
09-Sep-20	Fine	14:01	25.8
15-Sep-20	Fine	8:31	54.4
15-Sep-20	Fine	9:32	53.2
15-Sep-20	Fine	10:32	52.8
21-Sep-20	Fine	09:13	22.6
21-Sep-20	Fine	10:14	24.1
21-Sep-20	Fine	13:00	21.9
26-Sep-20	Fine	08:00	64.9
26-Sep-20	Fine	09:01	58.0
26-Sep-20	Fine	10:02	52.7
30-Sep-20	Fine	08:04	20.4
30-Sep-20	Fine	09:05	17.0
30-Sep-20	Fine	10:06	13.8



Report on 1-hour TSP monitoring at NCWBR_AMS-3 - Shun Lee Disciplined Services

287.9

Quarters (Block 6) Action Level (µg/m3) -Limit Level (µg/m3) -500.0

Date	Weather Condition	Time	Mass Concentration (µg/m3)
03-Sep-20	Fine	8:27	172.8
03-Sep-20	Fine	9:28	145.6
03-Sep-20	Fine	10:29	177.7
09-Sep-20	Fine	10:08	24.1
09-Sep-20	Fine	13:00	25.0
09-Sep-20	Fine	14:01	25.1
15-Sep-20	Fine	8:26	23.5
15-Sep-20	Fine	9:27	20.8
15-Sep-20	Fine	10:28	15.9
21-Sep-20	Fine	09:55	10.6
21-Sep-20	Fine	10:56	12.4
21-Sep-20	Fine	13:00	13.1
26-Sep-20	Fine	08:12	51.9
26-Sep-20	Fine	09:13	52.1
26-Sep-20	Fine	10:14	52.7
30-Sep-20	Fine	08:36	30.9
30-Sep-20	Fine	09:37	29.2
30-Sep-20	Fine	10:38	30.7



Report on 1-hour TSP monitoring at NCWBR_AMS-4 - Sienna Garden

 $\begin{array}{lll} \text{Action Level } (\mu g/m3) \text{ -} & 281.6 \\ \text{Limit Level } (\mu g/m3) \text{ -} & 500.0 \\ \end{array}$

Date	Weather Condition	Time	Mass Concentration (μg/m3)
03-Sep-20	Fine	8:40	107.1
03-Sep-20	Fine	9:41	103.7
03-Sep-20	Fine	10:42	142.3
09-Sep-20	Fine	10:23	13.1
09-Sep-20	Fine	13:00	8.0
09-Sep-20	Fine	14:01	8.0
15-Sep-20	Fine	8:43	47.0
15-Sep-20	Fine	9:44	40.9
15-Sep-20	Fine	10:45	40.1
21-Sep-20	Fine	11:00	29.4
21-Sep-20	Fine	13:00	39.9
21-Sep-20	Fine	14:01	51.3
26-Sep-20	Fine	08:08	92.2
26-Sep-20	Fine	09:09	85.0
26-Sep-20	Fine	10:10	85.2
30-Sep-20	Fine	08:00	10.3
30-Sep-20	Fine	09:01	17.8
30-Sep-20	Fine	10:02	38.2



Report on 1-hour TSP monitoring at NCWBR_AMS-5 - Shun Chi Court Shun Fung

House

Action Level (μg/m3) - 270.0 Limit Level (μg/m3) - 500.0

Date	Weather Condition	Time	Mass Concentration (µg/m3)
03-Sep-20	Fine	8:57	98.3
03-Sep-20	Fine	9:58	89.3
03-Sep-20	Fine	10:59	95.4
09-Sep-20	Fine	10:14	22.0
09-Sep-20	Fine	13:00	19.2
09-Sep-20	Fine	14:01	18.9
15-Sep-20	Fine	8:28	96.5
15-Sep-20	Fine	9:29	95.3
15-Sep-20	Fine	10:30	100.0
21-Sep-20	Fine	09:40	50.7
21-Sep-20	Fine	10:41	57.9
21-Sep-20	Fine	13:00	61.8
26-Sep-20	Fine	08:22	67.4
26-Sep-20	Fine	09:23	68.1
26-Sep-20	Fine	10:24	67.4
30-Sep-20	Fine	08:14	52.2
30-Sep-20	Fine	09:15	36.6
30-Sep-20	Fine	10:16	35.2



Report on 1-hour TSP monitoring at LTR_AMS-1 - St Edward's Catholic Primary School

Action Level (μ g/m3) - 272.1 Limit Level (μ g/m3) - 500.0

Date	Weather Condition	Time	Mass Concentration (µg/m3)
03-Sep-20	Fine	8:58	57.7
03-Sep-20	Fine	9:59	113.8
03-Sep-20	Fine	11:00	108.6
09-Sep-20	Fine	8:31	15.0
09-Sep-20	Fine	9:32	19.4
09-Sep-20	Fine	10:33	17.8
15-Sep-20	Fine	8:52	40.7
15-Sep-20	Fine	9:53	120.1
15-Sep-20	Fine	10:54	112.4
21-Sep-20	Fine	8:44	19.1
21-Sep-20	Fine	9:58	64.9
21-Sep-20	Fine	10:59	63.6
26-Sep-20	Fine	08:45	47.5
26-Sep-20	Fine	09:46	84.5
26-Sep-20	Fine	10:47	79.9
30-Sep-20	Fine	08:57	12.9
30-Sep-20	Fine	09:58	16.1
30-Sep-20	Fine	10:59	14.2



Report on 1-hour TSP monitoring at LTR_AMS-2 - Environmental Protection Department's Restored Landfill Site Office Action Level (μ g/m3) - 281.1 Limit Level (μ g/m3) - 500.0

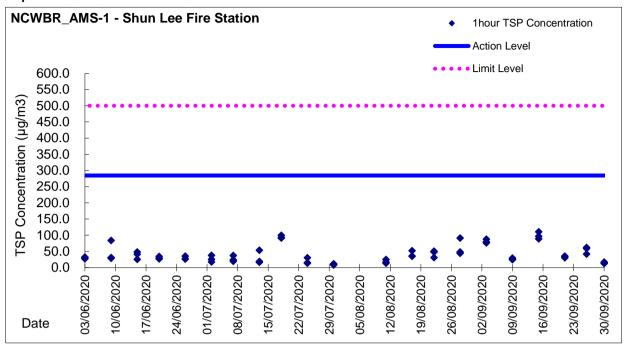
Date	Weather Condition	Time	Mass Concentration (µg/m3)
03-Sep-20	Fine	8:33	56.5
03-Sep-20	Fine	9:34	100.2
03-Sep-20	Fine	10:35	103.3
09-Sep-20	Fine	8:24	30.7
09-Sep-20	Fine	9:25	43.0
09-Sep-20	Fine	10:26	28.3
15-Sep-20	Fine	8:45	108.1
15-Sep-20	Fine	9:46	<u>291.9</u>
15-Sep-20	Fine	10:47	<u>367.2</u>
21-Sep-20	Fine	08:29	10.8
21-Sep-20	Fine	09:30	32.1
21-Sep-20	Fine	10:31	33.9
26-Sep-20	Fine	08:46	39.6
26-Sep-20	Fine	09:47	58.4
26-Sep-20	Fine	10:48	59.2
30-Sep-20	Fine	08:48	40.2
30-Sep-20	Fine	09:49	61.2
30-Sep-20	Fine	10:50	63.8

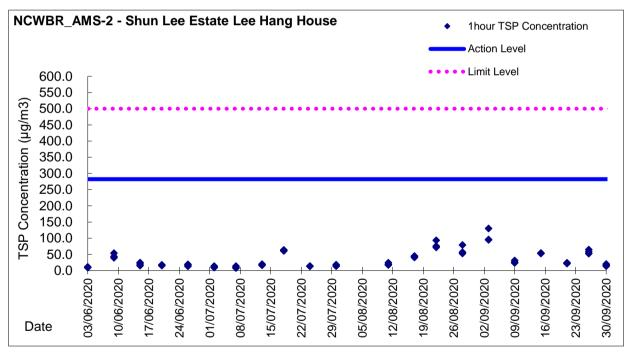


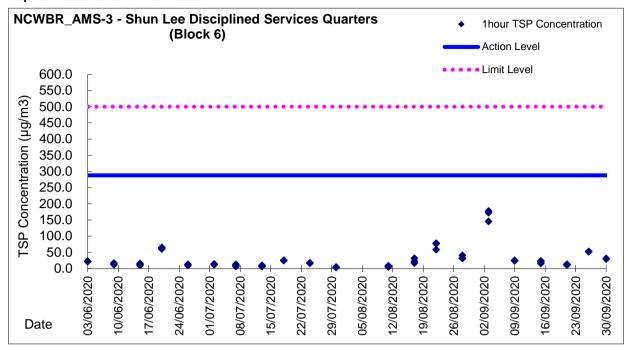
Report on 1-hour TSP monitoring at LTR_AMS-3 - Po Tat Estate Tat Kai House

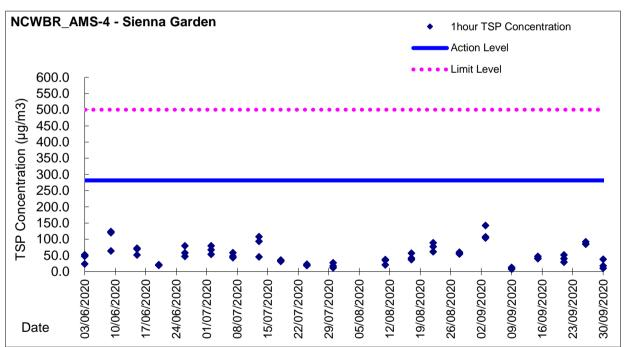
 $\begin{array}{lll} \text{Action Level } (\mu g/m3) \text{ -} & 285.1 \\ \text{Limit Level } (\mu g/m3) \text{ -} & 500.0 \\ \end{array}$

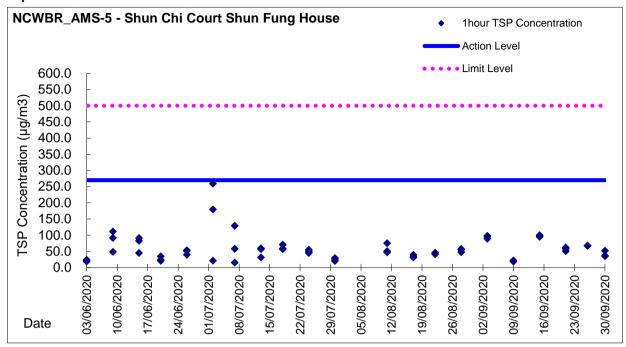
Date	Weather Condition	Time	Mass Concentration (µg/m3)
03-Sep-20	Fine	8:30	69.1
03-Sep-20	Fine	9:31	95.5
03-Sep-20	Fine	10:32	102.5
09-Sep-20	Fine	8:44	16.9
09-Sep-20	Fine	9:45	17.3
09-Sep-20	Fine	10:46	14.4
15-Sep-20	Fine	8:30	53.6
15-Sep-20	Fine	9:31	124.1
15-Sep-20	Fine	10:32	75.8
21-Sep-20	Fine	8:20	35.1
21-Sep-20	Fine	9:21	32.0
21-Sep-20	Fine	10:22	23.4
26-Sep-20	Fine	08:38	22.4
26-Sep-20	Fine	09:39	12.7
26-Sep-20	Fine	10:40	5.4
30-Sep-20	Fine	08:43	10.2
30-Sep-20	Fine	09:44	9.1
30-Sep-20	Fine	10:45	6.8

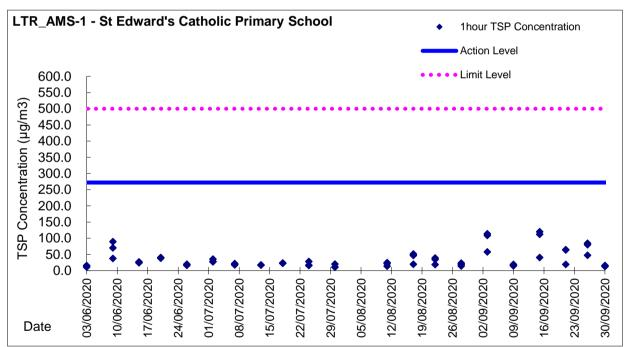


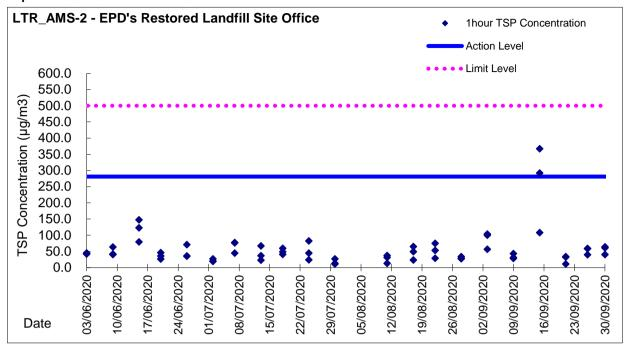


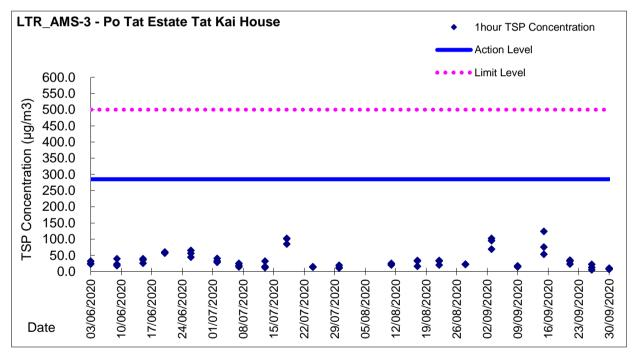














Appendix 5.4

Water Quality Monitoring Results and Graphical Presentations



Water Monitoring Result at Monitoring Station E - Channelized nullah across the Project site (Upstream Control Station)

Date	Time	Weater Condition	Sampling Depth	Wat	ter Temp	perature		pН			Salini	ty	С	O Satur	ation		DO mg/L			Turbid NTU		Suspend	led Solids
		Condition	m	Value Average		Average	Va	lue	Average	Va	lue	Average	Va	lue	Average	Va	lue	Average			Average	Value	Average
02/09/2020	14:00	Cloudy	Surface	27.60	27.60	28.05	6.97	6.97	6.96	0.03	0.03	0.03	99.4	100.6	100.18	7.80	7.81	7.82	33.43	31.09	32.41	21.5	21.75
	14:02	,		28.50	28.50		6.95	6.95		0.03	0.03		100.3	100.4		7.83	7.83	3	32.56	32.55		22	
04/09/2020	10:15	Cloudy	Surface	26.50	26.50	26.80	7.17	7.17	7.16	0.04	0.04	0.04	91.3	95.4	95.65	7.30	7.62	7.63	10.43	10.33	10.35	4.7	4.80
	10:17	·		27.10	27.10		7.14	7.14		0.04	0.04		98.2	97.7		7.82	7.79		10.31	10.31		4.9	
07/09/2020	09:12	Fine	Surface	25.50	25.50	25.45	7.15	7.15	7.14	0.02	0.02	0.03	101.3	101.7	100.53	8.26	8.28	8.21	13.24	13.24	13.24	4.4	4.35
	09:14			25.40	25.40		7.13	7.13		0.03	0.03		100.5	98.6		8.19	8.12		13.24	13.24		4.3	
09/09/2020	10:23	Fine	Surface	25.70	25.70	25.85	7.57	7.57	7.56	0.02	0.02	0.02	86.0	87.1	88.80	7.01	7.12	7.23	32.16	31.85	31.98	5	5.20
	10:25			26.00	26.00		7.54	7.54		0.02	0.02		90.0	92.1		7.32	7.48		31.91	32.01		5.4	
11/09/2020	14:20	Cloudy	Surface	26.10	26.10	26.10	8.30	8.30	8.30	0.02	0.02	0.02	102.8	103.3	103.20	8.33	8.38	8.36	8.83	8.86	8.85	3.9	3.75
	14:22			26.10	26.10		8.30	8.30		0.02	0.02		103.4	103.3		8.37	8.36		8.86	8.85		3.6	
14/09/2020	14:10	Fine	Surface	26.70	26.70	26.90	7.17	7.17	7.17	0.02	0.02	0.02	96.8	97.4	97.53	7.73	7.77	7.78	11.41	11.37	11.34	4	4.15
	09:11			27.10 25.30	27.10 25.30		7.16	7.16		0.02	0.02		97.7	98.2		7.79 8.25	7.82 8.17		11.30	11.27		4.3 5.7	
16/09/2020	09:13	Fine	Surface	25.70	25.70	25.50	7.79	7.79	7.53	0.03	0.03	0.03	100.8	100.0	100.68	8.23	8.23	8.22	11.39	11.32	11.44	5.6	5.65
	09:35			25.60	25.60		7.19	7.19		0.04	0.04		99.8	99.5		8.13	8.10		13.23	13.23		3.4	
18/09/2020	09:37	Cloudy	Surface	25.90	25.90	25.75	7.16	7.16	7.18	0.04	0.04	0.04	99.0	98.3	99.15	8.06	8.00	8.07	13.23	13.23	13.23	3.7	3.55
	11:15			26.00	26.00		7.05	7.05		0.03	0.03		98.4	99.8		7.96	8.05		15.63	15.63		4.2	
21/09/2020	11:17	Cloudy	Surface	26.50	26.50	26.25	7.06	7.06	7.06	0.03	0.03	0.03	98.9	99.8	99.23	8.07	8.06	8.04	15.63	15.63	15.63	4	4.10
	09:35			25.50	25.50		7.30	7.30		0.05	0.05		100.6	100.1		8.19	8.14		9.73	9.69		3.8	
23/09/2020	09:37	Fine	Surface	25.90	25.90	25.70	7.27	7.27	7.29	0.06	0.06	0.06	98.7	96.3	98.93	8.03	7.83	8.05	9.79	9.19	9.60	3.6	3.70
25/09/2020	14:10	Fine	Curtons	26.10	26.10	26.50	7.66	7.66	7.65	0.03	0.03	0.03	99.8	99.0	99.50	8.03	7.92	7.97	9.82	9.81	9.75	5.7	5.55
25/09/2020	14:12	Fine	Surface	26.90	26.90	20.50	7.63	7.63	7.00	0.03	0.03	0.03	99.3	99.9	99.50	7.94	7.98	7.97	9.69	9.69	9.75	5.4	5.55
28/09/2020	13:40	Cloudy	Surface	24.90	24.90	25.00	7.56	7.56	7.54	0.03	0.03	0.03	95.6	96.7	96.88	7.90	7.99	8.00	7.59	7.61	7.61	2.6	2.70
20/00/2020	13:42	Oloddy	Gundoo	25.10	25.10	20.00	7.51	7.51	7.04	0.03	0.03	0.00	97.7	97.5	30.00	8.07	8.05	0.00	7.62	7.63	7.01	2.8	2.70
30/09/2020	10:27	Fine	Surface	25.80	25.80	25.95	7.34	7.34	7.34	0.03	0.03	0.03	97.3	97.4	97.40	7.90	7.91	7.90	11.25	11.23	11.35	3.3	3.40
33,33,2020	10:29		54.1400	26.10	26.10	20.00	7.33	7.33		0.03	0.03	3.30	97.9	97.0	37.40	7.94	7.86		11.38	11.52		3.5	5. 10

Remarks

Single underline denotes exceedance over Action Level.

Double underline denotes exceedance over Limit Level.

Upstream Monitoring Station (Monitoring Station E) would be taken as control reference for exceedance investigation only.



Water Monitoring Result at Monitoring Station F - Channelized nullah across the Project site (Downstream Impact Station)

Date	Time	Weater Condition	Sampling Depth	Wat	ter Temp	perature		pН			Salini	ty	С	OO Satur	ation		DO ma/L			Turbid		Suspended Solids mg/L	
		Condition	m	Va	lue	Average	Va	lue	Average	Va	lue	Average	Va	lue	Average	Va	lue	Average	Va	alue	Average	Value	Average
02/09/2020	14:27	Cloudy	Surface	27.50	27.50	27.55	6.95	6.95	6.9	0.08	0.08	0.08	94.5	94.6	95.05	7.59	7.60	7.6	22.55	22.56	22.8	18.9	- <u>18.3</u>
	14:29	,		27.60	27.60		6.90	6.90		0.08	0.08		95.6	95.5		7.65	7.65		22.57	23.56		17.6	
04/09/2020	10:42	Cloudy	Surface	26.70	26.70	26.80	8.20	8.20	8.2	0.05	0.05	0.05	92.4	93.7	93.98	7.40	7.49	7.5	14.32	14.32	14.4	5.0	5.2
	10:44			26.90	26.90		8.15	8.15		0.05	0.05		94.8	95.0		7.56	7.59		14.26	14.57		5.4	
07/09/2020	09:40	Fine	Surface	25.40	25.40	25.45	7.32	7.32	7.3	0.05	0.05	0.05	92.9	92.3	92.70	7.61	7.57	7.6	9.56	9.63	9.6	5.0	4.9
	09:42			25.50	25.50		7.32	7.32		0.05	0.05		92.8	92.8		7.61	7.60		9.67	9.58		4.7	
09/09/2020	10:45	Fine	Surface	25.30	25.30	25.45	7.13	7.13	7.1	0.03	0.03	0.03	96.5	97.4	97.68	7.92	7.99	8.0	11.46	11.46	11.4	6.9	7.0
	10:47			25.60	25.60		7.14	7.14		0.03	0.03		98.3	98.5		8.05	8.06		11.41	11.31		7.0	<u> </u>
11/09/2020	14:35	Cloudy	Surface	26.10	26.10	26.15	8.91	8.91	<u>8.9</u>	0.05	0.05	0.05	104.3	104.4	104.30	8.43	8.44	8.4	112.40	1	<u>112.1</u>	128.0	<u>126.5</u>
	14:37			26.20	26.20		8.92	8.92		0.05	0.05		104.2	104.3		8.43	8.43		112.00	1		125.0	
14/09/2020	14:42	Fine	Surface	25.80	25.80	25.95	7.55	7.55	7.6	0.04	0.04	0.04	93.9	96.1	96.38	7.63	7.81	7.8	13.29	13.26	13.3	9.8	10.0
	14:44			26.10	26.10		7.56	7.56		0.04	0.04		97.7	97.8		7.93	7.94		13.25	13.24		10.2	
16/09/2020	09:40	Fine	Surface	25.90	25.90	25.90	7.30	7.30	7.3	0.03	0.03	0.03	96.0	92.1	94.55	7.81	7.89	7.9	23.53	23.47	23.5	28.7	29.0
	09:42			25.90	25.90		7.29	7.29		0.03	0.03		92.5	97.6		7.92	7.93		23.45	23.44		29.3	
18/09/2020	10:00	Cloudy	Surface	25.90	25.90 25.70	25.80	8.30	8.30	8.3	0.04	0.04	0.04	95.0 97.2	97.3 96.1	96.40	7.70	7.89	7.8	127.80 127.80	127.90 127.80	<u>127.8</u>	351.0 348.0	<u>349.5</u>
	11:35			26.00	26.00		8.66	8.66		0.04	0.04		98.2	98.5		7.92	7.79		852.20			872.0	
21/09/2020	11:37	Cloudy	Surface	26.30	26.30	26.15	8.82	8.82	<u>8.7</u>	0.05	0.05	0.05	98.4	97.0	98.03	7.95	7.84	7.9	845.50	1	<u>847.4</u>	881.0	<u>876.5</u>
	10:05			25.60	25.60		7.61	7.61		0.04	0.04		91.7	96.8		7.47	7.88		22.07	21.78		23.1	
23/09/2020	10:07	Fine	Surface	25.90	25.90	25.75	7.60	7.60	7.6	0.04	0.04	0.04	99.2	99.1	96.70	8.07	8.06	7.9	21.61	21.38	21.7	22.6	22.9
	14:35			25.50	25.50		8.11	8.11		0.04	0.04		83.0	94.1		6.77	7.64		19.28	19.25		68.8	
25/09/2020	14:37	Fine	Surface	25.90	25.90	25.70	8.05	8.05	8.1	0.04	0.04	0.04	95.9	95.4	92.10	7.81	7.76	7.5	21.22	21.35	20.3	67.0	<u>67.9</u>
	14:05			25.00	25.00		7.47	7.47		0.05	0.05		88.1	91.0		7.28	7.52		11.73	11.72		25.4	
28/09/2020	14:07	Cloudy	Surface	25.00	25.00	25.00	7.47	7.47	7.5	0.05	0.05	0.05	94.5	93.4	91.75	7.81	7.71	7.6	11.71	11.70	11.7	25.2	<u>25.3</u>
	10:55			26.00	26.00		7.68	7.68		0.09	0.09		95.0	95.3		7.70	7.73		9.35	9.30		9.8	
30/09/2020	10:57	Fine	Surface	26.10	26.10	26.05	7.68	7.68	7.7	0.09	0.09	0.09	95.3	94.4	95.00	7.73	7.65	7.7	9.29	9.34	9.3	10.2	10.0

Remarks:

Single underline denotes exceedance over Action Level.

Double underline denotes exceedance over Limit Level.



Water Monitoring Result at Monitoring Station H - Ma Yau Tong Stream (Upstream Control Station)

Date	Time	Weater	Sampling Depth	Wat	er Temp	perature		pН			Salini	ty	D	O Satur	ation		DO			Turbidit		ed Solids	
Date		Condition	m	Va	lue	Average	Va	lue -	Average	Va	ppt lue	Average	Va	lue %	Average	Va	mg/L lue	Average	Va	NTU alue	Average	Value	g/L Average
02/09/2020	16:00	Cloudy	Surface	28.30	28.30	28.40	7.77	7.77	7.8	0.18	0.18	0.18	83.1	92.6	90.95	6.46	7.29	7.1	395.40	398.40	396.0	304.0	306.0
	16:02	,		28.50	28.50		7.78	7.78		0.18	0.18		94.1	94.0		7.31	7.30		398.20	391.80		308.0	
04/09/2020	09:30	Cloudy	Surface	27.60	27.60	27.70	7.66	7.66	7.7	0.51	0.51	0.51	78.2	81.9	81.38	7.40	7.49	7.5	7.00	7.01	7.0	4.5	4.6
	09:32			27.80	27.80		7.66	7.66		0.51	0.51		82.1	83.3		7.56	7.59		7.01	7.00		4.6	
07/09/2020	11:05	Fine	Surface	26.70	26.70	26.80	7.61	7.61	7.6	0.13	0.13	0.13	95.6	96.2	96.18	7.63	7.68	7.7	85.96	86.10	86.0	77.6	73.7
	11:07			26.90	26.90		7.65	7.65		0.13	0.13		96.6	96.3		7.71	7.68		85.96	85.85		69.8	
09/09/2020	10:00	Fine	Surface	26.40	26.40	26.55	8.41	8.41	8.4	0.11	0.11	0.11	95.9	101.3	100.35	7.71	8.13	8.1	163.60	162.40	162.2	128.0	128.5
00/00/2020	10:02		Cunado	26.70	26.70	20.00	8.40	8.40	0	0.11	0.11	0.11	102.1	102.1	100.00	8.19	8.19	0.1	161.50	161.10	102.2	129.0	120.0
11/09/2020	15:25	Cloudy	Surface	27.40	27.40	27.40	8.09	8.09	8.1	0.24	0.24	0.24	103.6	104.1	103.93	8.20	8.23	8.2	32.63	32.64	32.7	33.6	33.9
	15:27			27.40	27.40		8.09	8.09		0.24	0.24	Ţ. <u></u> .	104.0	104.0		8.22	8.22		32.65	32.68	V	34.2	
14/09/2020	15:25	Fine	Surface	27.40	27.40	27.45	7.45	7.45	7.5	0.21	0.21	0.21	102.3	101.1	100.33	8.08	7.98	7.9	5.80	5.80	5.9	4.2	4.4
1 1/00/2020	15:27		Cunado	27.50	27.50	277.10	7.47	7.47	7.0	0.21	0.21	0.21	99.5	98.4	100.00	7.84	7.76	7.0	5.90	5.96	0.0	4.6	
16/09/2020	10:28	Fine	Surface	26.70	26.70	26.80	7.58	7.58	7.6	0.15	0.05	0.13	97.0	99.7	98.80	7.75	7.96	7.9	43.92	44.18	44.1	32.7	32.4
10/00/2020	10:30		Cunado	26.90	26.90	20.00	7.58	7.58	7.10	0.15	0.15	0.10	99.1	99.4	00.00	7.91	7.93	7.0	44.54	43.89		32.0	02.1
18/09/2020	10:43	Cloudy	Surface	26.60	26.60	26.75	7.76	7.76	7.8	0.14	0.14	0.09	97.0	98.0	97.80	7.77	7.89	7.8	60.32	60.29	60.3	62.1	60.7
10/00/2020	10:45	Cicacy	Cunado	26.90	26.90	20.10	7.76	7.76	7.10	0.04	0.04	0.00	98.8	97.4	01.00	7.90	7.79	7.0	60.28	60.31	00.0	59.2	00.7
21/09/2020	10:35	Cloudy	Surface	26.40	26.40	26.55	7.87	7.87	7.8	0.20	0.20	0.20	89.9	92.5	93.03	7.22	7.42	7.5	62.77	62.98	63.0	51.7	51.2
	10:37			26.70	26.70		7.67	7.67		0.20	0.20	71	95.5	94.2		7.68	7.55		63.07	63.12		50.7	J
23/09/2020	10:45	Fine	Surface	26.60	26.60	26.70	8.38	8.38	8.4	0.18	0.18	0.18	91.7	96.9	96.78	7.35	7.75	7.7	1186.00	1184.00	1184.5	1440.0	1430.0
	10:47			26.80	26.80		8.38	8.38		0.18	0.18		99.0	99.5		7.91	7.95		1184.00	1184.00		1420.0	
25/09/2020	15:00	Fine	Surface	26.70	26.70	26.80	7.54	7.54	7.5	0.20	0.20	0.20	95.1	95.8	96.15	7.60	7.65	7.7	3.46	3.46	3.5	2.4	2.3
20,00,2020	15:02		Canado	26.90	26.90	20.00	7.54	7.54		0.20	0.20	0.20	97.1	96.6		7.75	7.71		3.45	3.43	0.0	2.2	2.0
28/09/2020	14:20	Cloudy	Surface	25.30	25.30	25.35	7.34	7.34	7.3	0.28	0.28	0.28	92.5	94.9	94.25	7.60	7.79	7.7	9.30	9.16	9.2	4.4	4.6
	14:22	,		25.40	25.40		7.34	7.34		0.28	0.28		95.1	94.5		7.80	7.75		9.23	9.01		4.8	
30/09/2020	10:05	Fine	Surface	26.60	26.60	26.75	7.91	7.91	7.9	0.29	0.29	0.29	90.7	91.3	91.03	7.26	7.30	7.3	27.15	26.76	26.6	8.9	9.0
00,00,2020	10:07		Canaco	26.90	26.90	200	7.91	7.91	7.10	0.29	0.29	5.25	91	91.1	000	7.27	7.28		26.47	26.19	20.0	9.1	0.0

Remarks

Single underline denotes exceedance over Action Level.

Double underline denotes exceedance over Limit Level.

Upstream Monitoring Station (Monitoring Station H) would be taken as control reference for exceedance investigation only.



Water Monitoring Result at Monitoring Station I - Ma Yau Tong Stream (Downstream Impact Station)

Date	Time	Weater Condition	Sampling Depth	Wat	ter Temp	erature		pН			Salini	ty	С	O Satur	ation		DO mg/L			Turbid NTU		Suspend	ded Solids
		Condition	m	Va	lue	Average	Va	lue	Average	Va	lue	Average	Va	lue	Average	Va	alue Average				Average	Value	Average
02/09/2020	16:15	Cloudy	Surface	28.50	28.50	28.60	7.80	7.80	7.8	0.17	0.17	0.17	88.0	89.0	89.60	6.81	6.89	6.9	195.20	195.10	194.7	250.0	252.0
	16:17			28.70	28.70		7.80	7.80		0.17	0.17		90.5	90.9		7.00	7.04		194.80	193.80		254.0	
04/09/2020	09:03	Cloudy	Surface	28.30	28.30	28.40	7.73	7.73	7.7	0.44	0.44	0.44	88.0	92.1	91.25	6.83	7.15	7.1	6.52	6.51	6.5	3.1	3.0
	09:05			28.50	28.50		7.73	7.73		0.44	0.44		91.9	93.0		7.12	7.20		6.50	6.50		2.9	
07/09/2020	11:25	Fine	Surface	27.20	27.20	27.35	7.80	7.80	7.8	0.12	0.12	0.12	88.7	89.8	90.70	7.02	7.11	7.2	55.82	55.93	55.9	34.0	34.0
	11:27			27.50	27.50		7.78	7.78		0.12	0.12		91.3	93.0		7.22	7.35		55.44	56.35		34.0	
09/09/2020	09:07	Fine	Surface	26.20	26.20	26.35	7.74	7.74	7.7	0.10	0.10	0.10	102.7	103.0	102.30	8.27	8.29	8.2	72.01	72.00	71.9	44.8	45.0
	09:09			26.50	26.50		7.72	7.72		0.10	0.10		102.4	101.1		8.23	8.13		71.85	71.87		45.1	
11/09/2020	15:45	Cloudy	Surface	27.60	27.60	27.60	8.04	8.04	8.0	0.21	0.21	0.21	98.7	98.4	98.53	8.02	8.00	8.0	25.73	25.76	25.7	33.1	33.4
	15:47			27.60	27.60		8.05	8.05		0.21	0.21		98.4	98.6		8.00	8.01		25.74	25.74		33.7	
14/09/2020	15:50	Fine	Surface	27.60	27.60	27.70	7.73	7.73	7.7	0.09	0.09	0.14	91.9	94.0	94.13	7.22	7.39	7.4	5.05	5.12	5.1	2.2	2.3
	15:52			27.80	27.80		7.73	7.73		0.19	0.19		94.9	95.7		7.45	7.52		5.09	5.08		2.4	
16/09/2020	10:50	Fine	Surface	27.50	27.50	27.60	7.80	7.80	7.9	0.56	0.56	0.56	92.1	94.8	94.83	7.24	7.45	7.5	30.17	30.14	30.1	17.2	16.9
	10:52			27.70	27.70		7.93 7.80	7.93		0.56	0.56		96.3 95.4	96.1		7.57 7.58	7.55 7.75		30.11	29.89		16.6 37.6	
18/09/2020	11:07	Cloudy	Surface	27.20	27.20	27.10	7.80	7.80	7.8	0.13	0.13	0.13	97.4	97.8	96.93	7.73	7.72	7.7	33.51	33.31	33.4	35.6	36.6
	10:00			27.10	27.10		7.71	7.71		0.16	0.16		98.0	98.7		7.79	7.88		26.10	26.12		15.1	
21/09/2020	10:02	Cloudy	Surface	27.20	27.20	27.15	7.70	7.70	7.7	0.16	0.16	0.16	96.4	97.4	97.63	7.66	7.74	7.8	26.09	26.07	26.1	14.6	14.9
	11:25			28.30	28.30		8.11	8.11		0.16	0.16		105.3	103.5		8.19	8.05		470.90	470.90		408.0	
23/09/2020	11:27	Fine	Surface	28.40	28.40	28.35	8.11	8.11	8.1	0.16	0.16	0.16	102.2	100.4	102.85	7.94	7.80	8.0	470.90		<u>470.9</u>	400.0	<u>404.0</u>
	15:20			27.00	27.00		7.75	7.75		0.18	0.18		91.6	92.5		7.29	7.35		7.20	7.18		3.1	
25/09/2020	15:22	Fine	Surface	27.20	27.20	27.10	7.76	7.76	7.8	0.18	0.18	0.18	95.3	95.9	93.83	7.58	7.62	7.5	7.09	7.08	7.1	3.6	3.4
	14:50			26.10	26.10		7.73	7.73		0.26	0.26		93.8	93.3		7.58	7.53		42.02	41.72		95.6	—
28/09/2020	14:52	Cloudy	Surface	26.20	26.20	26.15	7.74	7.74	7.7	0.26	0.26	0.26	94.4	94.1	93.90	7.62	7.60	7.6	41.43	41.24	41.6	94.3	95.0
20/00/2000	09:43	F:	0	27.00	27.00	07.05	8.12	8.12	0.1	0.52	0.52	0.50	96.6	99.2	07.00	7.65	7.85	7.7	61.38	61.38	04.1	64.0	00.7
30/09/2020	9:45	Fine	Surface	27.50	27.50	27.25	8.11	8.11	8.1	0.54	0.54	0.53	97.6	97.9	97.83	7.7	7.72	7.7	61.38	61.38	61.4	63.4	63.7



Water Monitoring Result at Monitoring Station AC1 - Channelized nullah across the Project site (Upstream Reference Station)

Date	Time	Weater Condition	Sampling Depth	Wat	ter Temp	perature		pH -			Salini ppt	ty	Е	O Satur	ation		DO mg/L			Turbid NTU	ity	Suspend	led Solids g/L
			m	Va	lue	Average	Va	lue	Average	Va	lue	Average	Va	llue	Average	Va	lue	Average	Va	lue	Average	Value	Average
02/09/2020	-	Cloudy	-	-	-		-	-	-	-	-	-	-	-	-	-	-	-	-	-	-	-	_
04/09/2020	-	Cloudy	-	-	-	-	-	-	-	-	-	-	-	-	-	-	-	-	-	-	-	-	-
07/09/2020	-	Fine	-	-	-	-	-	-	-	-	-	-	-	-	-		-	-	-	-	-	-	-
09/09/2020	-	Fine	-	-	-	-	-	-	_	-	-	-	-	-	-	-	-	-	-	-	-	-	
11/09/2020	-	Cloudy	-	-	-	-	-	-	-	-	-	-	-	-	-	-	-	-	-	-	-	-	
14/09/2020	-	- Fine	-	-	-	-	-	-	-	-	-	-	-	-	-	-	-	-	-	-	-	-	
16/09/2020	-	- Fine	-	-	-	-	-	-	-	-	-	-	-	-	-	-	-	-	-	-	-	-	
18/09/2020	-	Cloudy	-	-	-	-	-	-	-	-	-	-	-	-	-	-	-	-	-	-	-	-	-
21/09/2020	-	Cloudy	-	-	-	-	-	-	-	-	-	-	-	-	-	-	-	-	-	-	-	-	
23/09/2020	-	Fine	-	-	-	-	-	-	-		-	-	-	-	-		-	-		-	-		-
25/09/2020	-	- Fine	-	-	-	_	-	-	-	-	-	-	-	-	-	-	-	-	-	-	-	-	-
28/09/2020	-	Cloudy	-	-	-	-	-	-	-	-	-	-	-	-	-	-	-	-	-	-	-	-	-
30/09/2020	-	- Fine	-	-	-	-	-	-	-	-	-	-	-	-	-	-	-	-	-	-	-	-	-
00/01/1900	-	Rainy	-	-	-	-	-	-	_	-	-	-	-	-	-	-	-	-	-	-	-	-	-

Remarks:



Water Monitoring Result at Monitoring Station AC2 - Channelized nullah across the Project site (Upstream Reference Station)

Date	Time	Weater Condition	Sampling Depth	Wat	er Temp °C	erature		pH -			Salinit	ty	С	OO Satur %	ation		DO mg/L			Turbidity NTU		Suspend	led Solids g/L
			m	Va	lue	Average	Va	lue	Average	Va	lue	Average	Va	alue	Average	Va	lue	Average	Va	lue	Average	Value	Average
02/09/2020	14:10	Cloudy	Surface	27.00	27.00	27.15	6.80	6.80	6.8	0.06	0.06	0.06	86.7	92.2	92.53	6.90	7.32	7.4	28.37	28.19	28.1	28.8	28.2
	14:12			27.30	27.30		6.85	6.85		0.06	0.06		95.0	96.2		7.55	7.63		28.00	27.92		27.5	
04/09/2020	10:25	Cloudy	Surface	26.50	26.50	26.65	7.58	7.58	7.6	0.06	0.06	0.06	85.1	88.0	89.10	6.83	7.05	7.1	5.51	5.40	5.4	14.2	14.5
	10:27		I	26.80	26.80		7.59	7.59		0.06	0.06		91.0	92.3		7.29	7.38		5.40	5.40		14.8	
07/09/2020	09:20	Fine	Surface	25.30	25.30	25.40	7.15	7.15	7.1	0.05	0.05	0.05	89.0	91.3	91.38	7.30	7.49	7.5	6.16	6.17	6.2	5	4.8
	09:22			25.50	25.50		7.07	7.07		0.05	0.05		92.4	92.8		7.58	7.60		6.18	6.18		4.6	
09/09/2020	10:32	Fine	Surface	25.70	25.70	25.75	7.69	7.69	7.7	0.05	0.05	0.05	102.5	101.7	101.58	8.35	8.28	8.3	11.22	11.19	11.2	6.7	6.9
	10:34			25.80	25.80		7.69	7.69		0.05	0.05		101.3	100.8		8.25	8.21		11.14	11.11		7.0	
11/09/2020	14:45	Cloudy	Surface	25.70	25.70	25.70	7.97	7.97	8.0	0.05	0.05	0.05	108.3	108.5	108.23	8.81	8.82	8.8	10.66	10.82	10.7	11.5	8.5
	14:47			25.70	25.70		7.98	7.98		0.05	0.05		108.0	108.1		8.79	8.80		10.76	10.71		5.5	
14/09/2020	14:30	Fine	Surface	25.50	25.50	25.75	7.76	7.76	7.8	0.04	0.04	0.04	92.8	95.6	95.08	7.56	7.78	7.7	9.01	9.00	9.0	2.9	3.1
	14:32			26.00	26.00		7.76	7.76		0.04	0.04		95.6	96.3		7.78	7.83		9.00	9.01		3.2	
16/09/2020	09:25	Fine	Surface	25.30	25.30	25.45	7.22	7.22	7.2	0.05	0.05	0.05	96.6	96.7	97.39	7.88	7.92	8.0	5.85	5.84	5.8	5.6	5.4
	09:27			25.60	25.60		7.22	7.22		0.05	0.05		98.1	98.2		8.03	8.04		5.81	5.79		5.1	
18/09/2020	09:44	Cloudy	Surface	25.20	25.20	25.30	7.37	7.37	7.4	0.05	0.05	0.05	102.6	101.8	100.38	8.38	8.31	8.2	16.57	16.57	16.6	7.6	7.8
	09:46			25.40	25.40		7.39	7.38		0.05	0.05		99.0	98.1		8.08	8.01		16.57	16.57		7.9	
21/09/2020	11:25	Cloudy	Surface	25.30	25.30	25.45	7.31	7.31	7.4	0.04	0.04	0.04	96.3	98.1	97.10	7.92	8.02	8.0	5.66	5.58	5.6	3.2	3.4
	11:27			25.60	25.60		7.43	7.43		0.04	0.04		97.1	96.9		7.94	7.92		5.56	5.55		3.5	
23/09/2020	09:47	Fine	Surface	24.80	24.80	24.80	7.58	7.58	7.5	0.04	0.04	0.04	86.4	85.1	85.60	7.06	7.06	7.1	5.78	5.76	5.4	2.8	2.7
	09:49			24.80	24.80		7.33	7.32		0.04	0.04		85.4	85.5		7.08	7.07		4.86	5.01		2.6	
25/09/2020	14:15	Fine	Surface	24.90	24.90	25.15	7.46	7.46	7.5	0.04	0.04	0.04	97.3	98.7	98.08	8.01	8.12	8.1	5.52	5.40	5.4	3.4	3.4
	14:17		<u> </u>	25.40	25.40		7.47	7.47		0.04	0.04		98.3	98.0		8.09	8.05		5.38	5.39		3.3	
28/09/2020	13:46	Cloudy	Surface	24.40	24.40	24.50	7.20	7.20	7.2	0.05	0.05	0.05	86.8	95.6	94.15	7.74	7.97	8.0	5.19	5.30	5.2	4.6	4.8
	13:48		<u> </u>	24.60	24.60		7.20	7.20		0.05	0.05		97.0	97.2		8.08	8.10		5.24	5.19		5	
30/09/2020	10:35	Fine	Surface	25.50	25.50	25.60	7.47	7.47	7.5	0.05	0.05	0.05	95.0	97.7	97.10	7.77	7.97	7.9	7.59	7.59	7.6	6.5	6.7
	10:37			25.70	25.70		7.48	7.48		0.05	0.05		97.8	97.9		7.99	7.99		7.57	7.56		6.8	

Remarks:

Upstream Monitoring Station (Monitoring Station AC2) would be taken as reference for exceedance investigation only.

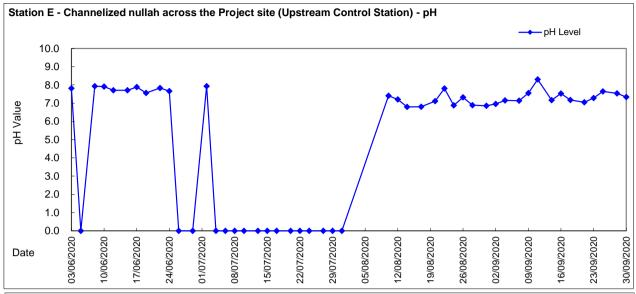


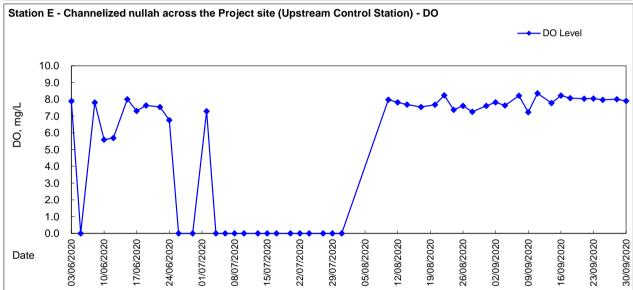
Water Monitoring Result at Monitoring Station AC3 - Channelized nullah across the Project site (Upstream Reference Station)

Date	Time	Weater Condition	Sampling Depth	Wat	ter Temp	erature		pH -			Salinit	ty	С	OO Satur	ation		DO mg/L			Turbid NTU			ded Solids g/L
			m	Va	alue	Average	Va	llue	Average	Va	lue	Average	Va	llue	Average	Va	lue	Average	Va	alue	Average	Value	Average
02/09/2020	14:20	Cloudy	Surface	27.50	27.50	27.60	7.10	7.10	7.1	0.06	0.06	0.06	82.9	83.5	83.88	6.52	6.57	6.6	15.55	15.57	15.6	48.4	47.7
	14:20			27.70	27.70		7.05	7.05		0.06	0.06		84.5	84.6		6.66	6.67		15.58	15.60		47	
04/09/2020	10:35	Cloudy	Surface	27.90	27.90	27.75	8.12	8.12	8.1	0.18	0.18	0.18	99.0	98.2	98.08	7.81	7.74	7.7	43.25	43.21	42.2	166	168.0
	10:37			27.60	27.60		8.08	8.08		0.18	0.18		97.7	97.4		7.71	7.68		42.15	40.15		170	
07/09/2020	09:30	Fine	Surface	25.90	25.90	25.95	7.52	7.52	7.5	0.05	0.05	0.05	105.6	100.6	101.33	8.57	8.16	8.2	7.92	7.82	7.8	4.6	4.5
	09:32			26.00 25.50	26.00		7.52 7.59	7.52		0.05	0.05		99.9	99.2		7.36	8.06 7.53		7.82	7.82 12.90		4.4	
09/09/2020	10:52	Fine	Surface	25.40	25.50 25.40	25.45	7.60	7.59	7.6	0.03	0.03	0.03	90.1	96.1	93.78	7.71	7.83	7.6	13.18	12.77	12.9	9.9	9.7
	14:30			25.90	25.90		7.83	7.83		0.04	0.03		103.6	105.9		8.40	8.58		17.20	17.20		7.7	
11/09/2020	14:32	Cloudy	Surface	25.90	25.90	25.90	7.85	7.85	7.8	0.04	0.04	0.04	106.0	104.8	105.08	8.60	8.45	8.5	17.20	17.05	17.2	8.1	7.9
	14:50			25.90	25.90		7.44	7.44		0.04	0.04		97.2	97.0		7.83	7.81		13.60	13.36		8.7	
14/09/2020	14:52	Fine	Surface	26.80	26.80	26.35	7.44	7.44	7.4	0.04	0.04	0.04	97.4	97.5	97.28	7.84	7.84	7.8	13.39	13.26	13.4	8.4	8.6
	09:45			25.60	25.60		7.50	7.50		0.03	0.03		92.9	94.4		7.58	7.70		16.47	16.33		18.3	
16/09/2020	09:47	Fine	Surface	25.80	25.80	25.70	7.47	7.47	7.5	0.03	0.03	0.03	95.6	96.1	94.75	7.80	7.83	7.7	16.27	16.23	16.3	17.9	18.1
40/00/0000	10:10	0	0. (25.50	25.60	05.00	7.57	7.57	7.5	0.03	0.03	2.22	93.6	95.8	25.00	7.64	7.81	7.0	36.02	36.68	20.0	39.8	00.0
18/09/2020	10:12	Cloudy	Surface	25.90	25.90	25.68	7.55	7.55	7.5	0.03	0.03	0.03	96.4	96.2	95.28	7.85	7.83	7.8	35.40	34.42	26.3	37.9	28.9
21/09/2020	11:30	21:36	Surface	25.70	25.70	25.76	7.78	7.78	7.7	0.05	0.05	0.04	94.7	97.9	96.31	7.71	7.96	7.8	506.60	506.40	270.5	778	406.9
2170372020	11:32	21.00	Curraco	25.90	25.90	20.70	7.85	7.85	7	0.05	0.05	0.04	98.3	97.6	30.01	8.00	7.94	7.0	505.70	503.10	270.0	772	400.0
23/09/2020	09:58	Fine	Surface	25.60	25.60	25.65	7.78	7.78	7.8	0.04	0.04	0.04	102.5	101.8	101.88	8.37	8.31	8.3	32.38	31.61	31.5	80	44.4
	10:00			25.70	25.70		7.78	7.78		0.04	0.04		101.7	101.5		8.30	8.28		31.07	31.07		8.8	
25/09/2020	14:30	Fine	Surface	25.20	25.20	25.35	7.79	7.79	7.8	0.04	0.04	0.04	95.4	97.4	97.23	7.83	7.99	8.0	16.76	16.68	16.7	22.3	22.6
	14:32			25.50	25.50		7.78	7.78		0.04	0.04		98.0	98.1		8.04	8.04		16.63	16.61		22.8	<u> </u>
28/09/2020	14:00	Cloudy	Surface	24.80	24.80	24.80	7.57	7.57	7.6	0.05	0.05	0.05	84.7	89.8	90.73	7.01	7.43	7.5	12.37	12.32	12.3	25.3	24.9
	14:02			24.80	24.80		7.57	7.57		0.05	0.05		94.2	94.2		7.79	7.79		12.31	12.30		24.4	
30/09/2020	10:48	Fine	Surface	25.60	25.60	25.65	7.65	7.65	7.7	0.09	0.09	0.09	99.2	98.7	98.35	8.06	8.02	8.0	10.02	9.89	9.9	9.9	9.8
	10:50			25.70	25.70		7.65	7.65		0.09	0.09		98.4	97.1		7.99	7.88		9.82	9.69		9.6	

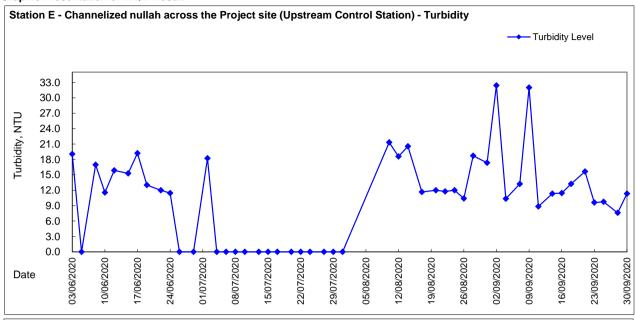
Remarks:

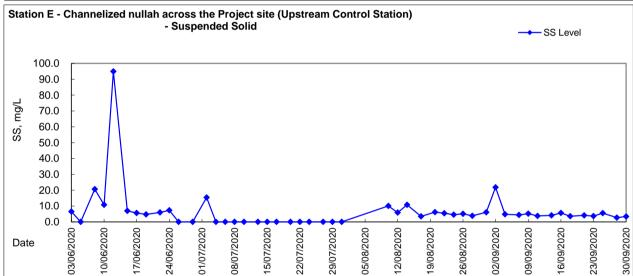




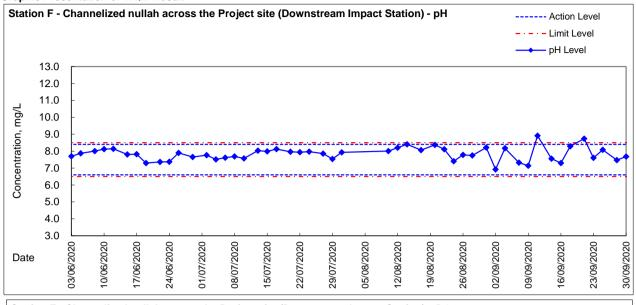


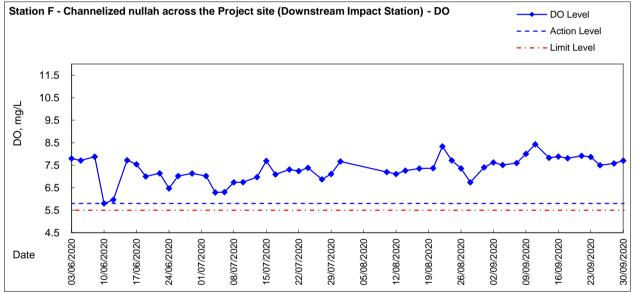


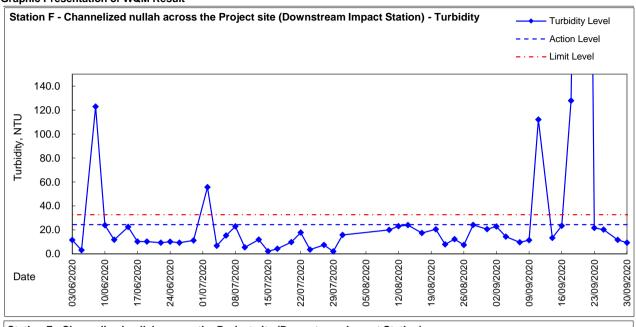


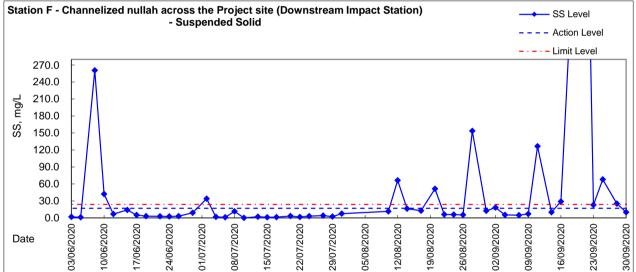




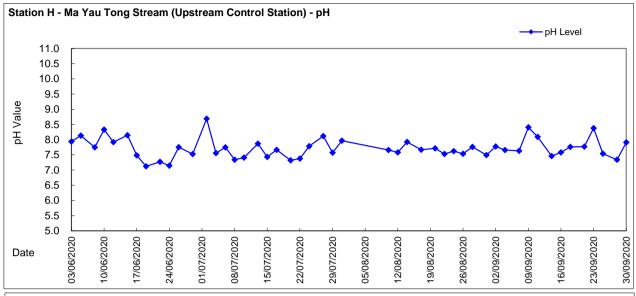


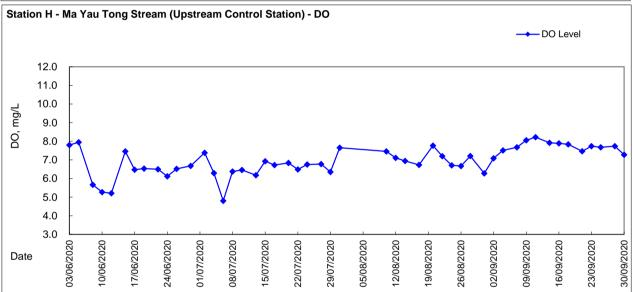




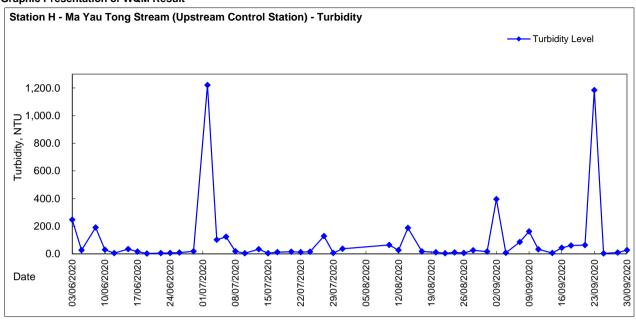


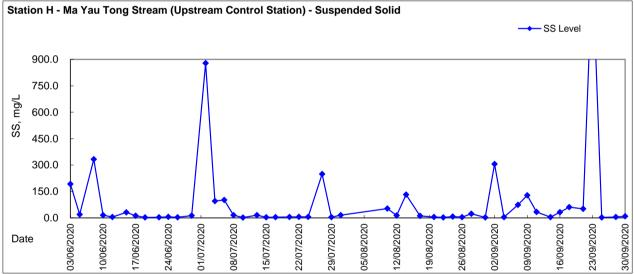






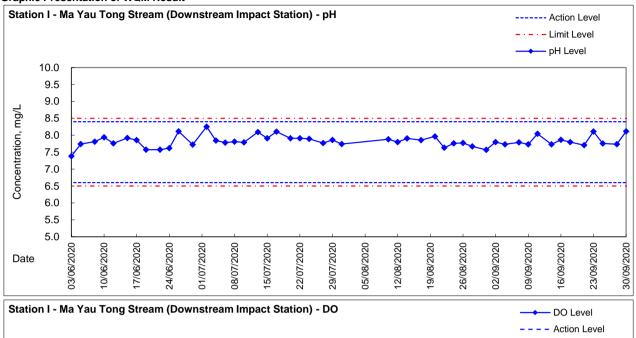


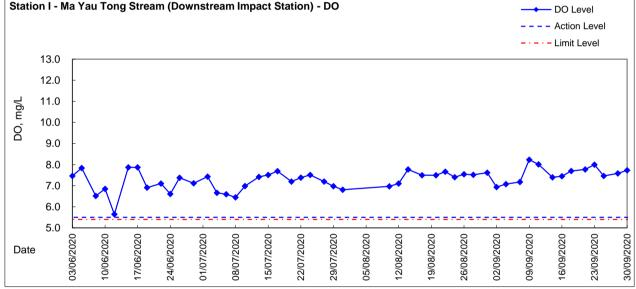




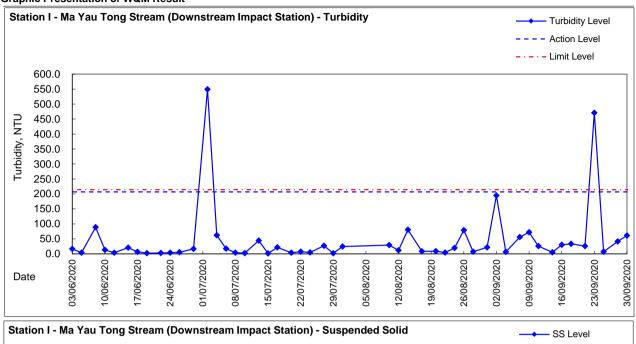


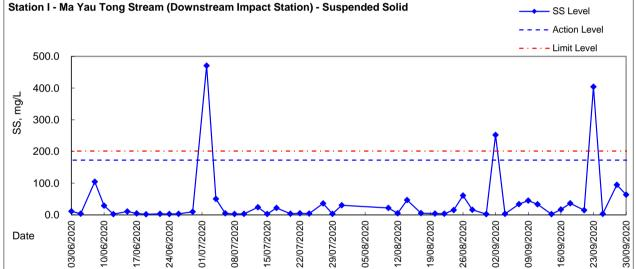






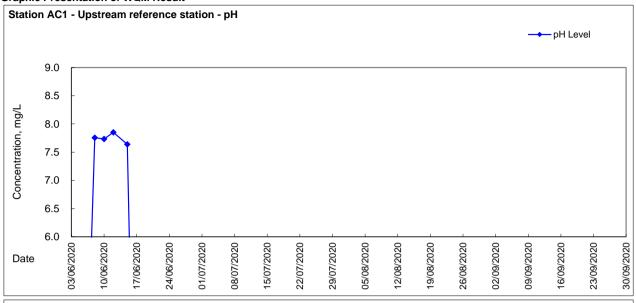


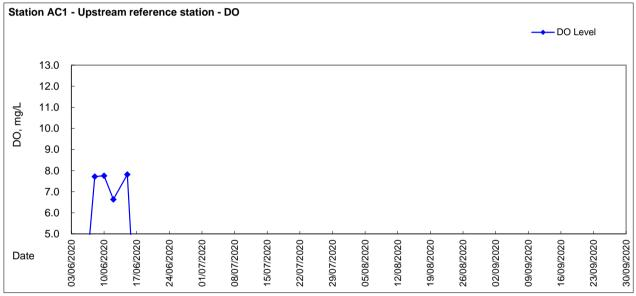




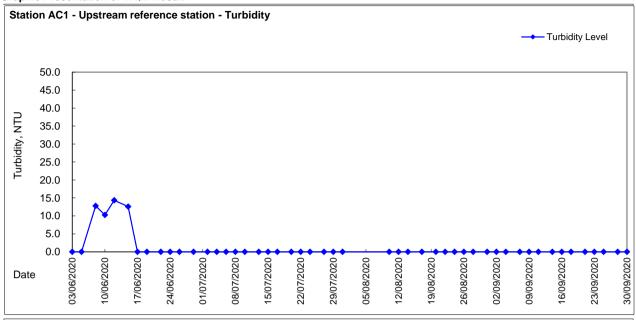


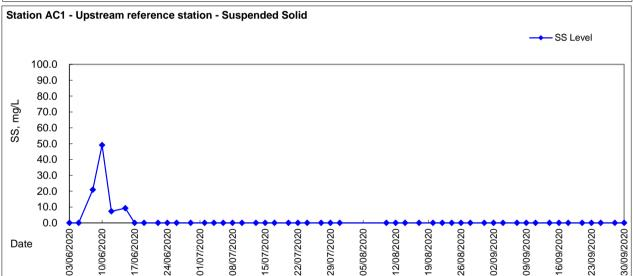




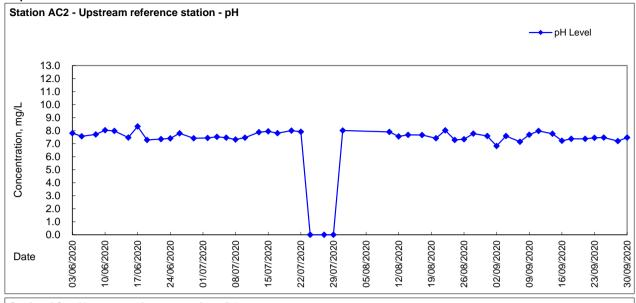


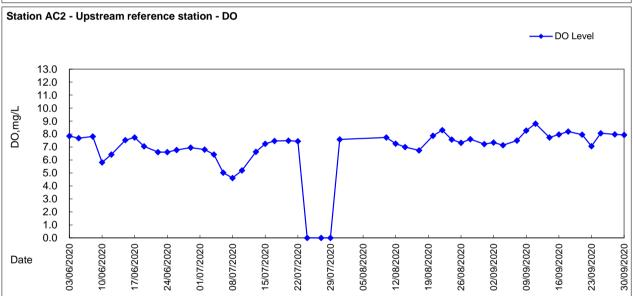




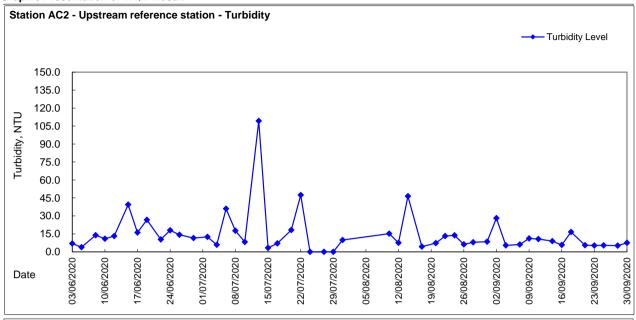


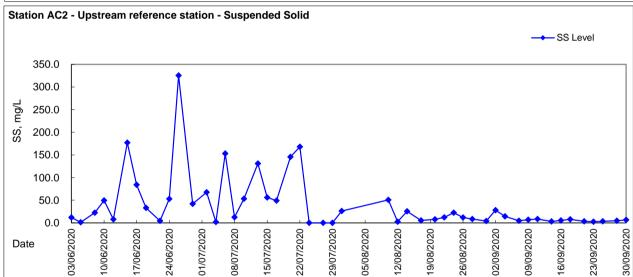




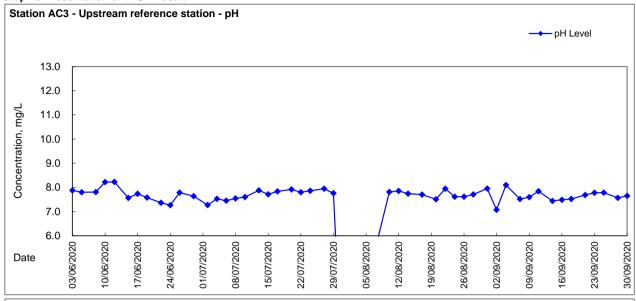


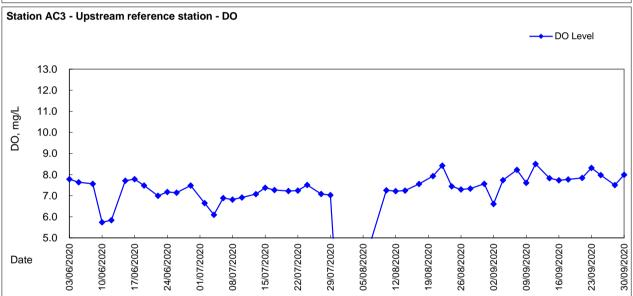




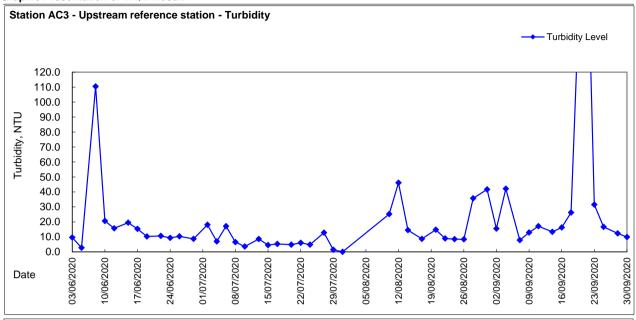


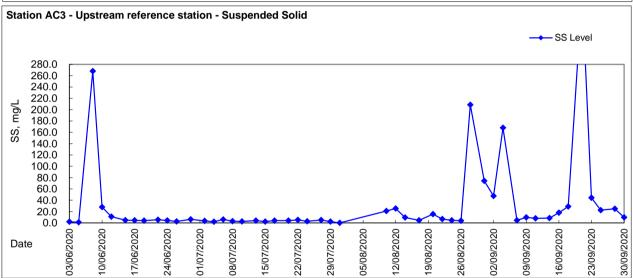












Appendix 5.5

Monthly Summary Waste Flow Table

Contract No.: NE/2017/03

Development of Anderson Road Quarry Site – Road Improvement Works and Pedestrian Connectivity Facilities Works Phase 2A

Monthly Summary Waste Flow Table for 2020(year)

		Actual Quant	ities of Inert C&I	O Materials Genera	ated Monthly			Actual Quantities	of C&D Wastes (Generated Monthly	,
Month	Total Quantity Generated	Hard Rock and Large Broken Concrete	Reused in the Contract	Reused in other Projects	Disposed as Public Fill	Imported Fill	Metals	Paper/ cardboard packaging	Plastics (see Note 3)	Chemical Waste	Others, e.g. general refuse
	(in '000m ³)	(in '000m ³)	(in '000m ³)	(in '000m ³)	(in '000m ³)	(in '000m ³)	(in '000 kg)	(in '000kg)	(in '000kg)	(in '000kg)	(in '000m ³)
Jan	1.284	0.000	0.083	1.058	1.202	0.000	0.002	0.069	0.000	0.000	0.029
Feb	4.744	0.000	0.023	1.590	4.721	0.000	0.000	0.000	0.620	0.000	0.027
Mar	6.140	0.000	0.083	0.503	6.057	0.000	0.002	0.054	0.569	0.000	0.025
Apr	1.828	0.000	0.000	0.968	1.828	0.000	0.000	0.000	0.000	0.000	0.031
May	0.380	0.000	0.000	0.015	0.380	0.000	0.000	0.000	0.260	0.000	0.026
Jun	1.181	0.000	0.000	0.135	1.181	0.000	0.002	0.176	2.210	0.000	0.015
Sub-total	15.557	0.000	0.188	4.268	15.370	0.000	0.006	0.299	3.660	0.000	0.153
Jul	2.107	0.000	0.938	1.575	1.169	0.000	0.000	0.000	0.000	0.000	0.011
Aug	2.041	0.000	0.323	0.713	1.718	0.000	0.000	0.000	0.830	0.000	0.048
Sep	2.879	0.000	0.398	0.570	2.482	0.000	0.003	0.022	0.751	0.000	0.024
Oct											
Nov											
Dec											
Total	22.584	0.000	1.845	7.125	20.739	0.000	0.009	0.321	5.241	0.000	0.236

Contract No.: NE/2017/03

Development of Anderson Road Quarry Site – Road Improvement Works and Pedestrian Connectivity Facilities Works Phase 2A

	Forecast of Total Quantities of C&D Materials to be Generated from the Contract*										
Total Quantity Generated	Hard Rock and Large Broken Concrete	Reused in the Contract	Reused in other Projects	Disposed as Public Fill	Imported Fill	Metals	Paper/ cardboard packaging	Plastics (see Note 3)	Chemical Waste	Others, e.g. general refuse	
(in '000m ³)	(in '000m ³)	(in '000m ³)	(in '000m ³)	(in '000m ³)	(in '000m ³)	(in '000 kg)	(in '000kg)	(in '000kg)	(in '000kg)	(in '000m ³)	
15.000	0.000	0.000	0.000	15.000	0.000	0.100	2.000	0.300	1.000	3.500	

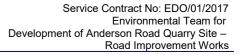
Notes:

- (1) The performance targets are given in PS Clause 6.14.
- (2) The waste flow table shall also include C&D materials that are specified in the Contract to be imported for use at the Site.
- (3) Plastics refer to plastic bottles/containers, plastic sheets/foam from packaging material and waste will be collected by recycler for recycling
- (4) Use the conversion factor, density of general refuse (1 t/m³) and inert C&D materials (2 t/m³).
- (5) Use the conversion factor for chemical waste (0.88kg/L)

Service Contract No: EDO/01/2017 Environmental Team for Development of Anderson Road Quarry Site – Road Improvement Works

Appendix 6.1

Event Action Plans




Event and Action Plan for Construction Noise

EVENT		ACTION	
	ET	IEC ER	CONTRACTOR
Action Level being exceeded	 Notify ER, IEC and Contractor; Carry out investigation; Report the results of investigation to the IEC, ER and Contractor; Discuss with the IEC and Contractor on remedial measures required; Increase monitoring frequency to check mitigation effectiveness. 	 Review the investigation results submitted by the ET; Review the proposed remedial measures by the ER accordingly; Advise the ER on the effectiveness of the proposed remedial measures. Review the investigation failure in writing; Notify Contractor; Require Contractor to propose remedial measures for the analyzed noise problem; Ensure remedial measures are properly implemented. 	Submit noise mitigation proposals to ET Leader / ER; Implement noise mitigation proposals.
Limit Level being exceeded	 Inform IEC, ER, Contractor and EPD; Repeat measurements to confirm findings; Increase monitoring frequency; Identify source and investigate the cause of exceedance; Carry out analysis of Contractor's working procedures; Discuss with the IEC, Contractor and ER on remedial measures required; Assess effectiveness of Contractor's remedial actions and keep IEC, EPD and ER informed of the results; If exceedance stops, cease additional monitoring. 	 Discuss amongst ER, ET, and Contractor on the potential remedial actions; Review Contractor's remedial actions whenever necessary to assure their effectiveness and advise the ER accordingly. Supervise the implementation of remedial measures; If exceedance continues, consider stopping the Contractor to continue working on that portion of work which causes the exceedance is abated. 	 Take immediate action to avoid further exceedance; Submit proposals for remedial actions to IEC and ER within 3 working days of notification; Implement the agreed proposals; Submit further proposal if problem still not under control; Stop the relevant portion of works as instructed by the ER until the exceedance is abated.



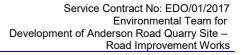
Event and Action Plan for Construction Air Quality

EVENT.		ACTION		
EVENT	ET	IEC	ER	CONTRACTOR
ACTION LEVEL				
1. Exceedance for one sample	Identify source, investigate the causes of exceedance and propose remedial measures; Inform Contractor, IEC and ER; Repeat measurement to confirm finding; Increase monitoring frequency to daily.	Check monitoring data submitted by ET; Check Contractor's working method; and Review and advise the ET and ER on the effectiveness of the proposed remedial measures.	Notify Contractor.	Identify source(s), investigate the causes of exceedance and propose remedial measures; Implement remedial measures; and Amend working methods agreed with the ER as appropriate
2. Exceedance for two or more consecutive samples	 Identify source; Inform Contractor, IEC and ER; Advise the Contractor and ER on the effectiveness of the proposed remedial measures; Repeat measurements to confirm findings; Increase monitoring frequency to daily; Discuss with IEC and Contractor on remedial actions required; If exceedance continues, arrange meeting with Contractor, IEC and ER; If exceedance stops, cease additional monitoring. 	 Check monitoring data submitted by ET; Check Contractor's working method; Discuss with ET, ER and Contractor on possible remedial measures; Advise the ET and ER on the effectiveness of the proposed remedial measures; Supervise Implementation of remedial measures. 	 Confirm receipt of notification of exceedance in writing; Notify Contractor; Ensure remedial measures properly implemented. If exceedance continues, consider what portion of the work is responsible and instruct the Contractor to stop that portion of work until the exceedance is abated. 	1. Identify source and investigate the causes of exceedance; 2. Submit proposals for remedial measures to the ER with a copy to ET and IEC within three working days of notification; 3. Implement the agreed proposals; and 4. Amend proposal as appropriate.




Event and Action Plan for Construction Air Quality (Con't)

EVENT		ACTION		
EVENI	ET	IEC	ER	CONTRACTOR
LIMIT LEVEL				
1. Exceedance for one sample	 Identify source, investigate the causes of exceedance and propose remedial measures; Inform Contractor, IEC, ER, and EPD; Repeat measurement to confirm finding; Increase monitoring frequency to daily; Assess effectiveness of Contractor's remedial actions and keep IEC, EPD and ER informed of the results. 	 Check monitoring data submitted by ET; Check Contractor's working method; Discuss with ET and Contractor on possible remedial measures; Advise the ER on the effectiveness of the proposed remedial measures; Supervise implementation of remedial measures. 	Confirm receipt of notification of exceedance in writing; Notify Contractor; Ensure remedial measures properly implemented.	1. Identify source(s) and investigate the causes of exceedance; 2. Take immediate action to avoid further exceedance; 3. Submit proposals for remedial measures to ER with a copy to ET and IEC within three working days of notification; 4. Implement the agreed proposals; and 5. Amend proposal if appropriate.
2. Exceedance for two or more consecutive samples	 Notify IEC, ER, Contractor and EPD; Identify source; Repeat measurement to confirm findings; Increase monitoring frequency to daily; Carry out analysis of Contractor's working procedures to determine possible mitigation to be implemented; Arrange meeting with IEC and ER to discuss the remedial actions to be taken; Assess effectiveness of Contractor's remedial actions and keep IEC, EPD and ER informed of the results; If exceedance stops, cease additional monitoring. 	 Check monitoring data submitted by the ET; Discuss amongst ER, ET, and Contractor on the potential remedial actions; Review Contractor's remedial actions whenever necessary to assure their effectiveness and advise the ER accordingly; Supervise the implementation of remedial measures. 	 Confirm receipt of notification of exceedance in writing; In consultation with the ET and IEC, agree with the Contractor on the remedial measures to be implemented; Supervise the implementation of remedial measures; and If exceedance continues, consider what portion of the work is responsible and instruct the Contractor to stop that portion of work until the exceedance is abated. 	 Identify source(s) and investigate the causes of exceedance; Take immediate action to avoid further exceedance; Submit proposals for remedial measures to the ER with a copy to the IEC and ET within three working days of notification; Implement the agreed proposals; Revise and resubmit proposals if problem still not under control; and Stop the relevant portion of works as determined by the ER until the exceedance is abated.




Event and Action Plan for Water Quality

EVENT		ACTI	ON	
	ET	IEC	ER	CONTRACTOR
ACTION LEVEL				
Action level being exceeded by one sampling day	 Repeat in situ measurement to confirm findings; Identify reasons for noncompliance and source(s) of impact; Inform IEC and Contractor; Check monitoring data, all plant, equipment and Contractor's working methods; Discuss mitigation measures with IEC, ER and Contractor; Repeat measurement on next day of exceedance. 	Discuss with ET, ER and Contractor on the mitigation measures; Review proposals on mitigation measures submitted by Contractor and advise the ER accordingly; Assess the effectiveness of the implemented mitigation measures.	Discuss with ET, IEC and Contractor on the proposed mitigation measures; Make agreement on the mitigation measures to be implemented. Supervise the implementation of remedial measures.	Inform the ER and confirm notification of the noncompliance in writing; Rectify unacceptable practice; Check all plant and equipment; Consider changes of working methods; Discuss with ET, ER and IEC and propose mitigation measures to IEC and ER; Implement the agreed mitigation measures.
Action level being exceeded by more than one consecutive sampling days	 Repeat in situ measurement to confirm findings; Identify reasons for noncompliance and source(s) of impact; Inform IEC and Contractor; Check monitoring data, all plant, equipment and Contractor's working methods; Discuss mitigation measures with IEC, ER and Contractor; Ensure mitigation measures are implemented; Prepare to increase the monitoring frequency to daily; Repeat measurement on next day of exceedance. 	Discuss with ET, ER and Contractor on the mitigation measures; Review proposals on mitigation measures submitted by Contractor and advise the ER accordingly; Assess the effectiveness of the implemented mitigation measures.	Discuss with ET, IEC and Contractor on the proposed mitigation measures; Make agreement on the mitigation measures to be implemented; Supervise the implementation of remedial measures.	 Inform the ER and confirm notification of the noncompliance in writing; Rectify unacceptable practice; Check all plant and equipment; Consider changes of working methods; Discuss with ET, ER and IEC and propose mitigation measures to IEC and ER within three working days; Implement the agreed mitigation measures.



Event and Action Plan for Water Quality (cont'd)

EVENT		ACTI	ON	
	ET	IEC	ER	CONTRACTOR
LIMIT LEVEL				
Limit level being exceeded by one sampling day	 Repeat in situ measurement to confirm findings; Identify reasons for noncompliance and source(s) of impact; Inform IEC Contractor and EPD; Check monitoring data, all plant, equipment and Contractor's working methods; Discuss mitigation measures with IEC, ER and Contractor; Ensure mitigation measures are implemented; Increase the monitoring frequency to daily until no exceedance of Limit level. 	Discuss with ET, ER and Contractor on the mitigation measures; Review proposals on mitigation measures submitted by Contractor and advise the ER accordingly; Assess the effectiveness of the implemented mitigation measures.	Discuss with IEC, ET and Contractor on the proposed mitigation measures; Request Contractor to critically review the working methods; Make agreement on the mitigation measures to be implemented; Supervise the implementation of remedial measures.	Inform the ER and confirm notification of the noncompliance in writing; Rectify unacceptable practice; Check all plant and equipment; Consider changes of working methods; Discuss with ET, IEC and ER and propose mitigation measures to IEC and ER within three working days; Implement the agreed mitigation measures.
Limit level being exceeded by more than one consecutive sampling days	 Repeat in situ measurement to confirm findings; Identify reasons for noncompliance and source(s) of impact; Inform IEC Contractor and EPD; Check monitoring data, all plant, equipment and Contractor's working methods; Discuss mitigation measures with IEC, ER and Contractor; Ensure mitigation measures are implemented; Increase the monitoring frequency to daily until no exceedance of Limit level for two consecutive days. 	Discuss with ET, ER and Contractor on the mitigation measures; Review proposals on mitigation measures submitted by Contractor and advise the ER accordingly; Assess the effectiveness of the implemented mitigation measures.	Discuss with IEC, ET and Contractor on the proposed mitigation measures; Request Contractor to critically review the working methods; Make agreement on the mitigation measures to be implemented; Supervise the implementation of remedial measures; Consider and instruct, if necessary, the Contractor to slow down or to stop all or part of the construction activities until no exceedance of Limit level.	Inform the ER and confirm notification of the noncompliance in writing; Rectify unacceptable practice; Check all plant and equipment; Consider changes of working methods; Discuss with ET, IEC and ER and propose mitigation measures to IEC and ER within three working days; Implement the agreed mitigation measures; As directed by the ER, to slow down or to stop all or part of the construction activities.



Event and Action Plan for Landscape and Visual

EVENT		ACT	ION	
	ET	IEC	ER	CONTRACTOR
LIMIT LEVEL				
Nonconformity on one occasion	Identify source(s); Inform the Contractor, IEC and ER; Discuss remedial actions with IEC, ER and Contractor; Monitor remedial actions until rectification has been completed	Check inspection report; Check contractor's working method; Discuss with ET, ER and Contractor on possible remedial measures; Advise ER on effectiveness of proposed remedial measures; Check implementation of remedial measures	Confirm receipt of notification of non-conformity in writing Review and agree on the remedial measures proposed by the Contractor; Supervise implementation of remedial	Identify source and investigate the non- conformity Implement remedial measures Amend working methods agreed with ER as appropriate Rectify damage and undertake any necessary replacement
Repeated Nonconformity	1. Identify source(s) 2. Inform the Contractor, IEC and ER; 3. Discuss inspection frequency 4. Discuss remedial actions with IEC, ER and Contractor 5. Monitor remedial actions until rectification has been completed; 6. If non- conformity stops, cease additional monitoring	Check inspection report Check Contractor's working method Discuss with ET, ER and Contractor on possible remedial measures Advise ER on effectiveness of proposed remedial measures Supervise implementation of remedial measures	Notify the Contractor In consultation with the ET and IEC, agree with the Contractor on the remedial measures to be implemented Supervise implementation of remedial measures	1. Identify source and investigate the non- conformity 2. Implement remedial measures 3. Amend working methods agreed with ER as appropriate 4. Rectify damage and undertake any necessary replacement. Stop relevant portion of works as determined by ER until the non- conformity is abated.



Appendix 6.2

Summary for Notification of Exceedance



Ref no.	Date	Location	Parameters (Unit)	Measured	Action Level	Limit Level	Follow-up action	
X_20RIW3_063	2-Sep-20	I	Turbidity (NTU)	194.7	206.9	214.2	Possible reason:	Natural variation in water quality in the vicinity of the water quality monitoring station due to rainy weather and
			рH	7.8	6.6-8.4	6.5-8.5		contribution from upstream was observed.
			SS (mg/L)	252.0	172.8	201.4	Action taken/ to be taken:	Checking with contractor for the construction activities conducted on 2 September 2020. No exceedance was recorded on 4 September 2020.
			DO(mg/l)	6.9	5.8	5.5		recorded on 4 September 2020.
							Remarks/ Other Observations:	Silty water was observed at monitoring station I during water quality monitoring. Pile, Rock slope excavation and No-fine concreting and retaining wall were commenced at RIW3 construction site area under Contract No. NE/2017/03 on 2 September 2020, however, no surface runoff from construction works area into the concerned waterbody was observed during monitoring. Silty water was observed at station H, upstream reference station at Ma Yau Tong, turbidity (396.0 NTU) and suspended solid results (306.0 mg/L) were higher than the result at station I. The weather was rainy from 1 to 2 July 2020, runoff from uncertain sources may affect the water quality at both stations. In view of the above, it is considered that there were no evidence to suggest the exceedances were related to Project works at RIW3.
X_20RIW2_064	2-Sep-20	F	Turbidity (NTU)	22.8	24.4	32.7	Possible reason:	Natural variation in water quality in the vicinity of the water quality monitoring station due to rainy weather.
			pН	6.9	6.6-8.4	6.5-8.5		
			SS (mg/L)	18.3	17.0	23.8	Action taken/ to be taken:	Checking with contractor for the construction activities conducted on 2 September 2020. No exceedance was recorded on 4 September 2020.
			DO(mg/l)	7.6	5.8	5.5		
							Remarks/ Other Observations:	The weather was rainy from 1 to 2 September 2020. Slightly silty water was observed at monitoring station F during water quality monitoring. RC works were commenced at RIW2 construction site area under Contract No. NE/2017/03 on 2 September 2020. No surface runoff affecting the surrounding gullies or public drainages was observed. Turbidity and suspended soild results were high at station E (32.4NTU and 21.8mg/L), station AC2 (28.1NTU and 28.2mg/L) and station AC3 (15.6NTU and 47.7mg/L). In view of the above, it is considered that there were no evidence to suggest the exceedances were related to Project works at RIW2.
X_20RIW2_065	11-Sep-20	F	Turbidity (NTU)	112.1	24.4	32.7	Possible reason:	Natural variation in water quality in the vicinity of the water quality monitoring station due to rainy weather and
			рН	8.9	6.6-8.4	6.5-8.5		contribution from unknown source.
			SS (mg/L)	126.5	17.0	23.8	Action taken/ to be taken:	A repeated in-situ measurement (pH = 8.92, turbidity = 111.7) had been conducted immeditately to confirm the exceedances. Checking with contractor for the construction activities conducted on 11 September 2020. Increased the monitoring frequency to daily on 12 September 2020, no further exceedance was recorded. For suspended solid, no exceedance was recorded on 14 September 2020.
			DO(mg/I)	8.4	5.8	5.5		
							Remarks/ Other Observations:	The weather was rainy from 9 to 11 September 2020. Siltyilty water was observed at monitoring station F during water quality monitoring. RC works and piling were commenced at RIW2 construction site area under Contract No. NE/2017/03 on 11 September 2020. No surface runoff from the construction site affecting the surrounding gullies or public drainages was observed and no discharge from the construction site was observed. Turbidity and suspended soild results were not high at station E (8.9NTU and 3.8mg/L), station AC2 (10.7NTU and 8.5mg/L) and station AC3 (17.2NTU and 7.9mg/L). In view of the above, it is considered that there were no evidence to suggest the exceedances were related to Project works at RIW2.



Ref no.	Date	Location	Parameters (Unit)	Measured	Action Level	Limit Level	Follow-up action	
X_20RIW2_066	16-Sep-20	F	Turbidity (NTU)	23.5	24.4	32.7	Possible reason:	Natural variation in water quality in the vicinity of the water quality monitoring station due to rainy weather and silty water flowing into the public drainage was observed.
			рН	7.3	6.6-8.4	6.5-8.5		
			SS (mg/L)	29.0	17.0	23.8	Action taken/ to be taken:	Checking with contractor for the construction activities conducted on 16 September 2020. Exceedance was still recorded on 18 (349.5 mg/L), 21 (847.4 mg/L), 23 (22.9 mg/L), 25 (67.9 mg/L) and 28 (25.3 mg/L) September 2020. No exceedance was recorded until 30 September 2020.
			DO(mg/I)	8.2	5.8	5.5		
							Remarks/ Other Observations:	The weather was rainy from 14 to 16 September 2020 and flooding was observed on site.Water in slightly grey colour was observed at monitoring station F during water quality monitoring. RC works, ground investigation, demolition of median island and piling were commenced at RIW2 construction site area under Contract No. NE/2017/03 on 16 September 2020. Silty water within the construction site flowing into the public drainage was observed. Turbidity and suspended soild results were not high at station E (11.4NTU and 5.7mg/L) and station AC2 (5.8NTU and 5.4mg/L) but high at station AC3 (16.3NTU and 18.1mg/L). In view of the above, it is considered that the exceedance was project related.
X_20RIW2_067	18-Sep-20	F	Turbidity (NTU)	127.8	24.4	32.7	Possible reason:	Natural variation in water quality in the vicinity of the water quality monitoring station due to rainy weather and contribution from upstream.
			pН	8.3	6.6-8.4	6.5-8.5		Contribution from upstream.
			SS (mg/L) DO(mg/l)	349.5	17.0 5.8	23.8	Action taken/ to be taken:	A repeated in-situ measurement (turbidity = 127.8NTU) had been conducted immeditately to confirm the exceedances. Checking with contractor for the construction activities conducted on 18 September 2020. Increased the monitoring frequency to daily on 19 September 2020, further exceedance was recorded (turbidity = 33.1 NTU) but no exceedance was recorded on 20 September 2020 (turbidity = 12.2NTU), however, exceedance was recorded again on 21 (turbidity = 847.4). No further exceedances were recorded on 22 (turbidity = 12.1NTU) and 23 (turbidity = 21.7NTU) September 2020. For suspended solid, exceedance was still recorded on 21 (847.4 mg/L), 23 (22.9 mg/L), 25 (67.9 mg/L) and 28 (25.3 mg/L) September 2020. No exceedance was recorded until 30 September 2020.
			S(iigii)	7.0	3.0		Remarks/ Other Observations:	The weather was rainy from 17 to 18 September 2020. Silty water was observed at monitoring station F during water quality monitoring. Silty water was also observed at upstream station AC3. RC works, demolition of median island and piling were commenced at RIW2 construction site area under Contract No. NE/2017/03 on 18 September 2020. No surface runoff affecting the surrounding gullies or public drainages and no discharge from the construction site was observed. Turbidity and suspended soild results were not high at station E (13.2NTU and 3.6mg/L) and station AC2 (16.6NTU and 7.8mg/L) but high at station AC3 (35.6NTU and 38.9mg/L). In view of the above, it is considered that there were no evidence to suggest the exceedances were related to Project works at RIW2.



Ref no.	Date	Location	Parameters (Unit)	Measured	Action Level	Limit Level	Follow-up action	
X 20RIW2 068	21-Sep-20	F	Turbidity (NTU)	847.4	24.4		Possible reason:	Natural variation in water quality in the vicinity of the water quality monitoring station due to rainy weather and
7	2. 339 23		ranziany (ivvo)	0]		contribution from upstream.
			pН	8.7	6.6-8.4	6.5-8.5		
			SS (mg/L)	876.5	17.0		Action taken/ to be taken:	A repeated in-situ measurement (pH = 8.82, turbidity = 832.1NTU) had been conducted immeditately to confirm the exceedances. Checking with contractor for the construction activities conducted on 21 September 2020. Increased the monitoring frequency to daily on 22 and 23 September 2020, no further exceedance were recorded on 22 (turbidity = 12.1 NTU) and 23 (turbidity = 21.7 NTU) September 2020. For pH, no exceedance was recorded on 22 September 2020. For suspended solid, exceedance was still recorded on 23 (22.9 mg/L), 25 (67.9 mg/L) and 28 (25.3 mg/L) September 2020.
			DO(mg/l)	7.9	5.8	5.5		
							Remarks/ Other Observations:	The weather was rainy from 20 to 21 September 2020. Muddy water was observed at monitoring station F and station AC3 during water quality monitoring. RC works, demolition of median and piling were commenced at RIW2 construction site area under Contract No. NE/2017/03 on 21 September 2020. No surface runoff affecting the surrounding gullies or public drainages and no discharge from the construction site was observed. pH, Turbidity and suspended soild results were not high at station E (pH 7.1, 15.6NTU and 3.8mg/L) and station AC2 (pH 7.4, 5.6NTU and 8.5mg/L) but high at station AC3 (pH 7.8, 505.5NTU and 208.5mg/L). In view of the above, it is considered that there were no evidence to suggest the exceedances were related to Project works at RIW2.
X_20RIW3_069	23-Sep-20	I	Turbidity (NTU)	470.9	206.9	214.2	Possible reason:	Abnormal discharge and contribution from upstream was observed.
			pН	8.1	6.6-8.4	6.5-8.5		
			SS (mg/L)	404.0	172.8		Action taken/ to be taken:	A repeated in-situ measurement (turbidity = 470.9) had been conducted immeditately to confirm the exceedances. Checking with contractor for the construction activities conducted on 23 September 2020. Increased the monitoring frequency to daily on 24 September 2020, no exceedance was recorded. For suspended solid, no exceedance was recorded on 25 September 2020.
			DO(mg/l)	8.0	5.8	5.5		
							Remarks/ Other Observations:	Muddy water was observed at monitoring station I and station H during water quality monitoring. Rock slope excavation, pile and retaining wall were commenced at RIW3 construction site area under Contract No. NE/2017/03 on 23 September 2020, however, no surface runoff from construction works area into the concerned waterbody was observed during monitoring. Muddy water was observed at station H, upstream reference station at Ma Yau Tong, turbidity (1184.5 NTU) and suspended solid results (1430.0 mg/L) were higher than the result at station I. The weather was rainy on 22 September 2020, runoff from uncertain sources may affect the water quality at both stations. In view of the above, it is considered that there were no evidence to suggest the exceedances were related to Project works at RIW3.

Ref no.	Date	Location	Parameters (Unit)	Measured	Action Level		Follow-up action		
X_20RIW2_070	23-Sep-20	F	Turbidity (NTU)	21.7 7.6	24.4 6.6-8.4	32.7 6.5-8.5	Possible reason:	Natural variation in water quality in the vicinity of the water quality monitoring station due to rainy weather and contribution from unknown source of silty water at upstream.	
			SS (mg/L)	22.9	17.0		Action taken/ to be taken:	Checking with contractor for the construction activities conducted on 23 September 2020. Exceedance was still	
								recorded on 23 (22.9 mg/L), 25 (67.9 mg/L) and 28 (25.3 mg/L) September 2020. No exceedance was recorded until 30 September 2020.	
			DO(mg/I)	7.9	5.8	5.5			
							Remarks/ Other Observations:	The weather was rainy on 22 September 2020. Slightly silty water was observed at monitoring station F during water quality monitoring. RC works, demolition of median island and piling were commenced at RIW2 construction site area under Contract No. NE/2017/03 on 23 September 2020. No surface runoff affecting the surrounding gullies or public drainages was observed. Muddy water flowing through station AC3 and station F was observed during monitoring, moreover, unknown source of muddy water was observed at upstream. Turbidity and suspended soild results were not high at station E (9.6NTU and 3.7mg/L) and station AC2 (5.4NTU	
								and 2.7mg/L) but high at station AC3 (31.5NTU and 44.4mg/L). In view of the above, it is considered that there were no evidence to suggest the exceedances were related to Project works at RIW2.	
X_20RIW2_071	25-Sep-20	F	Turbidity (NTU)	20.3	24.4	32.7	Possible reason:	Natural variation in water quality in the vicinity of the water quality monitoring station due to rainy weather and	
			рН	8.1	6.6-8.4	6.5-8.5		contribution of unknown source from upstream.	
			SS (mg/L)	67.9	17.0	23.8	Action taken/ to be taken:	Checking with contractor for the construction activities conducted on 25 September 2020. Exceedance was still recorded on 28 September 2020 (25.3 mg/L). No exceedance was recorded until 30 September 2020.	
			DO(mg/l)	7.5	5.8	5.5			
							Remarks/ Other Observations:	The weather was rainy from 24 to 25 September 2020. Water Slightly grey in colour was observed at monitoring station F during water quality monitoring. RC works, demilition of median island and piling were commenced at RIW2 construction site area under Contract No. NE/2017/03 on 25 September 2020. No surface runoff affecting the surrounding gullies or public drainages and no discharge from the construction site was observed. Turbidity and suspended soild results were not high at station E (9.8NTU and 5.6mg/L) and station AC2 (5.4NTU and 3.4mg/L) but high at station AC3 (16.7NTU and 22.6mg/L). Moreover, muddy water flow through station AC3 was observed before the monitoring. In view of the above, it is considered that there were no evidence to suggest the exceedances were related to Project works at RIW2.	
X_20RIW2_071	28-Sep-20	F	Turbidity (NTU)	11.7	24.4	32.7	Possible reason:	Natural variation in water quality in the vicinity of the water quality monitoring station due to rainy weather.	
			рН	7.5	6.6-8.4	6.5-8.5			
			SS (mg/L)	25.3	17.0	23.8	Action taken/ to be taken:	Checking with contractor for the construction activities conducted on 28 September 2020. No exceedance was recorded on 30 September 2020.	
			DO(mg/l)	7.6	5.8	5.5		10001000 011 00 00ptoliibol 2020.	
							Remarks/ Other Observations:	The weather was rainy from 27 to 28 September 2020. Water slightly grey in colour was observed at monitoring station F during water quality monitoring. RC works, demilition of median island and piling were commenced at RIW2 construction site area under Contract No. NE/2017/03 on 28 September 2020. No surface runoff affecting the surrounding gullies or public drainages was observed. Turbidity and suspended soild results were not high at station E (7.6NTU and 2.7mg/L) and station AC2 (5.2NTU and 4.8mg/L) but high at station AC3 (12.3NTU and 24.9mg/L). In view of the above, it is considered that there were no evidence to suggest the exceedances were related to Project works at RIW2.	



Appendix 8.1

Complaint Log

Environmental Complaints Log

Complaint Log No.	Date of Complaint	Received From and Received By	Location of Complainant	Nature of Complaint	Outcome	Status
20190902					The investigation report from contractor has revealed that the gaps between sand bags at site boundary would be the potential source of muddy water leakage.	Closed
					Remedial action taken according to the investigation report conducted by Contractor:	
	2 September 2019				The sand bags were replaced by cement sand mortar which filled the gaps between water-filled barriers along the site boundary to block the leakage point.	
					Additional sedimentation tank has been added to increase buffer for further treatment by the wastewater treatment facility.	
		DSD	A portion of Clear Water Bay Road, near the junction	The complainant reported that muddy water was improperly overflown from the construction site under Contract NE/2017/03 at Clear Water Bay Road and eventually to the downstream public storm water drainage system on 02 September 2019	Concrete ramp was provided at the site entrance to mitigate against potential surface runoff related impact.	
		119	of Fei Ngo Shan		Specific training for the subcontractor and front- line staff has been provided to enhance their knowledge on the requirements of discharge license.	
					ET recorded WQM exceedance on SS on 06 Sept 2019 and 09 Sept 2019, effectiveness of remedial measures under rainy days requires close monitoring. Regular joint site inspections on 06 &19 September 2019 had observed that wastewater treatment facilities required further improvement particularly in rainy days.	
					ET and IEC recommended contractor to provide proper protection to the nearby gullies like membrane or sandbags.	
					ET reminded Contractor/RSS to inform ET and IEC upon the receipt of environmental complaint to allow timely investigation.	

Service Contract No: EDO/01/2017 Environmental Team for Development of Anderson Road Quarry Site – Road Improvement Works

Complaint Log No.	Date of Complaint	Received From and Received By	Location of Complainant	Nature of Complaint	Outcome	Status
20200315	15 March 2020	Resident of Hong Wah Court	Slope at Lin Tak Road, Opposite to Hong Wah Court	The complainant, resident of Hong Wah Court, reported to CEDD by email dated on 15 March 2020 that the resident at Hong Wah Court was affected by the noise nuisance from the construction site under Contract NE/2017/03 at Lin Tak Road since the construction activities started for approximately one year especially for the period under the attack of coronavirus-19 recently.	Remedial action taken according to the observations by ET: 1. Noise barriers have been setup along the haul road and working area as much as possible. 2. The head of the drillers and breakers has been wrapped with noise absorption materials during operation. 3. The contractor has made different combination of group of plants to avoid multiple noisy works operating at the same time. 4. Moveable noise barrier was observed in place for breaking works.	Closed
20200403	3 April 2020	Resident of Hong Wah Court	Slope at Lin Tak Road, Opposite to Hong Wah Court	The complainant, a resident of Hong Wah Court, reported to AECOM through the hotline dated on 3 April 2020 that the resident at Hong Wah Court was affected by the noise nuisance from the construction site under Contract NE/2017/03 at Lin Tak Road. She claimed that the slope cutting works have been carried out from 8:00 to 18:00, which was very annoying and made her anxious especially under the situation that the government called citizen to stay at home avoiding the infection of coronavirus-19. The complaint regarding the construction noise at Lin Tak Road referred by AECOM was received by ET on 7 April 2020. According to the information provided by the contractor, and also reported in EM&A monthly report, that slope works using drill and split method were conducted under contract NE/2017/03 at RIW3 of Lin Tak Road starting from August 2019. Based on the observation of recent monitorings, slope cutting with breaker and driller were the major sources of the construction noise.	Remedial action taken according to the observations by ET: 1. Noise barriers have been setup along the haul road and working area, and only partially covered the works area and plants due to limited site conditions. 2. The head of the drillers and breakers had been wrapped with noise absorption materials during operation.	Closed



Service Contract No: EDO/01/2017 Environmental Team for Development of Anderson Road Quarry Site – Road Improvement Works

Complaint Log No.	Date of Complaint	Received From and Received By	Location of Complainant	Nature of Complaint	Outcome	Status
20200420	20 April 2020	Resident of Hong Wah Court	Slope at Lin Tak Road, Opposite to Hong Wah Court	The complainant, a resident of Hong Wah Court, reported to AECOM through the hotline dated on 20 April 2020 that the noise level generated from the construction site at the slope of Lin Tak Road reached 80-90 dB consecutively from 8:00 to 18:30 and affecting their health. Moreover, the district councilor has reflected the complaint from resident of Hong Wah Court and query about the implementation of the noise barrier.	Remedial action taken according to the observations by ET: 1. Sequencing of works to avoid the operation of breaker and driller at the same time 2. No remedial action was taken by contractor on improving the setting up of noise barriers for the covering of working area and the plant. 3. No remedial action was taken by contractor on deploying movable noise barrier at drilling works or wrapping noise reductive materials at the head of the driller.	Closed
0200518	18 May 2020	Public	New Clear Water Bay Road from the construction site at the slope under Shun Lee Disciplined Services Quarters	The complainant reported through the 1823 electronic form dated on 18 May 2020 that silty water was discharged to public road, New Clear Water Bay Road, from the construction site at the slope under Shun Lee Disciplined Services Quarters. The complaint concerned on the silty runoff at New Clear Water Bay Road was referred by AECOM to ET on 21 May 2020. According to the information provided by the contractor, silty runoff to public road was due to the damaged pipe at the top of the slope Shun Lee Disciplined Services Quarters, water leaked from the pipe flew along the exposed down slope and became silty.	Remedial action taken according to the observations by ET: 1. Placing sand bags at the perimeter of the site and the site exit as bunds. 2. Repairing the damaged pipe to stop the water leakage.	Closed
20200525	25 May 2020	Public	New Clear Water Bay Road from the construction site at the slope under Shun Lee Disciplined Services Quarters	The complainant reported through the 1823 electronic form dated on 25 May 2020 that silty water was discharged to public road, New Clear Water Bay Road from the construction site at the slope under Shun Lee Disciplined Services Quarters. The complaint concerned on the silty runoff at New Clear Water Bay Road was referred by AECOM to ET on 3 June 2020 respectively. According to the observation and inspection,	Remedial action taken according to the observations by ET: 1. Placing sand bags at the site boundary and the site exit as bunds. 2. Deployed one more set of sedimentation tank and wastewater treatment facilities. 3. Diversion of part of the runoff from the top of the slope to avoid flowing through soil surface.	Closed



Complaint Log No.	Date of Complaint	Received From and Received By	Location of Complainant	Nature of Complaint	Outcome	Status
				the silty runoff should be caused by the large volume of water flow through the soil surface of the construction site after heavy rainfall.		
202007007	7 July 2020	Resident of Hong Wah Court	Slope at Lin Tak Road, Opposite to Hong Wah Court	The complainant, District Councilor, reported to AECOM through the hotline dated on 7 July 2020 that the resident complaint the construction noise generated from the construction site at the slope of Lin Tak Road was annoying and no mitigation measures for the construction noise was implemented. The complaints regarding the construction noise at Lin Tak Road referred by AECOM was received by ET on 7 July 2020 respectively. According to the information provided by the contractor, and also reported in EM&A monthly report, that slope works using drill and split method were conducted under contract NE/2017/03 at RIW3 of Lin Tak Road starting from August 2019. Based on the observation of recent monitoring, slope cutting with breaker and driller were the major sources of the construction noise.	Remedial action taken according to the observations by ET: 1. Setting up of noise barriers for the covering of working area and the plant was observed since 15 June 2020. 2. Quieter breaker, claimed by the contractor, was observed installed. 3. The plant and working area were covered by noise barrier most of the time during the monitoring and inspections.	Closed
20200718	18 July 2020	Public	Slope at Lin Tak Road, Opposite to Hong Wah Court	The complainant, District Councilor, reported to AECOM through the hotline dated on 18 July 2020 that no water spraying was carried out by contractor during dusty construction works at the slope of Lin Tak Road and fugitive dust was observed and cause dust impact to the complainant's property. The complaints regarding the construction noise at Lin Tak Road referred by AECOM was received by ET on 20 July 2020 respectively. According to the information provided by the contractor, and also reported in EM&A monthly report, that slope works using drill and split method were conducted under contract NE/2017/03 at RIW3 of Lin Tak Road	Remedial action taken according to the observations by ET: 1. Facilities for water spraying was observed being setup at the slope of Lin Tak Road.	Closed

Complaint Log No.	Date of Complaint	Received From and Received By	Location of Complainant	Nature of Complaint	Outcome	Status
				starting from August 2019. Based on the observation of recent monitoring, slope cutting with breaker and driller were the major sources of dust emissions.		
20200718	18 July 2020	Public	Slope at Lin Tak Road, Opposite to Hong Wah Court	The complainant, District Councilor, reported to AECOM through the hotline dated on 18 July 2020 that the resident of block C complained the construction noise generated from the construction site at the slope of Lin Tak Road was causing noise nuisance. The complaint regarding the construction noise at Lin Tak Road referred by AECOM was received by ET on 20 July 2020. According to the information provided by the contractor, and also reported in EM&A monthly report, that slope works using drill and split method were conducted under contract NE/2017/03 at RIW3 of Lin Tak Road starting from August 2019. Based on the observation of recent monitoring, slope cutting with breaker and driller were the major sources of the construction noise.	Remedial action taken according to the observations by ET: 1. Setting up of noise barriers for the covering of working area and the plant was observed since 15 June 2020. 2. Quieter breaker, claimed by the contractor, was observed installed. 3. The plant and working area were covered by noise barrier in most of the time during noise monitoring and site inspections. 4. Sequencing of works was observed that the driller and breaker were operated alternatively to avoid concurrent noisy works.	Closed
20200724	24 July 2020	Public	New Clear Water Bay Road near Sienna Garden	The complainant, resident of Sienna Garden, reported to AECOM through the hotline dated on 24 July 2020 that the noise generated from the air compressor at the construction site of New Clear Wter Bay Road Road was annoying. The complaints regarding the construction noise at New Clear Water Bay Road referred by AECOM was received by ET on 27 July 2020 respectively. According to the observation on-site and information provided by the contractor, piling work was conducting near Sienna Garden at New Clear Water Bay Road.	Remedial action taken according to the observation during inspection conducted by ET: 1. Setting up of noise barriers for screening up the air compressor was observed since 30 July 2020.	Closed

Complaint Log No.	Date of Complaint	Received From and Received By	Location of Complainant	Nature of Complaint	Outcome	Status
20200729	29 July 2020	Public	Slope at Lin Tak Road, Opposite to Hong Wah Court	The complainant, Resident of Hong Wah Court, reported to AECOM through the hotline dated on 29 July 2020 that the construction noise generated from the construction site at the slope of Lin Tak Road was causing noise nuisance to upper level of the building and the phone call of the complainant was influenced. The complaint regarding the construction noise at Lin Tak Road referred by AECOM was received by ET on 30 July 2020. According to the information provided by the contractor, and also reported in EM&A monthly report, that slope works using drill and split method were conducted under contract NE/2017/03 at RIW3 of Lin Tak Road starting from August 2019. Based on the observation of recent monitoring, slope cutting with breaker and driller were the major sources of the construction noise.	Remedial action taken according to the observations by ET: 1. Setting up of noise barriers for the covering of working area and the plant was observed since 15 June 2020. 2. Quieter breaker, claimed by the contractor, was observed installed. 3. The plant and working area were covered by noise barrier in most of the time during noise monitoring and site inspections. 4. Sequencing of works was observed that the driller and breaker were operated alternatively to avoid concurrent noisy works.	Closed
20200825	25 August 2020	Public	New Clear Water Bay Road near Choi Wan Estate	The complainant reported to 1823 online dated on 25 August 2020 that the construction noise generated from the construction site at New Clear Water Bay Road adjacent to Choi Wan Estate was causing noise nuisance to complainant's apartment. Construction activities starting from 8:30 to dusk and even on Sunday. The construction activities have been conducted for a year especially for drilling works. The complainant has measured the construction noise with mobile app and obtained 64dB in average for one driller. The complainant said the condition was worse when two to three drillers operated at the same time. The complainant asked the completion date of the construction works and whether the construction noise would affect the health of people as the complainant was	Remedial action taken according to the observations by ET: No further mitigation measure for construction noise was implemented at the moment as no drilling works were observed recently.	Pending

Complaint Log No.	Date of Complaint	Received From and Received By	Location of Complainant	Nature of Complaint	Outcome	Status
				seriously influenced by the noise and causing insomnia. The complaint regarding the construction noise at New Clear Water Bay Road referred by CEDD and AECOM was received by ET on 30 August 2020. According to the information provided by the contractor, and also reported in EM&A monthly report, that ELS to RW pile cap and construct RW footing were the major construction works conducted under contract NE/2017/03 at the photo record provided by the complaint at RIW1 near New Clear Water Bay Road adjacent to Choi Wan Estate starting from June 2020 to August 2020. Based on the observation of recent monitoring, excavation, grouting, welding and loading and unloading of materials were the major sources of the construction noise. Predrilling works have been conducted at the section near New Clear Water Bay Road adjacent to the Shun Lee Disciplined Services Quarters which is distance from the area that the complainant mentioned.		
20200831	31 August 2020	Public	Slope at Lin Tak Road, Opposite to Hong Wah Court	The complainant, Resident of Hong Wah Court, reported to AECOM through the hotline dated on 31 August 2020 that the construction noise generated from the construction site at the slope of Lin Tak Road was causing noise nuisance and also causing air quality impact. The complaint regarding the construction noise at Lin Tak Road referred by AECOM was received by ET on 2 September 2020. According to the information provided by the contractor, and also reported in EM&A monthly report, that slope works using drill	Remedial action taken according to the observations by ET: 1. Setting up of noise barriers for the covering of working area and the plant was observed since 15 June 2020. 2. Quieter breaker, claimed by the contractor, was observed installed. 3. The plant and working area were covered by noise barrier in most of the time during noise monitoring and site inspections. 4. Sequencing of works was observed that the driller and breaker were operated alternatively	Pending

Complaint Log No.	Date of Complaint	Received From and Received By	Location of Complainant	Nature of Complaint	Outcome	Status
				and split method were conducted under contract NE/2017/03 at RIW3 of Lin Tak Road starting from August 2019. Based on the observation of recent monitoring, slope cutting with breaker and driller were the major sources of the construction noise. Besides, breaking, drilling and loading and unloading of dusty materials were the major sources spreading dust.	to avoid concurrent noisy works. 5. Water spraying for breaking works was observed.	
20200925_1	25 Sep 2020	Public	Slope at Lin Tak Road, opposite to Hong Wah Court	The complainant, district councillor, reported to AECOM through the hotline dated on 25 and 26 September 2020 that the residents from Block B and C have complaint the construction noise generated from the construction site at the slope of Lin Tak Road was causing noise nuisance and queried about the standard level of construction level and the limit level set for the project. The measurement from the resident reached 107dB. The complaint regarding the construction noise at Lin Tak Road referred by AECOM was received by ET on 28 September 2020. According to the information provided by the contractor, and also reported in EM&A monthly report, that slope works using drill and split method were conducted under contract NE/2017/03 at RIW3 of Lin Tak Road starting from August 2019. Based on the observation of recent monitoring, breaking works and drilling works were the major sources of the construction noise.	Remedial action taken according to the observations by ET: 1. The condition of noise barriers was improved on 30 September 2020 and extended the coverage on 8 October 2020. 2. Quieter breaker, claimed by the contractor, was observed installed. 3. The plant and working area were covered by noise barrier in most of the time during noise monitoring and site inspections.	Pending
20200925_2	25 Sep 2020	EPD	Slope at Lin Tak Road, opposite to Hong Wah Court	The complainant reported to EPD dated on 25 September 2020 that the contractor did not comply with the commitment of using silent equipment and the noise barriers were not placed properly. The complainant complaint about the equipment generated noise reaching 60dB to 80dB, which has exceeded the limit stated in EIAO. The complainant was	Remedial action taken according to the observations by ET: 1. The condition of noise barriers was improved on 30 September 2020 and extended the coverage on 8 October 2020. 2. Quieter breaker, claimed by the contractor, was observed installed.	Pending



Complaint Log No.	Date of Complaint	Received From and Received By	Location of Complainant	Nature of Complaint	Outcome	Status
				also unsatisfied with the improper use of noise barriers, for example, the plant was not covered by noise barrier and the noise barriers were not relocated according to the change in working area.	The plant and working area were covered by noise barrier in most of the time during noise monitoring and site inspections.	
				The complaint regarding the construction noise at Lin Tak Road referred by EPD was received by ET on 28 September 2020.		
				According to the information provided by the contractor, and also reported in EM&A monthly report, that slope works using drill and split method were conducted under contract NE/2017/03 at RIW3 of Lin Tak Road starting from August 2019. Based on the observation of recent monitoring, breaking works and drilling works were the major sources of the construction noise.		
20200926	26 Sep 2020	EPD	Slope at Lin Tak Road, opposite to Hong Wah Court	The complainant reported to EPD dated on 26 September 2020 that the contractor did not comply with the commitment of paying extra effort in noise blocking and delay the starting time to 10:00 and end at 17:00. The construction noise generated reaching 80dB consecutively from 10:00 to 18:30. The complaint regarding the construction noise at Lin Tak Road referred by EPD was received by ET on 28 September 2020. According to the information provided by the contractor, and also reported in EM&A monthly report, that slope works using drill and split method were conducted under contract NE/2017/03 at RIW3 of Lin Tak Road starting from August 2019. Based on the observation of recent monitoring, breaking works and drilling works were the major sources of the construction noise.	Remedial action taken according to the observations by ET: 1. The condition of noise barriers was improved on 30 September 2020 and extended the coverage on 8 October 2020. 2. Quieter breaker, claimed by the contractor, was observed installed. 3. The plant and working area were covered by noise barrier in most of the time during noise monitoring and site inspections.	Pending
20200927_1	27 Sep 2020	EPD	Slope at Lin Tak Road, opposite to Hong Wah Court	The complainant reported to EPD dated on 27 September 2020 that the contractor did not comply with the commitment of paying extra	Remedial action taken according to the observations by ET: 1. The condition of noise barriers was improved	Pending

Complaint Log No.	Date of Complaint	Received From and Received By	Location of Complainant	Nature of Complaint	Outcome	Status
				effort in noise blocking and delay the starting time to 10:00 and end at 17:00. The complaint regarding the construction noise at Lin Tak Road referred by EPD was received by ET on 28 September 2020. According to the information provided by the contractor, and also reported in EM&A monthly report, that slope works using drill and split method were conducted under contract NE/2017/03 at RIW3 of Lin Tak Road starting from August 2019. Based on the observation of recent monitoring, breaking works and drilling works were the major sources of the construction noise.	on 30 September 2020 and extended the coverage on 8 October 2020. 2. Quieter breaker, claimed by the contractor, was observed installed. 3. The plant and working area were covered by noise barrier in most of the time during noise monitoring and site inspections.	
20200927_2	27 Sep 2020	EPD	Slope at Lin Tak Road, opposite to Hong Wah Court	The complainant reported to EPD dated on 26 September 2020 that the contractor did not comply with the commitment of paying extra effort in noise blocking and delay the starting time to 10:00 and end at 17:00. The construction noise generated reaching 80dB consecutively from 10:00 to 18:30. The complaint regarding the construction noise at Lin Tak Road referred by EPD was received by ET on 28 September 2020. According to the information provided by the contractor, and also reported in EM&A monthly report, that slope works using drill and split method were conducted under contract NE/2017/03 at RIW3 of Lin Tak Road starting from August 2019. Based on the observation of recent monitoring, breaking works and drilling works were the major sources of the construction noise.	Remedial action taken according to the observations by ET: 1. The condition of noise barriers was improved on 30 September 2020 and extended the coverage on 8 October 2020. 2. Quieter breaker, claimed by the contractor, was observed installed. 3. The plant and working area were covered by noise barrier in most of the time during noise monitoring and site inspections.	Pending
20200928	28 Sep 2020	EPD	Slope at Lin Tak Road, opposite to Hong Wah Court	The complainant reported to EPD dated on 28 September 2020 that the construction noise level was within 50dB to 60dB and was acceptable from May 2020 to 21 September 2020. Starting from 21 September 2020, slope works have moved towards the estate to	Remedial action taken according to the observations by ET: 1. The condition of noise barriers was improved on 30 September 2020 and extended the coverage on 8 October 2020. 2. Quieter breaker, claimed by the contractor,	Pending

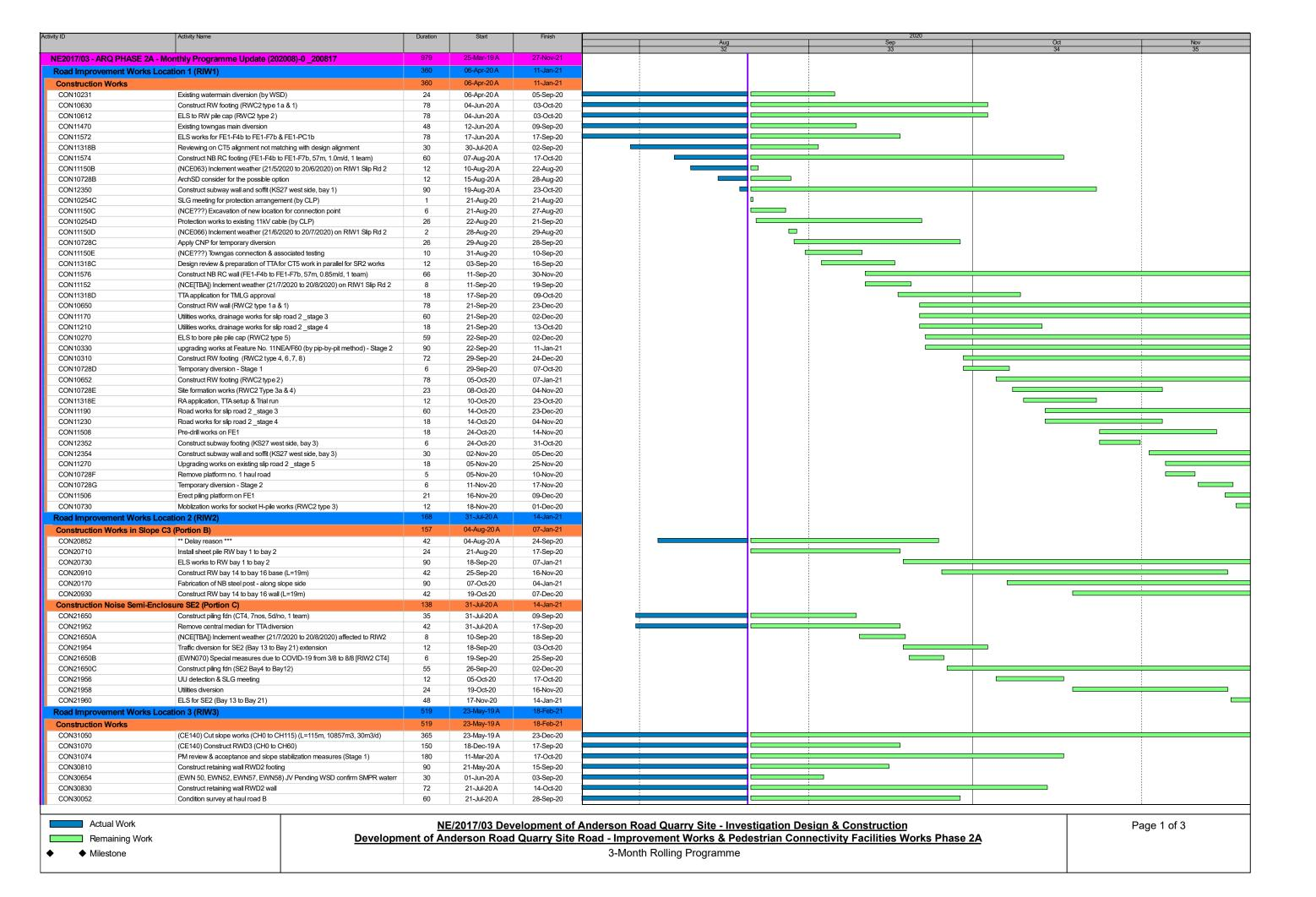


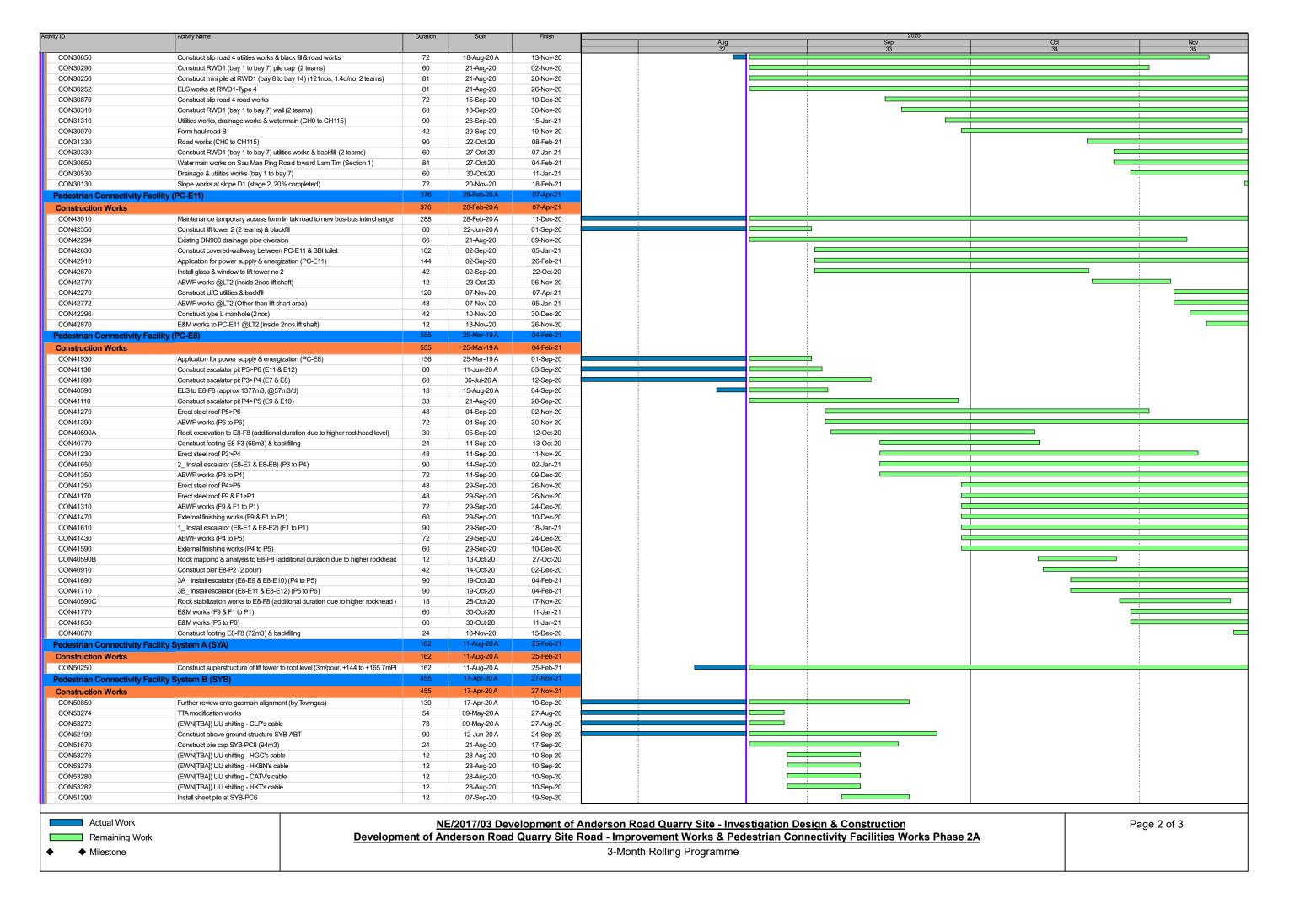
Complaint Log No.	Date of Complaint	Received From and Received By	Location of Complainant	Nature of Complaint	Outcome	Status
				under 50m in distance. Moreover, the noise barriers were not erected properly by the workers and the construction noise level reached 80dB to 100dB. The restriction due to level difference of the construction site was understood by the considerate area was at relatively flat ground and should have enough space for setting up noise barrier. The contractor should follow the EIAO to minimize the construction noise and comply with the commitment of using quieter method or exploring other methods, hence, the residents do not have to suffer the high construction noise environment, The contractor may consider using quieter breaker and better materials for reducing the construction noise. The complaint regarding the construction noise at Lin Tak Road referred by EPD was	was observed installed. 3. The plant and working area were covered by noise barrier in most of the time during noise monitoring and site inspections.	
				received by ET on 28 September 2020. According to the information provided by the contractor, and also reported in EM&A monthly report, that slope works using drill and split method were conducted under contract NE/2017/03 at RIW3 of Lin Tak Road starting from August 2019. Based on the observation of recent monitoring, breaking works and drilling works were the major sources of the construction noise.		



Appendix 9.1

Construction Programme of Individual Contracts





ty ID	Activity Name	Duration	Start	Finish	2020					
					Aug		Sep 33	Oct 34		
ON51750	Construct pile cap SYB-PC7 (94m3)	24	08-Sep-20	07-Oct-20	JZ		55	54		
N53284	Site clearance for mobilization	12	11-Sep-20	24-Sep-20						
CON51910	Construct pier SYB-P8 (2 pour)	42	18-Sep-20	09-Nov-20						
ON51310	Excavate & install support at SYB-PC6	30	21-Sep-20	28-Oct-20						
CON50859A	(NCE063) Inclement weather (21/5/2020 to 20/6/2020) on Sys B	12	21-Sep-20	06-Oct-20						
ON53286	UU detection & excavate trail pit	6	25-Sep-20	03-Oct-20						
CON50859B	(NCE066) Inclement weather (21/6/2020 to 20/7/2020) on Sys B	2	07-Oct-20	08-Oct-20						
CON51970	Construct pier SYB-P7 (2 pour)	42	08-Oct-20	26-Nov-20						
CON50859C	(NCE[TBA]) Inclement weather (21/7/2020 to 20/8/2020) on Sys B	8	09-Oct-20	17-Oct-20						
CON50859D	(EWN070) Special measures due to COVID-19 from 3/8 to 8/8 [SyB-PC2]	6	19-Oct-20	24-Oct-20						
CON50855	Gasmain diversion (Sys B) - Apply 2nd stage TTA & civil works for gasmain dive	12	27-Oct-20	09-Nov-20						
CON51050	Moblisation piling rig plant to SYS-PC6	6	29-Oct-20	04-Nov-20						
CON51370	Install sheet pile at SYB-PC4	12	29-Oct-20	11-Nov-20						
CON51070	Pre-drill & construct piling fdn at SYB-PC6	50	05-Nov-20	05-Jan-21						
CON51810	Construct underground drainage pipe	312	10-Nov-20	27-Nov-21						
CON50856	Gasmain diversion (Sys B) - gasmain diversion works (by Towngas)	36	10-Nov-20	21-Dec-20						
CON51390	Excavate & install support at SYB-PC4	30	12-Nov-20	16-Dec-20						
us-Bus Interchange P	ublic Toilet (BBI Toilet)	365	01-Apr-20 A	01-Apr-21						
orks related to section	n 10A - Establishment Works for Landscape Softworks in Section 10	365	01-Apr-20 A	01-Apr-21						
CON43370	Establishment Works for Landscape Softworks in Section 10 (Portion FI)	365	01-Apr-20 A	01-Apr-21						